
SOUTH NATOMAS COMMUNITY PLAN AREA WORKSHOP sacramento I 2040

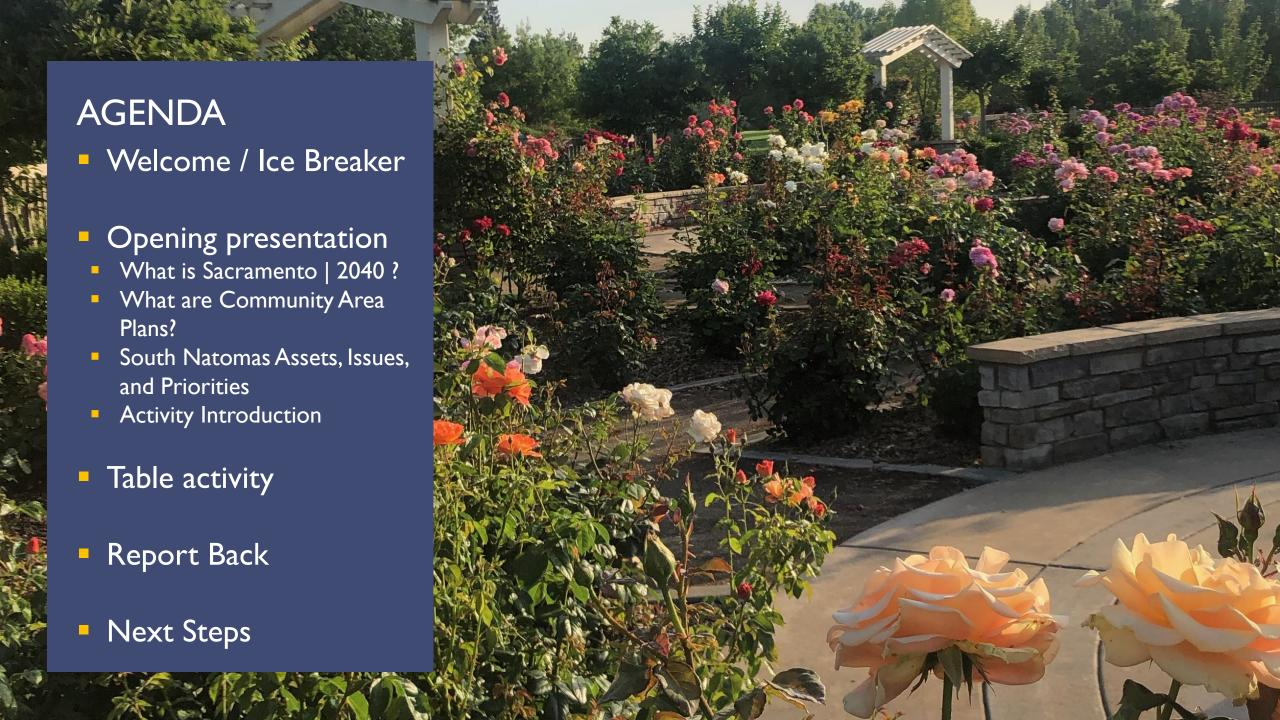


ICE BREAKER

www.menti.com

Enter code: 89 01 07

- I. In one word or phrase, describe your neighborhood today.
- 2. In one word or phrase, describe how you'd like your neighborhood to be in 2040.

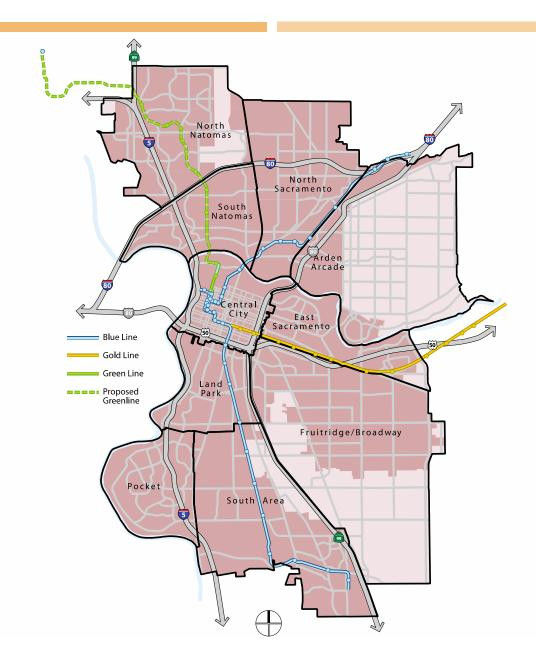


WHAT IS SACRAMENTO | 2040?

sacramento I 2040

WHAT IS SACRAMENTO | 2040?

- Updates for key longrange planning documents:
 - Climate Action Plan
 - General Plan
 - Community Plans



WHAT IS A GENERAL PLAN?

- Blueprint for urban development and preservation
- Provides a 20-year framework for Sacramento's future

Sacramento's General Plan will address:

- Land Use & Urban Design
- Historic & Cultural Resources
- Economic Development
- Housing
- Mobility
- Utilities
- Education, Recreation & Culture
- Public Health & Safety
- Environmental Resources
- Environmental Constraints
- Environmental Justice

WHAT IS A CLIMATE ACTION PLAN?

 Roadmap for reducing a city's GHG emissions and adapting to climate change

Sacramento's Climate Action Plan will include:

- Inventory of current emissions
- Greenhouse gas targets and forecasts
- Greenhouse gas mitigation measures



WHAT ARE COMMUNITY PLANS?

sacramento I 2040

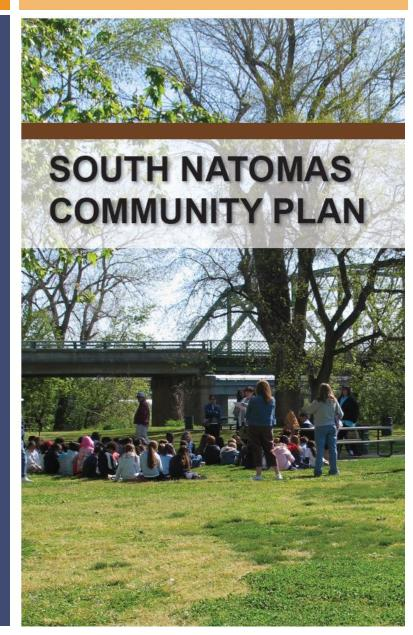
WHAT IS A COMMUNITY PLAN?

 Community Plans include specific policies that are localized and unique to Sacramento's different community areas



WHY ARE WE UPDATING THE PLANS?

- Many of the Community Plans are outdated, and have different levels of detail
- The updated plan will reflect community priorities identified through the engagement process



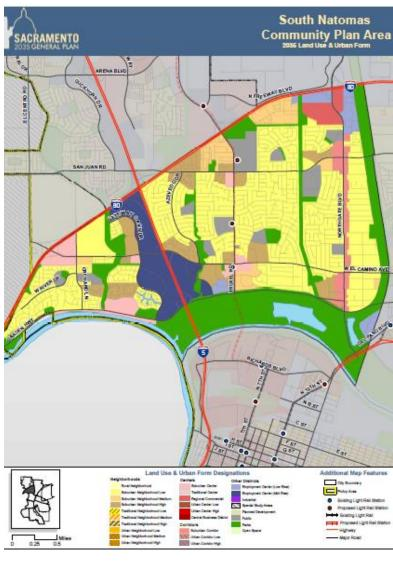


Figure SN-2 2035 General Plan Land Use & Urban Form Designations for the South Natomas Community Plan Area

WHAT IS IN A COMMUNITY PLAN?

Each Community Plan will include:

- Community Vision
- Community Profile
- Community Issues
- Land Use Designations
- Community Policies
- Opportunity Areas

WHAT WILL THE PLAN BE BASED ON?

- Demographic, geographic, and economic data
- Input from the community

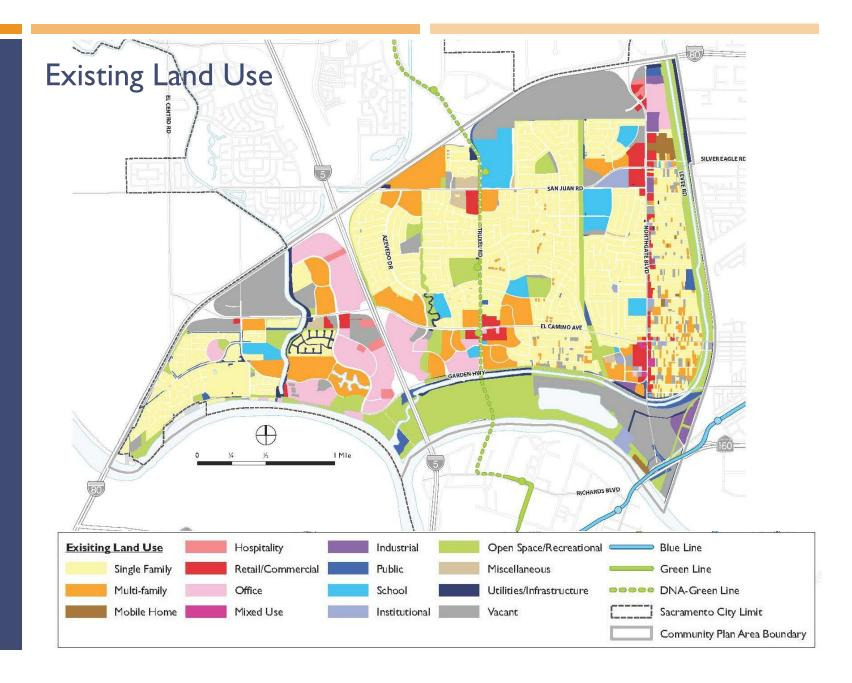






SOUTH NATOMAS HAS:

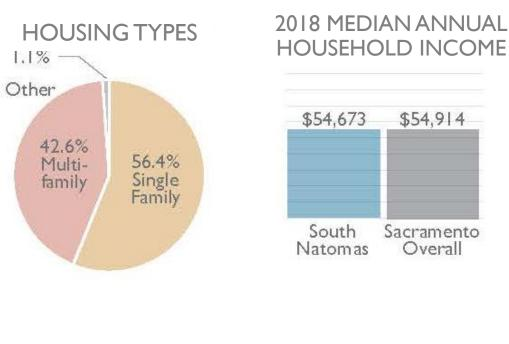
- Housing (yellow and orange)
- Some commercial corridors (red)
- Large office areas (pink)
- Parks throughout (green)
- Vacant land (grey)

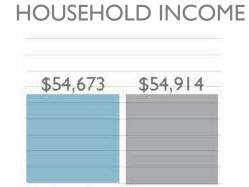


SOUTH **NATOMAS HAS:**

- A mix of single family and multi-family housing
- Median incomes and home prices close to the city-wide medians
- More jobs in professional/business services or government

Economic Data





Sacramento

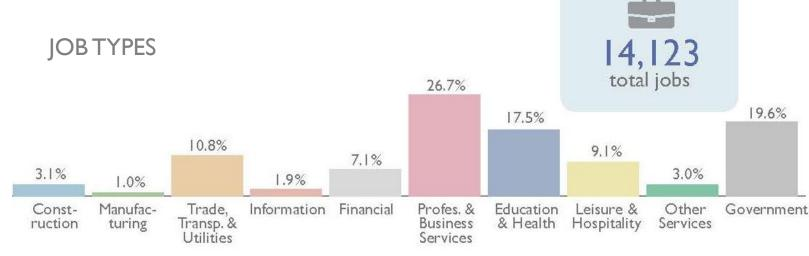
Overall

South

Natomas

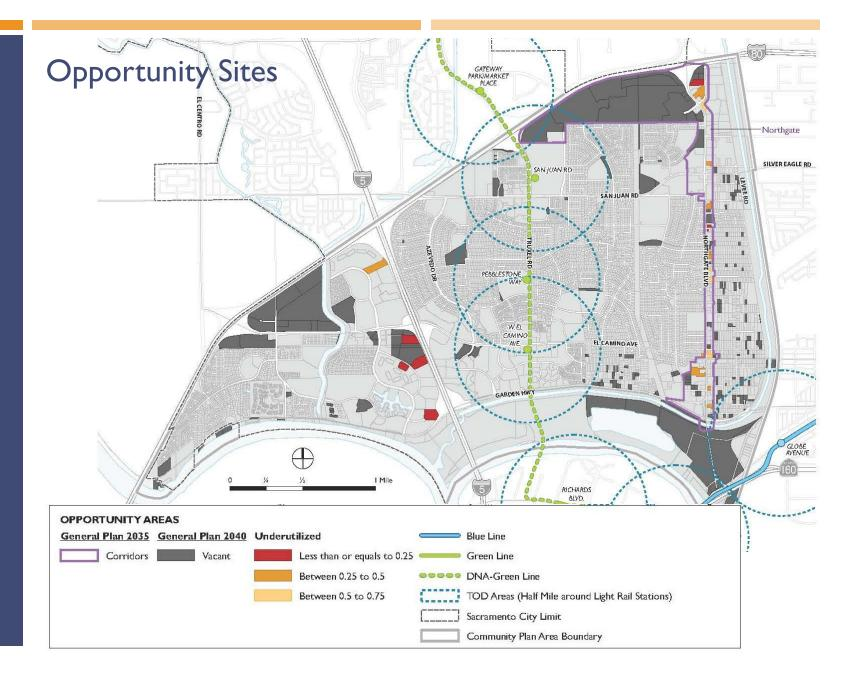


2018 MEDIAN HOME



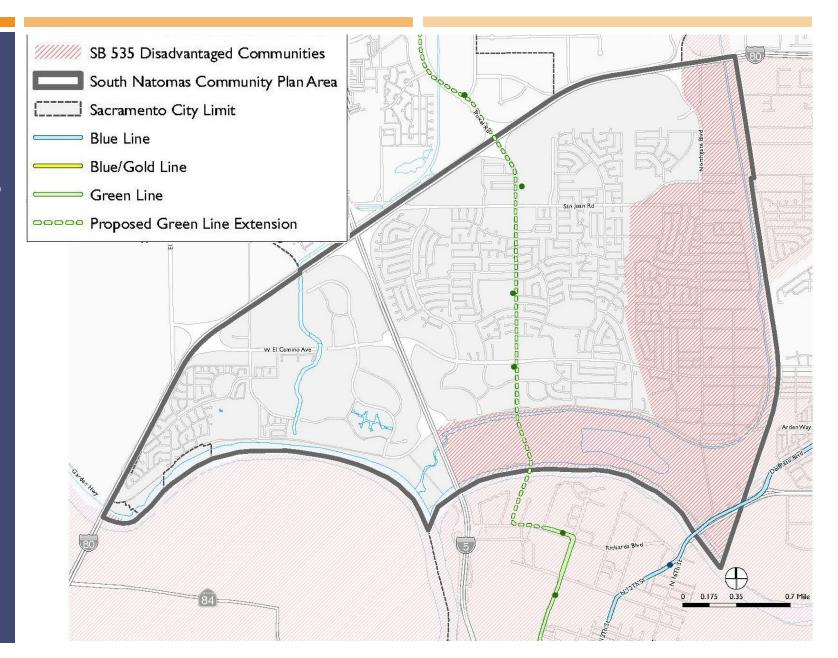
THERE ARE OPPORTUNITY SITES:

- In vacant parcels
- In underutilized lands
- Near transit stops



EXPOSURE TO ENVIRONMENTAL PROBLEMS

- Air quality
- Pollution
- Health risks
- Poverty



AGE-FRIENDLY COMMUNITIES

- Outdoor spaces and buildings
- Transportation
- Housing
- Social participation
- Respect and social inclusion
- Civic participation and employment
- Communication and information
- Community and Health services





WHAT ARE THE ISSUES AND PRIORITIES FOR SOUTH NATOMAS?

WHAT COMMUNITY ASSETS SHOULD WE BUILD ON?

- Gathering spaces?
- Local businesses?
- Community qualities?










WHAT WOULD YOU LIKE TO SEE CHANGE? WHAT'S MISSING?

- Housing?
- Food access?
- Green spaces?
- Safety?
- Climate action?
- Inclusiveness?
- Economic opportunities?










ARETHERE BARRIERS TO GETTING AROUND?

- Transit access?
- Walking and biking infrastructure?
- Safety for all ages and abilities?







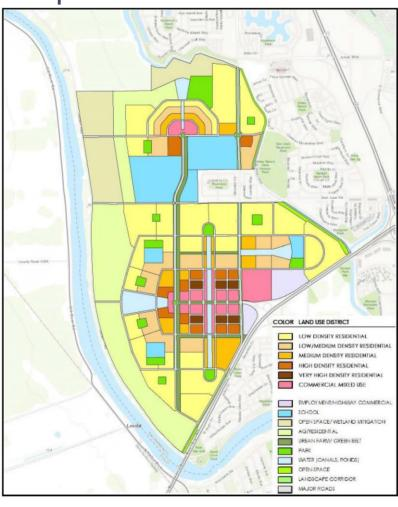


OPPORTUNITIES
SHOULD BE
CONSIDERED IN
DEVELOPMENT OF
THE UPPER
WESTSIDE AREA?

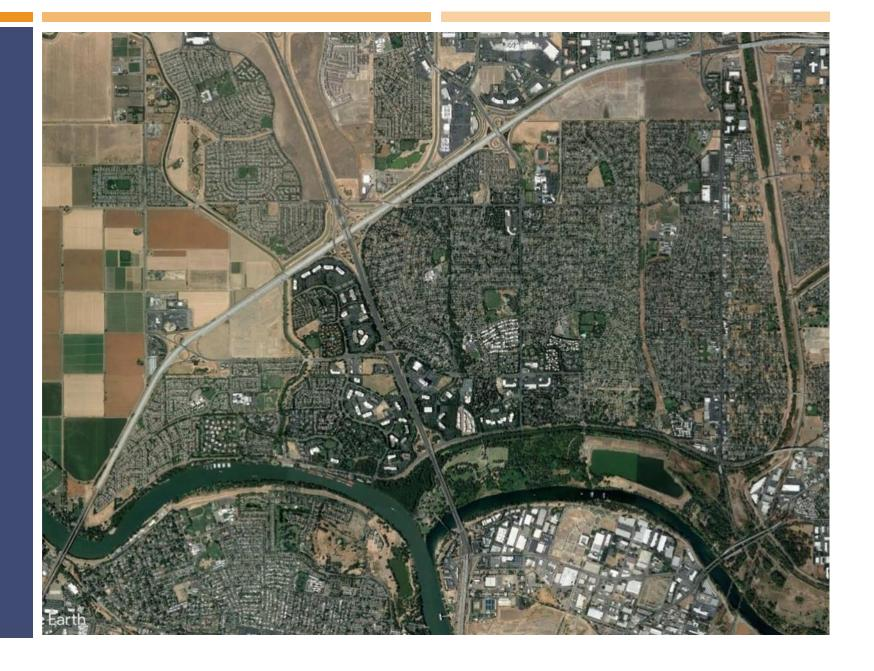
Aerial



Proposed Land Use



WHAT'S YOUR
VISION FOR THE
FUTURE OF SOUTH
NATOMAS?



TONIGHT'S ACTIVITY

sacramento I 2040

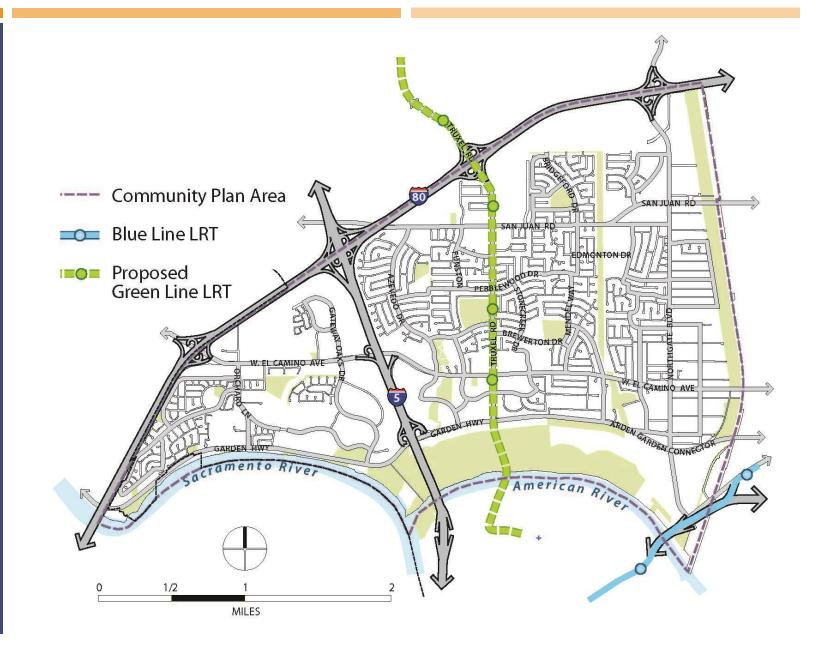
WE WANT TO HEAR FROM YOU:

What are the issues and opportunities for South Natomas?

- I. Which places in your neighborhood make the biggest contribution to the community?
- 2. Which areas would you like to see change over the next 10-20 years?
- 3. What barriers or obstacles are there to getting around in your neighborhood?
- 4. What issues and opportunities should be considered as the County plans for the development of the nearby Upper Westside Specific Plan?
- 5. What headline should describe the South Natomas Community Plan Area on the cover of Sacramento Magazine in the year 2040? What images would accompany the article?

REPORT BACK:

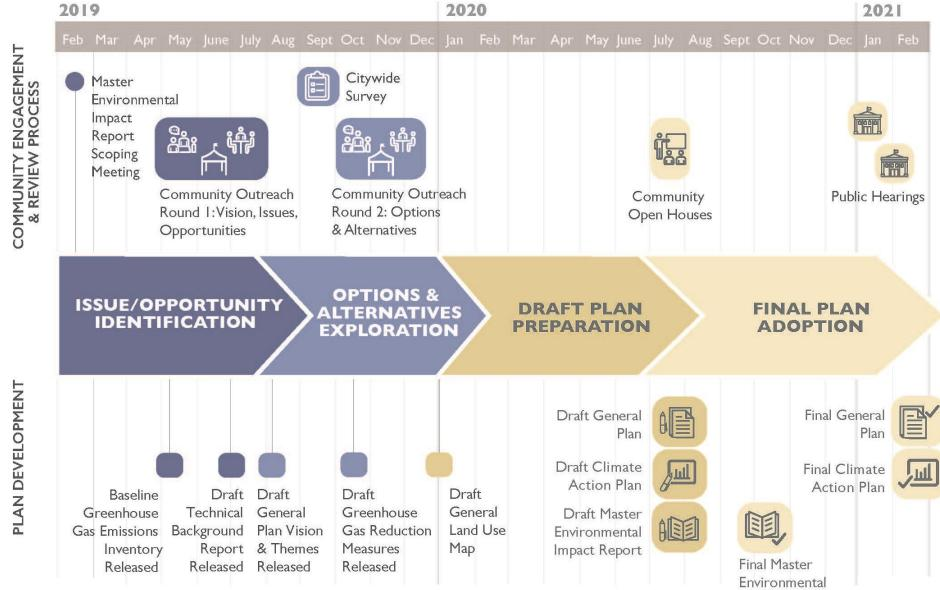
What were the key points of discussion at your table?



WHAT ARE THE NEXT STEPS?

sacramento I 2040

PROJECT SCHEDULE



Impact Report

STAY ENGAGED

- Subscribe to our mailing list tonight or online at: sac2040gpu.org
- Contact:

Matt Hertel, Senior Planner, City of Sacramento (916) 808-7158 mhertel@cityofsacramento.org

