

City of Sacramento



SACRAMENTO REGISTER OF HISTORIC & CULTURAL RESOURCES

Landmarks, Historic Districts and Contributing Resources designated by the City Council

Special Planning District Historic Resources

adopted by the City Council for Protection

NATIONAL REGISTER OF HISTORIC PLACES

City of Sacramento Listings

CALIFORNIA REGISTER OF HISTORICAL RESOURCES

City of Sacramento Listings

State of California HISTORIC PROPERTIES DIRECTORY

City of Sacramento Listings

Updated February 2007

City of Sacramento HISTORIC RESOURCES

- SACRAMENTO REGISTER OF HISTORIC & CULTURAL RESOURCES - City of Sacramento Listing of Landmarks, Historic Districts and Contributing Resources adopted by ordinance by the City Council
- Special Planning Districts, Survey Areas and Individual Resources adopted by the City Council for Protection
- NATIONAL REGISTER OF HISTORIC PLACES-CALIFORNIA REGISTER OF HISTORICAL RESOURCES -Listings within City of Sacramento
- NATIONAL HISTORIC LANDMARKS- STATE HISTORICAL LANDMARKS-Listings within City of Sacramento
- CALIFORNIA REGISTER OF HISTORIC RESOURCES, City of Sacramento Listings

Updated February 2007 by Luann Manning, Graduate Student Intern

For further information, contact:

William R. Crouch
Urban Design Manager/ Preservation Director
City of Sacramento
Development Services Department
Preservation Office
915 "I" Street, Third Floor, New City Hall
Sacramento, CA 95814
916.808.8013 office
WRCrouch@cityofsacramento.org

TABLE OF CONTENTS

Page	Number
9-	

1.	INTRODUCTION and Information on How to Find a Property's Listing 1		
2.	City of SACRAMENTO REGISTER of Historic & Cultural Resources		
	2.1 2.1.1 2.1.2 2.1.3 2.1.4	Adopted Landmarks "Lettered" Streets. "Numbered" Streets. "Named" Streets. Bridges, Memorials, Statues, Monuments, Parks and Sites.	5 36 58
	2.2.1 2.2.2 2.2.3 2.2.4 2.2.5 2.2.6 2.2.7 2.2.8 2.2.9 2.2.10 2.2.11 2.2.12 2.2.13 2.2.14 2.2.15	Adopted Historic Districts City Historic Districts & Survey Areas Map. 1200-1300 "Q" Street Historic District. 12 th Street Commercial Historic District. 20 th and "N" Streets Historic District. Alkali Flat Central Historic District. Alkali Flat North Historic District. Alkali Flat South Historic District. Alkali Flat West Historic District. Boulevard Park Historic District. Bungalow Row Historic District. "C" Street Commercial Historic District. "C" Street Industrial Historic District. Capitol Avenue Historic District. Capitol Historic District. Capitol Mansions Historic District. Cathedral Square Historic District [Cesar Chavez] Plaza Park/CBD Historic District-(See "Plaza")	63 64 65 67 69 71 75 77 80 83 85 88 90 92 94 96 103
	2.2.16 2.2.17 2.2.18 2.2.19 2.2.20 2.2.21 2.2.22 2.2.23 2.2.24 2.2.25 2.2.26 2.2.27	Park/CBD Historic District," below) Fremont Park Historic District. Marshall Park Historic District. Memorial Auditorium Historic District. Merchant Street Historic District. Plaza Park/CBD Historic District. Poverty Ridge Historic District. "R" Street Historic District. Sacramento City College Historic District. South Side Historic District. Washington Historic District. Washington School Historic District. Winn Park Historic District.	105 107 109 111 113 115 117 119 121 123 125

Page Number

	2.3	Special Planning Districts, Survey Areas, and Individual Resources-Special Protection	140
	2.3.1	Railyards Special Planning District	141
	2.3.2	Richards Boulevard Special Planning District Survey	143
	2.4	Sacramento Register Nominations Pending	148
3.		REGISTER of Historic Places-California Register of Historical lational Historic Landmarks- State Historical Landmarks	150
4.	CALIFORNIA	A REGISTER of Historic Resources for Sacramento	150
5.	State of Calif	Fornia, North Central Information Center-HISTORIC PROPERTIES DIRECTORY for Sacramento-as of September 2006	161
	5.1	Directions for reading-Historic Properties Directory	213

INTRODUCTION

The City of Sacramento's historic preservation program began in 1975 with the enactment of the city's first historic preservation ordinance. The current preservation ordinance No. 2006-063 was enacted in October 2006. The ordinance amends Chapter 17.134 of Title 17 of the Sacramento City Code.

The City Code provides for the compilation of the ordinances adopting designations and deletions of Landmarks, Contributing Resources and Historic Districts into the **Sacramento Register** of Historic & Cultural Resources.

This document includes the **Sacramento Register** listings, as of February 2007, of the City of Sacramento's designated Landmarks, Historic Districts, and Contributing Resources. It also includes any pending nominations of Landmark and Historic District/Contributing Resources properties at the time of the update.

This document also includes listings of other properties within certain **Special Planning Districts** that the City Council, by ordinance, has afforded historic preservation protections.

The document also includes current listings in the **National Register of Historic Places**, the **California Register of Historical Resources**, and the State of California's **Historic Properties Directory** for Sacramento.

For purposes of the **California Historical Building Code (CHBC)**, all properties listed in the Sacramento, California and National Registers should be considered "qualified historic buildings." However, this document does not list all properties that may be eligible to be considered "qualified historic buildings" pursuant to CHBC.

For purposes of the **California Environmental Quality Act (CEQA)**, all properties listed in the Sacramento, California and National Registers, and those determined eligible should be considered "historic resources." However, this document does not list all properties that may be eligible to be considered "historic resources" pursuant to CEQA.

INFORMATION ON HOW TO FIND A PROPERTY'S LISTING-

This document is organized by type of designations, beginning with city designated Landmarks, listed by address. Then, city-designated Historic Districts are listed alphabetically, with maps showing each district's boundaries.

Also, the addresses of the properties listed in this document may not be the only addresses associated with a particular property. If you do not find the address you are looking for, but find one that is very close, it is possible that the

two addresses are for the same property. Corner properties are also a challenge, since the property address may be on one of the streets and not the other, so check both addresses. Generally, the addresses shown in this document reflect the address associated with the property's parcel number in County records. This document does include the parcel number of the city-designated Landmarks and parcels within some city-designated Historic-Districts.

Also note that in the City of Sacramento, address numbering convention is generally as follows:

odd number addresses are found on the <u>north</u> and <u>east</u> sides of streets; **even number addresses** are found on the <u>south</u> and <u>west</u> sides of streets.

In the Central City grid, numbering begins from the Sacramento River, Front Street, getting higher as one proceeds east along east/west LETTERED streets; and begins from A Street, getting higher as one proceeds south along north/south NUMBERED streets by increments of one thousand for each block.

2. City of **Sacramento Register** of Historic and Cultural Resources

2.1 Adopted Landmarks

OFFICIAL LISTING OF LANDMARKS AND HISTORICAL DISTRICTS WITHIN THE CITY OF SACRAMENTO

(Pursuant to Chapter 17.134 of the Sacramento City Code)

LETTERED STREETS

"C" Street:

1127-1131 C Street APN: 002-0074-007 Ord. No. 82-046 Enacted: Jun 15, 1982 Construction Date: 1913

Historic Name: Phoenix Milling

Company/Globe Mills

1201-1217 C Street APN: 002-0081-002,003 Ord. No. 82-046

Enacted: Jun 15, 1982

Construction Date: 1919-1920

1236 C Street APN: 002-0082-004 Ord. No. 82-046 Enacted: Jun 15, 1982

Construction Date: 1927-1928

Historic Name: White Company-Trucks

1721 C Street APN: 002-0093-001 Ord. No. 82-046 Enacted: Jun 15, 1982 Construction Date: 1925

Historic Name: Calpak Plant No. 11

1802 C Street APN: 002-0095-019 Ord. No. 83115 Enacted: Sep 28, 1983

Construction Date: late 1920's

"D" Street:

1107 D Street APN: 002-0075-020 Ord. No. 82-029 Enacted: Apr 27, 1982 Construction Date: Unknown 1119 & 1123 D Street APN: 002-0075-026 Ord. No. 82-029 Enacted: Apr 27, 1982 Construction Date: 1860

Historic Name: Maria Hastings Building

1120 D Street APN: 002-0115-009 Ord. No. 82-029 Enacted: Apr 27, 1982

Construction Date: c. 1890-1895

1129 D Street APN: 002-0075-017 Ord. No. 82-029 Enacted: Apr 27, 1982 Construction Date: c. 1895

1307 D Street APN: 002-0084-010 Ord. No. 3911 Enacted: Aug 2, 1977 Construction Date: Unknown

DEMOLISHED

1317 D Street APN: 002-0084-008 Ord. No. 3911 Enacted: Aug 2, 1977 Construction Date: c. 1870

1320 D Street APN: 002-0123-006 Ord. No. 3911 Enacted: Aug 2, 1977 Construction Date: 1893

1331 D Street APN: 002-0084-006 Ord. No. 3911 Enacted: Aug 2, 1977

Construction Date: c. 1875-1880

1404-1406 D Street APN: 002-0125-005 Ord. No. 3911 Enacted: Aug 2, 1977

Construction Date: Unknown

OFFICIAL LISTING OF LANDMARKS AND HISTORICAL DISTRICTS

WITHIN THE CITY OF SACRAMENTO

(Pursuant to Chapter 17.134 of the Sacramento City Code)

1413-1415 D Street APN: 002-0086-018 Ord. No. 3911 Enacted: Aug 2, 1977 Construction Date: 1891

1503 D Street APN: 002-0092-019 Ord. No. 3911 Enacted: Aug 2, 1977

Construction Date: c. 1890-1895

1516 D Street APN: 002-0131-007 Ord. No. 3911 Enacted: Aug 2, 1977 Construction Date: 1905

1530 D Street & 400 16th Street

APN: 002-0131-010 Ord. No. 82-046 Enacted: Jun 15, 1982 Construction Date: 1927

Historic Name: Reed and McKee Tires

2019 D Street APN: 003-0075-018 Ord. No. 3911 Enacted: Aug 2, 1977 Construction Date: 1909

2022 D Street APN: 003-0125-008 Ord. No. 3911 Enacted: Aug 2, 1977

Construction Date: 1906-1907

"E" Street:

701 E Street APN: 002-0105-015 Ord. No. 82-029 Enacted: Apr 27, 1982 Construction Date: c. 1875 MOVED FROM 421 10th ST

728-730 E Street APN: 002-0102-007 Ord. No. 82-029 Enacted: Apr 27, 1982 Construction Date: 1913 729-731 E Street APN: 002-0105-010 Ord. No. 82-029 Enacted: Apr 27, 1982 Construction Date: 1911 Historic Name: The Glenwood

804 E Street APN: 002-0104-004 Ord. No. 82-029 Enacted: Apr 27, 1982

Construction Date: c. 1890-1895

808 E Street APN: 002-0104-026 Ord. No. 82-029 Enacted: Apr 27, 1982

Construction Date: c. 1890-1895

912 E Street APN: 002-0112-005 Ord. No. 82-029 Enacted: Apr 27, 1982 Construction Date: c. 1895

914 E Street APN: 002-0112-006 Ord. No. 3911 Engeted: June 15, 198

Enacted: June 15, 1982 Construction Date: 1915 MOVED FROM 2604 H ST

1001 E Street & 427 10th Street

APN: 002-0113-018 Ord. No. 82-046 Enacted: June 15, 1982 Construction Date: 1868

1100 E Street APN: 002-0116-003 Ord. No. 82-029 Enacted: Apr 27, 1982 Construction Date: 1895

Historic Name: Anton Wagner, Grocer

1104-1106 E Street APN: 002-0116-004 Ord. No. 82-029 Enacted: Apr 27, 1982 Construction Date: c. 1910

OFFICIAL LISTING OF LANDMARKS AND HISTORICAL DISTRICTS

WITHIN THE CITY OF SACRAMENTO

(Pursuant to Chapter 17.134 of the Sacramento City Code)

1212 E Street APN: 002-0122-003 Ord. No. 82-029 Enacted: Apr 27, 1982 Construction Date: c. 1896

1214 E Street APN: 002-0122-003 Ord. No. 82-029 Enacted: Apr 27, 1982 Construction Date: 1896

1310-1312 E Street APN: 002-0124-005 Ord. No. 3911 Enacted: Aug 2, 1977 Construction Date: 1893

1315 E Street APN: 002-0123-014 Ord. No. 3911 Enacted: Aug 2, 1977

Construction Date: c. 1892-1895

1317 E Street APN: 002-0123-013 Ord. No. 3911 Enacted: Aug 2, 1977 Construction Date: c. 1890

1416 E Street APN: 002-0126-003 Ord. No. 3911 Enacted: Aug 2, 1977

Construction Date: c. 1885-1890

1425 E Street APN: 002-0125-021 Ord. No. 3911 Enacted: Aug 2, 1977 Construction Date: 1889

1429 E Street APN: 002-0125-020 Ord. No. 3911 Enacted: Aug 2, 1977 Construction Date: c. 1870 1604 E Street APN: 002-0136-005 Ord. No. 3911 Enacted: Aug 2, 1977 Construction Date: c. 1910 DEMOLISHED

1701 E Street APN: 002-0135-006 Ord. No. 3911 Enacted: Aug 2, 1977

Construction Date: c. 1890-1895

1909 E Street APN: 003-0123-011 Ord. No. 3911 Enacted: Aug 2, 1977 Construction Date: c. 1890

1915 E Street APN: 003-0123-010 Ord. No. 3911 Enacted: Aug 2, 1977 Construction Date: c. 1890

1917 E Street APN: 003-0123-010 Ord. No. 82-046 Enacted: June 15, 1982 Construction Date: 1910

2015 E Street APN: 003-0125-019 Ord. No. 3911 Enacted: Aug 2, 1977 Construction Date: 1910

2106 E Street APN: 003-0132-005 Ord. No. 3911 Enacted: Aug 2, 1977

Construction Date: c. 1910-1913

2112 E Street APN: 003-0132-006 Ord. No. 3911 Enacted: Aug 2, 1977 Construction Date: 1908

OFFICIAL LISTING OF LANDMARKS AND HISTORICAL DISTRICTS

WITHIN THE CITY OF SACRAMENTO

(Pursuant to Chapter 17.134 of the Sacramento City Code)

2219 E Street APN: 003-0133-018 Ord. No. 3911 Enacted: Aug 2, 1977 Construction Date: c. 1910

2403 E Street APN: 003-0141-022 Ord. No. 3911 Enacted: Aug 2, 1977 Construction Date: 1914

2625 E Street APN: 003-0145-018 Ord. No. 3911 Enacted: Aug 2, 1977 Construction Date: 1895

3021 E Street APN: 003-0161-026 Ord. No. 3911 Enacted: Aug 2, 1977

Construction Date: c. 1910-1915

"F" Street:

719 F Street APN: 002-0102-013 Ord. No. 82-029 Enacted: Apr 27, 1982 Construction Date: 1860

811 F Street APN: 002-0104-018 Ord. No. 82-029 Enacted: Apr 27, 1982 Construction Date: Unknown

DEMOLISHED

813 F Street APN: 002-0104-017 Ord. No. 82-029 Enacted: Apr 27, 1982 Construction Date: 1897

827 F Street APN: 002-0104-014 Ord. No. 82-029 Enacted: Apr 27, 1982 Construction Date: c. 1898 829 F Street APN: 002-0104-025 Ord. No. 82-029 Enacted: Apr 27, 1982 Construction Date: c. 1898

831 F Street APN: 002-0104-025 Ord. No. 82-029 Enacted: Apr 27, 1982 Construction Date: c. 1898

925-927 F Street APN: 002-0112-016 Ord. No. 3991 Enacted: Aug 2, 1977 Construction Date: Pre-1885 MOVED FROM 2630H ST

1010 F Street APN: 002-055-033 Ord. No. 82-029 Enacted: Apr 27, 1982 Construction Date: c. 1857

1020 F Street APN: 002-0155-034 Ord. No. 82-029 Enacted: Apr 27, 1982 Construction Date: c. 1865

1024 F Street APN: 002-0155-035 Ord. No. 82-029 Enacted: Apr 27, 1982 Construction Date: c. 1869

1029 F Street APN: 002-0116-039 Ord. No. 82-029 Enacted: Apr 27, 1982 Construction Date: c. 1853

1105 F Street APN: 002-0116-053 Ord. No. 82-029 Enacted: Apr 27, 1982 Construction Date: c. 1902

OFFICIAL LISTING OF LANDMARKS AND HISTORICAL DISTRICTS

WITHIN THE CITY OF SACRAMENTO

(Pursuant to Chapter 17.134 of the Sacramento City Code)

1107 F Street APN: 002-0116-050 Ord. No. 82-029 Enacted: Apr 27, 1982 Construction Date: Pre-1865

1115 F Street APN: 002-0116-049 Ord. No. 82-029 Enacted: Apr 27, 1982 Construction Date: c. 1893

1117 F Street APN: 002-0116-013 Ord. No. 82-029 Enacted: Apr 27, 1982 Construction Date: 1894

1126 F Street APN: 002-0157-006 Ord. No. 82-029 Enacted: Apr 27, 1982 Construction Date: c. 1882 DEMOLISHED

1213-1215 F Street APN: 002-0122-021 Ord. No. 82-029 Enacted: Apr 27, 1982 Construction Date: c. 1910

1220 F Street APN: 002-0161-004 Ord. No. 82-029/82-046

Enacted: Apr 27, 1982/Jun 15, 1982 Construction Date: Unknown

1221-1223 F Street APN: 002-0122-019 Ord. No. 82-029 Enacted: Apr 27, 1982 Construction Date: c. 1912

1224 F Street APN: 002-0016-006 Ord. No. 82-029 Enacted: Apr 27, 1982 Construction Date: c. 1885

DEMOLISHED

1308 F Street APN: 002-0163-006 Ord. No. 3911 Enacted: Aug 2, 1977 Construction Date: c. 1890

1310-1312 F Street APN: 002-0163-007 Ord. No. 3911 Enacted: Aug 2, 1977 Construction Date: c. 1885

1311 F Street APN: 002-0124-020 Ord. No. 3911 Enacted: Aug 2, 1977 Construction Date: c. 1875

1314 F Street APN: 002-0163-008 Ord. No. 3911 Enacted: Aug 2, 1977 Construction Date: c. 1890

1322 F Street APN: 002-0163-010 Ord. No. 3911 Enacted: Aug 2, 1977 Construction Date: c. 1890

1323 F Street APN: 002-0124-017 Ord. No. 3911 Enacted: Aug 2, 1977 Construction Date: 1881

1409 F Street APN: 002-0126-016 Ord. No. 3911 Enacted: Aug 2, 1977 Construction Date: c. 1900

1415 F Street APN: 002-0126-015 Ord. No. 3911 Enacted: Aug 2, 1977 Construction Date: c. 1875

OFFICIAL LISTING OF LANDMARKS AND HISTORICAL DISTRICTS

WITHIN THE CITY OF SACRAMENTO

(Pursuant to Chapter 17.134 of the Sacramento City Code)

1418 F Street APN: 002-0165-007 Ord. No. 3911 Enacted: Aug 2, 1977 Construction Date: 1892

1419 F Street APN: 002-0126-014 Ord. No. 3911 Enacted: Aug 2, 1977 Construction Date: 1883 DEMOLISHED

1423 F Street APN: 002-0126-013 Ord. No. 3911 Enacted: Aug 2, 1977 Construction Date: 1883 DEMOLISHED

1424 F Street APN: 002-0165-008 Ord. No. 3911 Enacted: Aug 2, 1977 Construction Date: 1894

1426 F Street APN: 002-0165-009 Ord. No. 3911 Enacted: Aug 2, 1977 Construction Date: 1895

1428-1430 F Street APN: 002-0165-010 Ord. No. 3911 Enacted: Aug 2, 1977 Construction Date: c. 1895

1501 F Street APN: 002-0132-022 Ord. No. 3911 Enacted: Aug 2, 1977 Construction Date: 1900

1508 F Street APN: 002-0171-003 Ord. No. 3911 Enacted: Aug 2, 1977 Construction Date: 1893 1511 F Street APN: 002-0132-020 Ord. No. 3911 Enacted: Aug 2, 1977 Construction Date: 1895 MOVED FROM 1930 P ST

1630 F Street APN: 002-0173-031 Ord. No. 3911 Enacted: Aug 2, 1977 Construction Date: 1896

1700 F Street APN: 002-0175-003 Ord. No. 3911 Enacted: Aug 2, 1977 Construction Date: 1898

1706 F Street APN: 002-0175-004 Ord. No. 3911 Enacted: Aug 2, 1977 Construction Date: 1898

1710 F Street APN: 002-0175-005 Ord. No. 3911 Enacted: Aug 2, 1977 Construction Date: c. 1890

1714 F Street APN: 002-0175-007 Ord. No. 3911 Enacted: Aug 2, 1977

Construction Date: c. 1885-1890

1730 F Street APN: 002-0175-011 Ord. No. 82-046 Enacted: June 15, 1982 Construction Date: 1922

Historic Name: Giachino Matranga-Groceries

1801 F Street APN: 003-0122-022 Ord. No. 3911 Enacted: Aug 2, 1977 Construction Date: 1906

OFFICIAL LISTING OF LANDMARKS AND HISTORICAL DISTRICTS

WITHIN THE CITY OF SACRAMENTO

(Pursuant to Chapter 17.134 of the Sacramento City Code)

1805 & 1807 F Street APN: 003-0122-021 Ord. No. 3911 Enacted: Aug 2, 1977 Construction Date: 1911

1811 F Street APN: 003-0122-020 Ord. No. 3911 Enacted: Aug 2, 1977 Construction Date: 1913

1815 F Street APN: 003-0122-019 Ord. No. 3911 Enacted: Aug 2, 1977

Construction Date: c. 1905-1910

1818 F Street APN: 003-0171-007 Ord. No. 3911 Enacted: Aug 2, 1977 Construction Date: 1887

1824 F Street APN: 003-0171-009 Ord. No. 3911 Enacted: Aug 2, 1977 Construction Date: 1885

1830 F Street APN: 003-0171-010 Ord. No. 3911 Enacted: Aug 2, 1977 Construction Date: c. 1885

1904 F Street APN: 003-0173-004 Ord. No. 3911 Enacted: Aug 2, 1977 Construction Date: c. 1898

2019 F Street APN: 003-0126-018 Ord. No. 3911 Enacted: Aug 2, 1977

Construction Date: c. 1905-1910

2100 F Street APN: 003-0181-003 Ord. No. 3911 Enacted: Aug 2, 1977

Construction Date: c. 1910-1911

2111 F Street APN: 003-0132-017 Ord. No. 3911 Enacted: Aug 2, 1977 Construction Date: c. 1905

2112 F Street APN: 003-0181-004 Ord. No. 3911 Enacted: Aug 2, 1977

Construction Date: c. 1905-1910

2131 F Street APN: 003-0132-014 Ord. No. 3911 Enacted: Aug 2, 1977 Construction Date: 1913

2301 F Street APN: 003-0136-021 Ord. No. 82-046 Enacted: June 15, 1982 Construction Date: 1927

Historic Name: Ed Smith Service Station

2508 F Street APN: 003-0193-004 Ord. No. 3911 Enacted: Aug 2, 1977 Construction Date: 1894

2728 F Street APN: 003-0201-009 Ord. No. 3911 Enacted: Aug 2, 1977 Construction Date: c. 1895

"G" Street:

917 G Street APN: 002-0151-030 Ord. No. 82-029 Enacted: Apr 27, 1982 Construction Date: c. 1863

OFFICIAL LISTING OF LANDMARKS AND HISTORICAL DISTRICTS

WITHIN THE CITY OF SACRAMENTO (Pursuant to Chapter 17.134 of the Sacramento City Code)

925 G Street

APN: 002-0151-017 Ord. No. 82-029 Enacted: Apr 27, 1982

Construction Date: 1869

1022 G Street APN: 002-0154-008 Ord. No. 82-029 Enacted: Apr 27, 1982 Construction Date: 1910

1106 G Street APN: 002-0156-005 Ord. No. 82-029 Enacted: Apr 27, 1982 Construction Date: 1871

1108 G Street APN: 002-0156-006 Ord. No. 82-029 Enacted: Apr 27, 1982

Construction Date: c. 1870-1873

1112 G Street APN: 002-0156-008 Ord. No. 82-029 Enacted: Apr 27, 1982 Construction Date: 1905

1211-1215 G Street APN: 002-0161-017 Ord. No. 82-046 Enacted: Jun 15, 1982 Construction Date: 1930

1301 G Street APN: 002-0163-024 Ord. No. 3911 Enacted: Aug 2, 1977 Construction Date: c. 1870

1307 G Street APN: 002-0163-023 Ord. No. 3911 Enacted: Aug 2, 1977

Construction Date: c. 1905-1910

1400 & 1408 G Street APN: 002-0166-002 Ord. No. 82-046 Enacted: Jun 15, 1982

Construction Date: 1894-1895 Historic Name: W.J. Toland-Grocery

1509 G Street APN: 002-0171-018 Ord. No. 3911 Enacted: Aug 2, 1977 Construction Date: c. 1890

1511 G Street APN: 002-0171-017 Ord. No. 3911 Enacted: Aug 2, 1977 Construction Date: c. 1905

1723 G Street APN: 002-0175-015 Ord. No. 3911 Enacted: Aug 2, 1977 Construction Date: c. 1880

1807 G Street APN: 003-0171-019 Ord. No. 3911 Enacted: Aug 2, 1977

Construction Date: c. 1895-1900

1822 G Street APN: 003-0172-008 Ord. No. 3911 Enacted: Aug 2, 1977 Construction Date: 1913

1826 G Street APN: 003-0172-009 Ord. No. 3911 Enacted: Aug 2, 1977 Construction Date: 1871

1905 G Street APN: 003-0173-014 Ord. No. 3911 Enacted: Aug 2, 1977 Construction Date: c. 1889

OFFICIAL LISTING OF LANDMARKS AND HISTORICAL DISTRICTS

WITHIN THE CITY OF SACRAMENTO

(Pursuant to Chapter 17.134 of the Sacramento City Code)

2001 G Street APN: 003-0175-021 Ord. No. 3911 Enacted: Aug 2, 1977 Construction Date: 1915

2101 G Street APN: 003-0181-014 Ord. No. 3911 Enacted: Aug 2, 1977

Construction Date: c. 1905-1910

2120 G Street APN: 003-0182-005 Ord. No. 3911 Enacted: Aug 2, 1977 Construction Date: c. 1912

2331 G Street APN: 003-0185-023 Ord. No. 3911 Enacted: Aug 2, 1977 Construction Date: c. 1900

2410 & 2414 G Street APN: 003-0192-005 Ord. No. 3911 Enacted: Aug 2, 1977 Construction Date: 1894

2418 G Street APN: 003-0192-006 Ord. No. 3911 Enacted: Aug 2, 1977 Construction Date: 1894

2431 G Street APN: 003-0191-016 Ord. No. 3911 Enacted: Aug 2, 1977

Construction Date: c. 1905-1910

2531 G Street APN: 003-0193-012 Ord. No. 3911 Enacted: Aug 2, 1977

Construction Date: c. 1910-1915

2620 G Street APN: 003-0196-007 Ord. No. 3911 Enacted: Aug 2, 1977 Construction Date: 1896

2628 G Street APN: 003-0196-008 Ord. No. 3911 Enacted: Aug 2, 1977 Construction Date: c. 1890

2718 G Street APN: 003-0202-001 Ord. No. 82-046 Enacted: Jun 15, 1982 Construction Date: c. 1925

Historic Name: Marshall Elementary School

3012 G Street

APN: 003-0212-007/003-0212-008

Ord. No. 3911 Enacted: Aug 2, 1977 Construction Date: 1916

3023 G Street APN: 003-0211-009 Ord. No. 81-117 Enacted: Dec 22, 1981 Construction Date: 1894-1895

3024 G Street APN: 003-0212-009 Ord. No. 82-086 Enacted: Oct 12, 1982 Construction Date: c. 1923

3025 G Street APN: 003-0212-009 Ord. No. 82-086 Enacted: Oct 12, 1982 Construction Date: 1923

3026 G Street APN: 003-0212-009 Ord. No. 82-086 Enacted: Oct 12, 1982 Construction Date: 1923

OFFICIAL LISTING OF LANDMARKS AND HISTORICAL DISTRICTS

WITHIN THE CITY OF SACRAMENTO

(Pursuant to Chapter 17.134 of the Sacramento City Code)

"H" Street:

925 H Street

APN: 002-0152-013,014,015

Ord. No. 3911 Enacted: Aug, 1977 Construction Date: 1885

Historic Name: Llewellyn Williams Mansion MOVED FROM 900 and 917 H ST; Historic

address 925 H ST

1021 H Street APN: 002-0152-015 Ord. No. 3911

Enacted: Aug 2, 1977 Construction Date: c. 1885

Historic Name: Latriada Apartments

1232 H Street

APN: 006-0051-008 Ord. No. 3911

Enacted: Aug 2, 1977

Construction Date: Unknown MOVED TO 610 14th ST

1300 H Street APN: 006-0053-001 Ord. No. 3911

Enacted: Aug 2, 1977 Construction Date: 1894

1301-1303 H Street APN: 002-0164-015 Ord. No. 3911 Enacted: Aug 2, 1977

Construction Date: Pre-1896

1307 H Street APN: 002-0164-014 Ord. No. 3911 Enacted: Aug 2, 1977 Construction Date: Pre-1865

1329 H Street APN: 002-0164-009 Ord. No. 3916 Enacted: Aug 9, 1977 Construction Date: c. 1880 1530 H Street APN: 006-0061-003 Ord. No. 3911 Enacted: Aug 2, 1977

Construction Date: 1898

Historic Name: Governor's Mansion

Construction Date: 1878

Historic Name: Governor's Mansion

Carriage House

1616 H Street APN: 006-0063-003 Ord. No. 3911 Enacted: Aug 2, 1977

Construction Date: c. 1905-1910

1717 H Street APN: 002-0176-014 Ord. No. 3911 Enacted: Aug 2, 1977

Enacted: Aug 2, 1977 Construction Date: 1900

1826 H Street APN: 007-0011-009 Ord. No. 3911 Enacted: Aug 2, 1977 Construction Date: 1910

1827 H Street APN: 003-0172-015 Ord. No. 3911 Enacted: Aug 2, 1977 Construction Date: Pre-1875

1828-1830 H Street APN: 007-0011-010 Ord. No. 3911 Enacted: Aug 2, 1977 Construction Date: 1910

1900 H Street APN: 007-0013-002 Ord. No. 3911 Enacted: Aug 2, 1977 Construction Date: 1883

1906 H Street APN: 007-0013-003 Ord. No. 3911 Enacted: Aug 2, 1977 Construction Date: c. 1880

OFFICIAL LISTING OF LANDMARKS AND HISTORICAL DISTRICTS

WITHIN THE CITY OF SACRAMENTO

(Pursuant to Chapter 17.134 of the Sacramento City Code)

2001 H Street APN: 003-0176-015 Ord. No. 3911 Enacted: Aug 2, 1977 Construction Date: c. 1909

2015 H Street APN: 003-0176-019 Ord. No. 3911 Enacted: Aug 2, 1977 Construction Date: 1908

2030 H Street APN: 007-0015-007 Ord. No. 82-046 Enacted: Jun 15, 1982 Construction Date: 1908-1909

Historic Name: Boulevard Pharmacy

2101 H Street APN: 003-0182-014 Ord. No. 3911 Enacted: Aug 2, 1977 Construction Date: 1909

2106 H Street APN: 007-0021-004 Ord. No. 3911 Enacted: Aug 2, 1977

Construction Date: c. 1907-1910

2115 H Street APN: 003-0182-013 Ord. No. 3911 Enacted: Aug 2, 1977 Construction Date: 1909

2119 H Street APN: 003-0182-012 Ord. No. 3911 Enacted: Aug 2, 1977 Construction Date: 1909

2120 H Street APN: 007-0021-008 Ord. No. 3911 Enacted: Aug 2, 1977 Construction Date: c. 1893 2131 H Street APN: 003-0182-017 Ord. No. 3911 Enacted: Aug 2, 1977 Construction Date: 1907

2201 H Street APN: 003-0184-019 Ord. No. 3911 Enacted: Aug 2, 1977

Construction Date: c. 1905-1910

2217-2219 H Street APN: 003-0184-016 Ord. No. 3911 Enacted: Aug 2, 1977 Construction Date: 1912

2222 H Street APN: 007-0023-007 Ord. No. 3911 Enacted: Aug 2, 1977

Construction Date: c. 1910-1915

2230 H Street APN: 007-0023-009 Ord. No. 3911 Enacted: Aug 2, 1977 Construction Date: 1896

2308 H Street APN: 007-0025-002 Ord. No. 3911 Enacted: Aug 2, 1977 Construction Date: 1878

2312 H Street APN: 007-0025-003 Ord. No. 3911 Enacted: Aug 2, 1977 Construction Date: 1881

2324 H Street APN: 007-0025-006 Ord. No. 3911 Enacted: Aug 2, 1977 Construction Date: 1890

OFFICIAL LISTING OF LANDMARKS AND HISTORICAL DISTRICTS

WITHIN THE CITY OF SACRAMENTO (Pursuant to Chapter 17.134 of the Sacramento City Code)

2330 H Street APN: 007-0025-007 Ord. No. 3911 Enacted: Aug 2, 1977 Construction Date: 1893

2400 H Street APN: 007-0031-002 Ord. No. 3911 Enacted: Aug 2, 1977

Construction Date: 1895-1900

2401 H Street APN: 003-0192-021 Ord. No. 3911 Enacted: Aug 2, 1977 Construction Date: 1899

2404 H Street APN: 007-0031-003 Ord. No. 3911 Enacted: Aug 2, 1977 Construction Date: c. 1900

2405 H Street APN: 003-0192-020 Ord. No. 3911 Enacted: Aug 2, 1977 Construction Date: c. 1900

2409 H Street APN: 003-0192-019 Ord. No. 3911 Enacted: Aug 2, 1977 Construction Date: 1895-1900

2417 H Street APN: 003-0192-017 Ord. No. 3911 Enacted: Aug 2, 1977

Construction Date: c. 1900-1905

2500 H Street APN: 007-0033-003 Ord. No. 3911 Enacted: Aug 2, 1977 Construction Date: 1903 2531 H Street APN: 003-0194-018 Ord. No. 3911 Enacted: Aug 2, 1977

Construction Date: c. 1910-1913

2604 H Street APN: 007-0035-004 Ord. No. 3911 Enacted: Aug 2, 1977 Construction Date: c. 1915 MOVED TO 914 E ST

2611 H Street APN: 003-0196-020 Ord. No. 3911 Enacted: Aug 2, 1977 Construction Date: c. 1910

2630 H Street APN: 007-0035-010 Ord. No. 3911 Enacted: Aug 2, 1977 Construction Date: Pre-1885 MOVED TO 925-927 F ST

2710 H Street APN: 007-0041-005 Ord. No. 3911 Enacted: Aug 2, 1977 Construction Date: 1901

2721 H Street APN: 003-0202-007 Ord. No. 3911 Enacted: Aug 2, 1977 Construction Date: c. 1910-1913

2727 H Street APN: 003-0202-005 Ord. No. 3911 Enacted: Aug 2, 1977 Construction Date: 1913

2731 H Street APN: 003-0202-004 Ord. No. 3911 Enacted: Aug 2, 1977 Construction Date: 1898

OFFICIAL LISTING OF LANDMARKS AND HISTORICAL DISTRICTS

WITHIN THE CITY OF SACRAMENTO

(Pursuant to Chapter 17.134 of the Sacramento City Code)

3027 H Street APN: 003-0212-028 Ord. No. 3911 Enacted: Aug 2, 1977

Construction Date: Unknown

DEMOLISHED

"I" Street:

431 I Street

APN: 002-0010-034 Ord. No. 82-046 Enacted: Jun 15, 1982 Construction Date: 1925

Historic Name: Southern Pacific Railroad

Sacramento Depot

435 I Street

APN: 002-0010-042 Ord. No. 82-046 Enacted: Jun 15, 1982 Construction Date: 1925 Historic Name: REA Building

800 I Street

APN: 006-0036-002 Ord. No. 82-046 Enacted: Jun 15, 1982 Construction Date: Unknown

DEMOLISHED

801 I Street

APN: 006-0035-010 Ord. No. 82-046 Enacted: Jun 15, 1982 Construction Date: 1933

Historic Name: US Postal Service Metro Station

828 I Street

APN: 006-0036-037 Ord. No. 83-115 Enacted: Sep 28, 1983 Construction Date: 1918

Historic Name: Sacramento City Library

915 I Street

APN: 006-0041-012 Ord. No. 83-115 Enacted: Sep 28, 1983 Construction Date: 1911 Historic Name: City Hall 1200 I Street

APN: 006-0052-003/006-0052-004

Ord. No. 82-046 Enacted: Jun 15, 1982 Construction Date: c. 1930

Historic Name: BF Goodrich Tire Center

1700 I Street

APN: 006-0066-001/006-0066-014

Ord. No. 82-046 Enacted: Jun 15, 1982

Construction Date: I Street Market

1816-1818 I Street APN: 007-0012-007 Ord. No. 3911 Enacted: Aug 2, 1977 Construction Date: 1920

1927 I Street APN: 007-0013-008 Ord. No. 3911 Enacted: Aug 2, 1977

Construction Date: Unknown

DEMOLISHED

2001 I Street

APN: 007-0015-016 Ord. No. 3911 Enacted: Aug 2, 1977 Construction Date: 1880

2011 I Street APN: 007-0015-014 Ord. No. 3911 Enacted: Aug 2, 1977 Construction Date: 1900

2100 I Street APN: 007-0022-002 Ord. No. 3911 Enacted: Aug 2, 1977 Construction Date: c. 1915

2101 I Street APN: 007-0021-027 Ord. No. 3911 Enacted: Aug 2, 1977 Construction Date: 1898

OFFICIAL LISTING OF LANDMARKS AND HISTORICAL DISTRICTS

WITHIN THE CITY OF SACRAMENTO

(Pursuant to Chapter 17.134 of the Sacramento City Code)

2111 I Street APN: 007-0021-029 Ord. No. 3911 Enacted: Aug 2, 1977 Construction Date: c. 1890

2125 I Street APN: 007-0021-024 Ord. No. 3911 Enacted: Aug 2, 1977 Construction Date: c. 1894

2213-2215 I Street APN: 007-0023-018 Ord. No. 3911 Enacted: Aug 2, 1977

Construction Date: c. 1913-1915

2300 I Street APN: 007-0026-004 Ord. No. 3911 Enacted: Aug 2, 1977

Enacted: Aug 2, 1977 Construction Date: c. 1906

2329-2331 I Street APN: 007-0025-009 Ord. No. 82-046 Enacted: Jun 15, 1982

Construction Date: 1906-1907 Historic Name: J.H. Hogan-Grocer

2400 I Street APN: 007-0032-004 Ord. No. 3911 Enacted: Aug 2, 1977 Construction Date: c. 1900

2401 I Street APN: 007-0031-018 Ord. No. 3911 Enacted: Aug 2, 1977 Construction Date: 1894

2402 I Street APN: 007-0032-005 Ord. No. 3911 Enacted: Aug 2, 1977 Construction Date: c. 1900 2404 I Street APN: 007-0032-006 Ord. No. 3911 Enacted: Aug 2, 1977 Construction Date: 1900

2405 I Street APN: 007-0031-017 Ord. No. 3911 Enacted: Aug 2, 1977 Construction Date: c. 1894

2416 I Street APN: 007-0032-009 Ord. No. 3911 Enacted: Aug 2, 1977 Construction Date: 1892-1897

2417 I Street APN: 007-0031-014 Ord. No. 3911 Enacted: Aug 2, 1977 Construction Date: c. 1883

2501 I Street APN: 007-0033-021 Ord. No. 3911 Enacted: Aug 2, 1977 Construction Date: c. 1900

2505 I Street APN: 007-0033-020 Ord. No. 3911 Enacted: Aug 2, 1977 Construction Date: c. 1915

2608-2610 I Street APN: 007-0036-004 Ord. No. 3911 Enacted: Aug 2, 1977 Construction Date: 1886

2614 I Street APN: 007-0036-006 Ord. No. 3911 Enacted: Aug 2, 1977 Construction Date: c. 1908

OFFICIAL LISTING OF LANDMARKS AND HISTORICAL DISTRICTS

WITHIN THE CITY OF SACRAMENTO

(Pursuant to Chapter 17.134 of the Sacramento City Code)

2620-2626 I Street APN: 007-0035-016 Ord. No. 3911 Enacted: Aug 2, 1977

Construction Date: c. 1918-1920

2625 I Street

APN: 007-0035-015 Ord. No. 3911 Enacted: Aug 2, 1977 Construction Date: Unknown

Historic Name: Wilder Home MOVED TO 516 10th ST

2630-2632 I Street APN: 007-0036-018 Ord. No. 3911

Enacted: Aug 2, 1977 Construction Date: c. 1900

2828-2830 I Street APN: 007-0043-013 Ord. No. 3911 Enacted: Aug 2, 1977 Construction Date: c. 1912

3020 I Street

APN: 007-0052-008 Ord. No. 3911 Enacted: Aug 2, 1977 Construction Date: c. 1895

"J" Street:

428 J Street & 1010 5th Street

APN: 006-0087-043 Ord. No. 82-046 Enacted: Jun 15, 1982 Construction Date: 1914

Historic Name: Traveler's Hotel

600 J Street & 1007 6th Street

APN: 006-0091-001 Ord. No. 82-046 Enacted: Jun 15, 1982 Construction Date: 1930 Historic Name: Ramona Hotel

629 & 631 J Street APN: 006-0032-012 Ord. No. 82-046 Enacted: Jun 15, 1982 Construction Date: 1912

Historic Name: National Gold Bank of D.O.

Mills and Company

700 J Street & 1007 7th Street

APN: 006-0094-003 Ord. No. 82-046 Enacted: Jun 15, 1982

Construction Date: 1915-1916

Historic Name: Capital National Bank

727 J Street

APN: 006-0034-009 Ord. No. 82-046 Enacted: Jun 15, 1982

Construction Date: 1860-1861

Historic Name: Sylvester Tryon Building

800 J Street

APN: 006-0097-002 Ord. No. 82-046 Enacted: Jun 15, 1982 Construction Date: Unknown

DEMOLISHED

805 J Street

APN: 006-0032-020 Ord. No. 82-046 Enacted: Jun 15, 1982 Construction Date: Unknown

DEMOLISHED

812 J Street

APN: 006-0097-005 Ord. No. 82-046 Enacted: Jun 15, 1982

Construction Date: c. 1855-1863

Historic Name: A. Coolot Co./Comstock Bldg.

Destroyed by fire-July 2003

828-830 J Street APN: 006-0097-014 Ord. No. 82-046 Enacted: Jun 15, 1982 Construction Date: Unknown

DEMOLISHED

OFFICIAL LISTING OF LANDMARKS AND HISTORICAL DISTRICTS

WITHIN THE CITY OF SACRAMENTO

(Pursuant to Chapter 17.134 of the Sacramento City Code)

900 J Street

APN:006-0101-003 Ord. No. 82-046 Enacted: Jun 15, 1982

Construction Date: 1898

Historic Name: Ruhstaller Building

904 J Street

APN: 006-0101-004 Ord. No. 82-046 Enacted: Jun 15, 1982 Construction Date: c. 1856

Historic Name: Gogings Drug Store

920 J Street

APN: 006-0101-011 Ord. No. 82-046 Enacted: Jun 15, 1982

Construction Date: 1871-1872

Historic Name: John Bellmer & Company

926 J Street

APN: 006-0101-012 Ord. No. 82-046 Enacted: Jun 15, 1982 Construction Date: 1925

Historic Name: Cal Western Life Insurance Co.

1008 J Street

APN: 006-0103-003 Ord. No. 82-046 Enacted: Jun 15, 1982

Construction Date: c. 1925-1935

Historic Name: Fred Mayes Jeweler's Clock

1123 & 1131 J Street APN: 006-0047-009 Ord. No. 82-046 Enacted: Jun 15, 1982 Construction Date: 1920

Historic Name: Masonic Temple

1208-1208^{1/2} J Street APN: 006-0111-003 Ord. No. 82-046 Enacted: Jun 15, 1982 Construction Date: 1910-1911

Historic Name: Neva/Emigh Hardware

1230 J Street APN: 006-0111-007

Ord. No. 82-046

Enacted: Jun 15, 1982 Construction Date: 1923

Historic Name: Public Market

1329-1331 J Street APN: 006-0054-025 Ord. No. 82-046 Enacted: Jun 15, 1982

Construction Date: Unknown

DEMOLISHED

1515 J Street

APN: 006-0062-001 Ord. No. 83-115 Enacted: Sep 28, 1983 Construction Date: 1925-1927

Historic Name: Sacramento Memorial

Auditorium

1530 J Street

APN: 006-0121-008 Ord. No. 82-046 Enacted: Jun 15, 1982 Construction Date: 1922

Historic Name: W.I. Elliot Company

1600-1608 J Street

APN: 006-0121-001/006-0121-002

Ord. No. 82-046 Enacted: Jun 15, 1982 Construction Date: Unknown

DEMOLISHED

1624-1630 J Street APN: 006-0123-006 Ord. No. 82-046 Enacted: Jun 15, 1982 Construction Date: 1910 Historic Name: Kost Building

1700 J Street APN: 006-0125-001 Ord. No. 82-046 Enacted: Jun 15, 1982

Construction Date: 1926

Historic Name: R.H. Black Package Grocery

Company

OFFICIAL LISTING OF LANDMARKS AND HISTORICAL DISTRICTS

WITHIN THE CITY OF SACRAMENTO

(Pursuant to Chapter 17.134 of the Sacramento City Code)

1800 J Street APN: 007-0081-001 Ord. No. 3911 Enacted: Aug 2, 1977 Construction Date: 1873

1910 J Street APN: 007-0083-012 Ord. No. 82-055 Enacted: Jul 6, 1982 Construction Date: 1909

Historic Name: Western Pacific Railroad

Passenger Station

1925 J Street (water tower only)

APN: 007-0014-011 Ord. No. 3911 Enacted: Aug 2, 1977 Construction Date: 1881

2100 J Street APN: 007-0091-001 Ord. No. 82-046 Enacted: Jun 15, 1982 Construction Date: 1925

Historic Name: 1st United Methodist Church

2308 & 2310 J Street APN: 007-0095-004 Ord. No. 3911 Enacted: Aug 2, 1977 Construction Date: 1909

2406-2408 J Street APN: 007-0101-002 Ord. No. 3911 Enacted: Aug 2, 1977 Construction Date: c. 1895

2610 J Street APN: 007-0105-004 Ord. No. 3911 Enacted: Aug 2, 1977 Construction Date: 1896

2616 & 2618 J Street APN: 007-0105-006 Ord. No. 3911 Enacted: Aug 2, 1977

Construction Date: c. 1910-1915

2620 J Street APN: 007-0105-007 Ord. No. 3911 Enacted: Aug 2, 1977 Construction Date: 1897

2626 J Street APN: 007-0105-008 Ord. No. 3911 Enacted: Aug 2, 1977 Construction Date: 1898

2627 J Street APN:007-0036-011 Ord. No. 3911 Enacted: Aug 2, 1977 Construction Date: c. 1900

2724 & 2728 & 2730 J Street

APN: 007-0111-007 Ord. No. 82-046 Enacted: Jun 15, 1982 Construction Date: 1922

Historic Name: Born Brother's Groceries

"K" Street:

700 K Street APN: 006-0096-002 Ord. No. 82-046 Enacted: Jun 15, 1982 Construction Date: 1929

Historic Name: Pacific State Savings Bank

716 K Street APN: 006-0096-006 Ord. No. 82-046 Enacted: Jun 15, 1982 Construction Date: c. 1870

717 K Street APN: 006-0096-022 Ord. No. 82-046 Enacted: Jun 15, 1982 Construction Date: 1904

Historic Name: Ochsner Building

OFFICIAL LISTING OF LANDMARKS AND HISTORICAL DISTRICTS

WITHIN THE CITY OF SACRAMENTO

(Pursuant to Chapter 17.134 of the Sacramento City Code)

801-821 K Street APN: 006-0097-001 Ord. No. 82-046 Enacted: Jun 15, 1982

Construction Date: Unknown

DEMOLISHED

818 K Street

APN: 006-0098-009 Ord. No. 82-046 Enacted: Jun 15, 1982 Construction Date: 1931

Historic Name: S.H. Kress and Company

825 & 831 K Street APN: 006-0097-012 Ord. No. 82-046 Enacted: Jun 15, 1982 Construction Date: 1881

Historic Name: Hale Brothers and Company

1013 K Street APN: 006-0103-011 Ord. No. 82-046 Enacted: Jun 15, 1982 Construction Date: 1910-1911 Historic Name: Empress Theater Current Name: Crest Theater

1029-1031 K Street & 1020 11th Street

APN: 006-0103-010 Ord. No. 82-046 Enacted: Jun 15, 1982 Construction Date: 1910-1911

Historic Name: Mohr and Yoerk Realty Co.

1100 K Street APN: 006-0106-002 Ord. No. 82-046 Enacted: Jun 15, 1982 Construction Date: 1912

Historic Name: PG&E Company

1106-1112 K Street APN: 006-0106-009 Ord. No. 82-046 Enacted: Jun 15, 1982 Construction Date: Unknown

DEMOLISHED

1130 K Street & 1111 12th Street

APN: 006-0106-004 Ord. No. 82-046 Enacted: Jun. 15, 1982 Construction Date: 1923-1924

Historic Name: Weinstock, Lubin, and Company

1217 K Street APN: 006-0111-017 Ord. No. 82-055 Enacted: Jul 6, 1982 Construction Date: 1940 Historic Name: Esquire Theater

1414 K Street APN: 006-0116-002 Ord. No. 82-046 Enacted: Jun 15, 1982 Construction Date: 1924-1925

Historic Name: Pacific Telephone Inland

Division Headquarters

1700 K Street APN: 006-0126-020 Ord. No. 82-046 Enacted: Jun 15, 1982 Construction Date: Unknown

DEMOLISHED

2131 K Street & 1026 22nd Street

APN: 007-0091-006 Ord. No. 82-046 Enacted: Jun 15, 1982 Construction Date: 1924-1925

Historic Name: J.F. Giovanetti Groceries

2228-2230 K Street

APN: 007-0094-009/007-0094-010

Ord. No. 3911 Enacted: Aug 2, 1977 Construction Date: 1907

2231 K Street APN: 007-0093-014 Ord. No. 3911 Enacted: Aug 2, 1977

Construction Date: c. 1905-1910

OFFICIAL LISTING OF LANDMARKS AND HISTORICAL DISTRICTS

WITHIN THE CITY OF SACRAMENTO

(Pursuant to Chapter 17.134 of the Sacramento City Code)

2321 & 2323 K Street APN: 007-0095-016 Ord. No. 3911 Enacted: Aug 2, 1977

Construction Date: Unknown

2326 K Street & 1114 24th Street

APN: 007-0096-006 Ord. No. 3911 Enacted: Aug 2, 1977 Construction Date: c. 1890

2330 K Street APN: 007-0096-006 Ord. No. 82-046 Enacted: Jun 15, 1982 Construction Date: Unknown

2428 K Street APN: 007-0102-009 Ord. No. 4221

DEMOLISHED

Enacted: May 5, 1979 Construction Date: 1891

2430 K Street APN: 007-0102-010 Ord. No. 3911 Enacted: Aug 2, 1977 Construction Date: 1890

2719 K Street APN: 007-0111-015 Ord. No. 82-046 Enacted: Jun 15, 1982 Construction Date: 1925 Historic Name: Eastern Star Hall

"L" Street:

1121 L Street APN: 006-0106-005 Ord. No. 84-118 Enacted: Dec 18, 1984 Construction Date: 1924 Historic Name: Senator Hotel 1531 L Street APN: 006-0122-006 Ord. No. 82-046 Enacted: Jun 15, 1982 Construction Date: 1929

Historic Name: Firestone Store #7586

1700 L Street APN: 006-0175-001 Ord. No. 82-046 Enacted: Jun 15, 1982 Construction Date: 1931

Historic Name: California State Automobile

Association

1701 L Street APN: 006-0126-016 Ord. No. 82-046 Enacted: Jun 15, 1982 Construction Date: Unknown

Historic Name: Evangelical Lutheran Church

1800 & 1802 L Street APN: 007-0141-003 Ord. No. 82-046 Enacted: Jun 15, 1982

Construction Date: 1909-1910

Historic Name: Abraham Harris-Grocer

1804-1806 L Street APN: 007-0141-004 Ord. No. 3911 Enacted: Aug 2, 1977

Construction Date: 1910-1915

1928 L Street APN: 007-0143-007 Ord. No. 3911 Enacted: Aug 2, 1977 Construction Date: 1890

Historic Name: Mercantile House

1931 L Street APN: 007-0084-013 Ord. No. 3911 Enacted: Aug 2, 1977

Enacted: Aug 2, 1977 Construction Date: 1900

OFFICIAL LISTING OF LANDMARKS AND HISTORICAL DISTRICTS

WITHIN THE CITY OF SACRAMENTO

(Pursuant to Chapter 17.134 of the Sacramento City Code)

2101 L Street APN: 007-0092-023 Ord. No. 82-046 Enacted: Jun 15, 1982 Construction Date: 1926

Historic Name: Redman's Hall/J.M. Carney -

Drugs

2109 L Street APN: 007-0092-021 Ord. No. 3911 Enacted: Aug 2, 1977 Construction Date: c. 1890

2126 L Street APN: 007-0151-008 Ord. No. 3911 Enacted: Aug 2, 1977

Construction Date: c. 1895-1900

2127, 2129-2131 L Street

APN: 007-0092-017/007-0092-016

Ord. No. 3911 Enacted: Aug 2, 1977 Construction Date: c. 1900

2130 L Street APN: 007-0151-009 Ord. No. 3911 Enacted: Aug 2, 1977 Construction Date: 1899

2200 L Street APN: 007-0153-003 Ord. No. 3911 Enacted: Aug 2, 1977 Construction Date: 1905

2208 L Street APN: 007-0153-005 Ord. No. 82-046 Enacted: Jun 15, 1982 Construction Date: c. 1910

Historic Name: F.A. Lafferty-Auto Livery

2215 L Street APN: 007-0094-017 Ord. No. 3911 Enacted: Aug 2, 1977 Construction Date: 1896 2230 L Street APN: 007-0153-010 Ord. No. 3911 Enacted: Aug 2, 1977 Construction Date: 1905

2301 L Street APN: 007-0096-016 Ord. No. 3911 Enacted: Aug 2, 1977 Construction Date: 1889

MOVED FROM 2117 CAPITOL AVE.

2307 L Street APN: 007-0096-015 Ord. No. 3911 Enacted: Aug 2, 1977 Construction Date: c. 1900

2310 L Street APN: 007-0155-025 Ord. No. 3911 Enacted: Aug 2, 1977 Construction Date: Unknown

DEMOLISHED

2324 L Street APN: 007-0155-025 Ord. No. 82-046 Enacted: Jun 15, 1982 Construction Date: 1929

Historic Name: First Baptist Church of

Sacramento

2401 L Street & 1127 24th Street

APN: 007-0102-023 Ord. No. 3911 Enacted: Aug 2, 1977 Construction Date: 1904

2412 L Street APN: 007-0161-006 Ord. No. 3911 Enacted: Aug 2, 1977

Construction Date: 1895-1900

2431 L Street APN: 007-0102-015 Ord. No. 3911 Enacted: Aug 2, 1977 Construction Date: c. 1895

OFFICIAL LISTING OF LANDMARKS AND HISTORICAL DISTRICTS

WITHIN THE CITY OF SACRAMENTO

(Pursuant to Chapter 17.134 of the Sacramento City Code)

2517-2519 L Street APN: 007-0104-019 Ord. No. 3911 Enacted: Aug 2, 1977

Construction Date: Unknown MOVED TO 310 28th ST

2525 L Street APN: 007-0104-019 Ord. No. 3911 Enacted: Aug 2, 1977 Construction Date: Unknown

DEMOLISHED

2527 L Street APN: 007-0104-019 Ord. No. 3911 Enacted: Aug 2, 1977

Construction Date: 1895. Damaged and rebuilt

as a 4-plex in 1991.

2700 L Street APN: 007-0171-001 Ord. No. 82-046 Enacted: Jun 15, 1982 Construction Date: 1926

Historic Name: Pioneer Memorial

Congregational Church

2701 L Street

APN: 007-0106-001/007-0112-001

Ord. No. 82-046 Enacted: Jun 15, 1982

Construction Date: 1840 and 1891

(reconstruction)

Historic Name: New Helvetia/Sutter's Fort

"M" Street:

* BETWEEN SACRAMENTO RIVER AND 10TH STREET – SEE "CAPITOL MALL"

* BETWEEN 15TH STREET AND ALHAMBRA BLVD – SEE "CAPITOL AVENUE"

"N" Street:

1228 N Street APN: 006-0222-027 Ord. No. 3911 Enacted: Aug 2, 1977

Construction Date: c. 1910-1915

1300 N Street APN: 006-0223-001 Ord. No. 82-046 Enacted: Jun 15, 1982 Construction Date: 1927

Historic Name: Westminster Presbyterian

Church

1400 N Street APN: 006-0225-001 Ord. No. 82-054 Enacted: Jul 6, 1982 Construction Date: 1929

Historic Name: Dean Apartments

1619 N Street APN: 006-0174-016 Ord. No. 82-046 Enacted: Jun 15, 1982 Construction Date: 1923

Historic Name: Thomas Jefferson Elem. School

1700 N Street APN: 006-0235-025 Ord. No. 3911 Enacted: Aug 2, 1977 Construction Date: c. 1885

1704 N Street APN: 006-0235-003 Ord. No. 3911 Enacted: Aug 2, 1977

Enacted: Aug 2, 1977 Construction Date: 1875

1712 N Street APN: 006-0235-005 Ord. No. 3911 Enacted: Aug 2, 1977 Construction Date: c. 1877

1724 N Street APN: 006-0235-022 Ord. No. 3911 Enacted: Aug 2, 1977

Construction Date: c. 1905-1910

OFFICIAL LISTING OF LANDMARKS AND HISTORICAL DISTRICTS

WITHIN THE CITY OF SACRAMENTO

(Pursuant to Chapter 17.134 of the Sacramento City Code)

1800 N Street APN: 007-0241-003 Ord. No. 3911 Enacted: Aug 2, 1977

Enacted: Aug 2, 1977 Construction Date: c. 1910

1806 N Street APN: 007-0241-004 Ord. No. 3911 Enacted: Aug 2, 1977

Construction Date: Unknown

1814 N Street APN: 007-0241-006 Ord. No. 3911 Enacted: Aug 2, 1977

Construction Date: Unknown

DEMOLISHED

1830 N Street APN: 007-0241-010 Ord. No. 3911 Enacted: Aug 2, 1977 Construction Date: 1882

1927 N Street APN: 007-0144-010 Ord. No. 3911 Enacted: Aug 2, 1977 Construction Date: c. 1890

1931 N Street APN: 007-0144-009 Ord. No. 3911 Enacted: Aug 2, 1977

Construction Date: Unknown

2012 N Street APN: 007-0245-007 Ord. No. 3911 Enacted: Aug 2, 1977 Construction Date: c. 1895

2016 N Street APN: 007-0245-008 Ord. No. 3911 Enacted: Aug 2, 1977 Construction Date: c. 1895 2021 N Street APN: 007-0146-015 Ord. No. 3911 Enacted: Aug 2, 1977

2115 N Street APN: 007-0152-015 Ord. No. 3911

Construction Date: c. 1911

Enacted: Aug 2, 1977 Construction Date: c. 1892

2117 & 2119 N Street APN: 007-0152-014 Ord. No. 3911 Enacted: Aug 2, 1977 Construction Date: c. 1894

2123 N Street APN: 007-0152-013 Ord. No. 3911 Enacted: Aug 2, 1977 Construction Date: 1897

2126-2128 N Street APN: 007-0251-010 Ord. No. 3911 Enacted: Aug 2, 1977

Construction Date: c. 1910-1915

2130 N Street APN: 007-0251-011 Ord. No. 3911 Enacted: Aug 2, 1977 Construction Date: c. 1888

2131 N Street APN: 007-0152-010 Ord. No. 3911 Enacted: Aug 2, 1977 Construction Date: 1900

2200 N Street APN: 007-0253-001 Ord. No. 3911 Enacted: Aug 2, 1977 Construction Date: 1903

OFFICIAL LISTING OF LANDMARKS AND HISTORICAL DISTRICTS

WITHIN THE CITY OF SACRAMENTO

(Pursuant to Chapter 17.134 of the Sacramento City Code)

2208 N Street APN: 007-0253-003 Ord. No. 3911 Enacted: Aug 2, 1977

Construction Date: c. 1905-1910

2213 N Street APN: 007-0154-016 Ord. No. 3911 Enacted: Aug 2, 1977 Construction Date: 1898

2215 N Street APN: 007-0154-015 Ord. No. 3911 Enacted: Aug 2, 1977 Construction Date: c. 1900

2217 N Street APN: 007-0154-014 Ord. No. 3911 Enacted: Aug 2, 1977 Construction Date: c. 1900

2218 N Street APN: 007-0253-005 Ord. No. 3911 Enacted: Aug 2, 1977 Construction Date: c. 1900

2228 N Street APN: 007-0253-007 Ord. No. 3911 Enacted: Aug 2, 1977 Construction Date: c. 1870

2301 N Street APN: 007-0156-021 Ord. No. 3911 Enacted: Aug 2, 1977 Construction Date: c. 1912

2312 N Street APN: 007-0255-004 Ord. No. 3911 Enacted: Aug 2, 1977 Construction Date: 1894 2326 N Street APN: 007-0255-007 Ord. No. 3911 Enacted: Aug 2, 1977 Construction Date: c. 1890

2328 N Street APN: 007-0255-007 Ord. No. 3911 Enacted: Aug 2, 1977 Construction Date: c. 1890

2400 N Street APN: 007-0261-001 Ord. No. 82-046 Enacted: Jun 15, 1982 Construction Date: 1922

Historic Name: Fremont Elementary School

2417-2419 N Street APN: 007-0162-013 Ord. No. 3911 Enacted: Aug 2, 1977 Construction Date: c. 1900

2501 N Street APN: 007-0164-021 Ord. No. 3911 Enacted: Aug 2, 1977 Construction Date: 1905

2504 N Street APN: 007-0263-004 Ord. No. 3911 Enacted: Aug 2, 1977 Construction Date: 1910

2526 N Street APN: 007-0263-009 Ord. No. 3911 Enacted: Aug 2, 1977 Construction Date: c. 1880

2530 N Street APN: 007-0263-010 Ord. No. 3911 Enacted: Aug 2, 1977

Construction Date: 1895-1900

OFFICIAL LISTING OF LANDMARKS AND HISTORICAL DISTRICTS

WITHIN THE CITY OF SACRAMENTO

(Pursuant to Chapter 17.134 of the Sacramento City Code)

2531 N Street APN: 007-0164-014 Ord. No. 3911 Enacted: Aug 2, 1977

Construction Date: 1895-1900

2600 N Street APN: 007-0265-002 Ord. No. 3911 Enacted: Aug 2, 1977

Construction Date: 1895-1900

"O" Street:

806 O Street

APN: 006-0206-022 Ord. No. 82-046 Enacted: Jun 15, 1982

Construction Date: Unknown

DEMOLISHED; DUPLICATE OF ORIGINAL

WAS BUILT

1020 O Street APN: 006-0214-004 Ord. No. 82-046 Enacted: Jun 15, 1982 Construction Date: Unknown

DEMOLISHED

1605 O Street APN: 006-0233-019 Ord. No. 3911 Enacted: Aug 2, 1977 Construction Date: 1886 MOVED TO 317 13th ST

1631 O Street APN: 006-0233-013 Ord. No. 3911 Enacted: Aug 2, 1977 Construction Date: 1900

1704 O Street APN: 006-0236-004 Ord. No. 3911 Enacted: Aug 2, 1977 Construction Date: 1895 1816 O Street APN: 007-0242-017 Ord. No. 3911 Enacted: Aug 2, 1977

Construction Date: Unknown

DEMOLISHED

1819 O Street APN: 007-0241-016 Ord. No. 3911 Enacted: Aug 2, 1977 Construction Date: 1900

2211 O Street APN: 007-0253-016 Ord. No. 3911 Enacted: Aug 2, 1977 Construction Date: c. 1890

2215 O Street APN: 007-0253-015 Ord. No. 3911 Enacted: Aug 2, 1977

Construction Date: c. 1885-1890

2219 O Street APN: 007-0253-014 Ord. No. 3911 Enacted: Aug 2, 1977

Construction Date: c. 1885-1890

2300 O Street APN: 007-0256-003 Ord. No. 82-046 Enacted: Jun 15, 1982 Construction Date: 1910-1911

Historic Name: James Pharmacy

APN: 007-0255-013 Ord. No. 3911 Enacted: Aug 2, 1977 Construction Date: 1908

2319 O Street

2321 O Street APN: 007-0255-012 Ord. No. 3911 Enacted: Aug 2, 1977 Construction Date: 1894

OFFICIAL LISTING OF LANDMARKS AND HISTORICAL DISTRICTS

WITHIN THE CITY OF SACRAMENTO

(Pursuant to Chapter 17.134 of the Sacramento City Code)

2322 O Street APN: 007-0256-009 Ord. No. 3911 Enacted: Aug 2, 1977 Construction Date: 1896

2517 O Street APN: 007-0263-017 Ord. No. 3911 Enacted: Aug 2, 1977 Construction Date: c. 1880

2530 O Street APN: 007-0264-010 Ord. No. 3911 Enacted: Aug 2, 1977 Construction Date: c. 1905

2610 O Street APN: 007-0266-006 Ord. No. 3911 Enacted: Aug 2, 1977 Construction Date: c. 1888

3001 & 3003 O Street APN: 007-0212-015 Ord. No. 82-046 Enacted: Jun 15, 1982 Construction Date: 1917

Historic Name: Rotas Brothers Groceries

"P" Street:

1025 P Street APN: 006-0214-005 Ord. No. 82-046 Enacted: Jun 15, 1982 Construction Date: Unknown

DEMOLISHED

1330 P Street APN: 006-0284-010 Ord. No. 3911 Enacted: Aug 2, 1977

Construction Date: c. 1895-1900

1700 P Street APN: 006-0295-003 Ord. No. 3911 Enacted: Aug 2, 1977 Construction Date: c. 1879 1706 P Street APN: 006-0295-004 Ord. No. 3911 Enacted: Aug 2, 1977

Construction Date: 1879

1712 P Street APN: 006-0295-005 Ord. No. 3911 Enacted: Aug 2, 1977 Construction Date: c. 1879

1728 P Street APN: 006-0295-007 Ord. No. 3911 Enacted: Aug 2, 1977

Construction Date: c. 1875-1882

1730 P Street APN: 006-0295-008 Ord. No. 3911 Enacted: Aug 2, 1977

Construction Date: c. 1875-1882

1800 P Street APN: 007-0311-024 Ord. No. 3911 Enacted: Aug 2, 1977

Enacted: Aug 2, 1977 Construction Date: 1894

1806 P Street APN: 007-0311-025 Ord. No. 3911 Enacted: Aug 2, 1977 Construction Date: c. 1884

1901 P Street APN: 007-0244-018 Ord. No. 3911 Enacted: Aug 2, 1977 Construction Date: 1894

1907 P Street APN: 007-0244-017 Ord. No. 3911 Enacted: Aug 2, 1977 Construction Date: 1894

OFFICIAL LISTING OF LANDMARKS AND HISTORICAL DISTRICTS

WITHIN THE CITY OF SACRAMENTO

(Pursuant to Chapter 17.134 of the Sacramento City Code)

1930 P Street

APN: 007-0313-008

Ord. No. 3911

Enacted: Aug 2, 1977

Construction Date: Unknown

MOVED TO 1511 F St

2011 P Street

APN: 007-0246-009

Ord. No. 4217

Enacted: May 1, 1979

Construction Date: 1915

Historic Name: Kliensorge House

2021 P Street

APN: 007-0246-006

Ord. No. 3911

Enacted: Aug 2, 1977

Construction Date: 1902

2110 & 2114 P Street

APN: 007-0321-017

Ord. No. 82-055

Enacted: Jul 6, 1982

Construction Date: 1925

Historic Name: C.H. Chatterton, Building

Contractor

2425-2431 P Street

APN: 007-0262-011

Ord. No. 3911

Enacted: Aug 2, 1977

Construction Date: c. 1915-1920

2500 P Street

APN: 007-0333-003

Ord. No. 82-046

Enacted: Jun 15, 1982

Construction Date: 1926

Historic Name: Model Market

2600 P Street

APN: 007-0335-003

Ord. No. 3911

Enacted: Aug 2, 1977

Construction Date: 1915

2607 P Street

APN: 007-0266-017

Ord. No. 3911

Enacted: Aug 2, 1977

UPDATED February 2007

Construction Date: 1910

2608 P Street

APN: 007-0335-005

Ord. No. 3911

Enacted: Aug 2, 1977

Construction Date: 1915

2609 P Street

APN: 007-0266-016

Ord. No. 3911

Enacted: Aug 2, 1977

Construction Date: 1895

2621 P Street

APN: 007-0266-014

Ord. No. 3911

Enacted: Aug 2, 1977

Construction Date: 1915

2625 P Street

APN: 007-0266-013

Ord. No. 3911

Enacted: Aug 2, 1977

Construction Date: 1917

"Q" Street:

1000 Q Street

APN: 006-0274-003

Ord. No. 81-117

Enacted: Dec 22, 1981

Construction Date: Unknown

1206 Q Street

APN: 006-0282-004

Ord. No. 3911

Enacted: Aug 2, 1977

Construction Date: c. 1885

1226 Q Street

APN: 006-0282-012

Ord. No. 3911

Enacted: Aug 2, 1977

Construction Date: c. 1895-1900

1314 Q Street

APN: 006-0285-007

Ord. No. 3911

Enacted: Aug 2, 1977

Construction Date: c. 1895

30

Note: Addresses of properties may not be all the addresses associated with the property; addresses shown reflect the address designated for the parcel in County records.

OFFICIAL LISTING OF LANDMARKS AND HISTORICAL DISTRICTS

WITHIN THE CITY OF SACRAMENTO

(Pursuant to Chapter 17.134 of the Sacramento City Code)

1316 Q Street APN: 006-0285-008 Ord. No. 3911 Enacted: Aug 2, 1977

Construction Date: c. 1885-1890

1318 Q Street APN: 006-0285-009 Ord. No. 3911 Enacted: Aug 2, 1977

Construction Date: c. 1885-1890

1322 Q Street APN: 006-0285-010 Ord. No. 3911 Enacted: Aug 2, 1977 Construction Date: 1888

1329 & 1331 Q Street APN: 006-0284-015 Ord. No. 3911 Enacted: Aug 2, 1977 Construction Date: Unknown MOVED FROM 1315 16th ST

1500 Q Street APN: 006-0292-001 Ord. No. 82-046 Enacted: Jun 15, 1982 Construction Date: c. 1894

Historic Name: Manuel Enos-Grocer

1502 Q Street APN: 006-0292-002 Ord. No. 3911 Enacted: Aug 2, 1977

Construction Date: Unknown

1518 Q Street APN: 006-0292-005 Ord. No. 3911 Enacted: Aug 2, 1977

Construction Date: 1910-1915

1522 Q Street APN: 006-0292-006 Ord. No. 3911 Enacted: Aug 2, 1977 Construction Date: c. 1894 1526 Q Street APN: 006-0292-008 Ord. No. 3911 Enacted: Aug 2, 1977 Construction Date: c. 1880

1701 Q Street APN: 006-0295-018 Ord. No. 3911 Enacted: Aug 2, 1977 Construction Date: c. 1917 Historic Name: The Bidwell

1800 Q Street & 1707 18th Street

APN: 007-0312-003 Ord. No. 82-046 Enacted: Jun 15, 1982

Construction Date: 1910-1911, 1926-1927

1814 Q Street APN: 007-0312-006 Ord. No. 3911 Enacted: Aug 2, 1977 Construction Date: Unknown

DEMOLISHED

1816 Q Street APN: 007-0312-007 Ord. No. 3911 Enacted: Aug 2, 1977 Construction Date: Unknown

DEMOLISHED

1818 Q Street APN: 007-0312-008 Ord. No. 3911 Enacted: Aug 2, 197

Enacted: Aug 2, 1977 Construction Date:

1910 Q Street APN: 007-0314-006 Ord. No. 82-046 Enacted: Jun 15, 1982

Construction Date: 1914-1915

Historic Name: California Expert Cleaners

2307 Q Street APN: 007-0325-019 Ord. No. 3911-Enacted: Aug 2, 1977 Construction Date: 1895

OFFICIAL LISTING OF LANDMARKS AND HISTORICAL DISTRICTS

WITHIN THE CITY OF SACRAMENTO

(Pursuant to Chapter 17.134 of the Sacramento City Code)

2515 Q Street APN: 007-0333-019 Ord. No. 3911 Enacted: Aug 2, 1977

Enacted: Aug 2, 1977 Construction Date: 1910

2527 Q Street APN: 007-0333-016 Ord. No. 3911 Enacted: Aug 2, 1977 Construction Date: c. 1910

2531 Q Street APN: 007-0333-015 Ord. No. 3911 Enacted: Aug 2, 1977 Construction Date: c. 1910

3030 Q Street & 1700 Alhambra Avenue

APN: 007-0352-006 Ord. No. 82-046 Enacted: Jun 15, 1982 Construction Date: 1924

Historic Name: Glenn Dairy Company

"R" Street:

1026 R Street & 1801 11th Street

APN: 009-0075-001 Ord. No. 82-046 Enacted Jun 15, 1982 Construction Date 1907-1908

1409-1413 R Street APN: 006-0287-017 Ord. No. 82-046 Enacted: Jun 15, 1982 Construction Date: 1913-1914

Historic Name: Perfection Bread Company

"S" Street:

412 S Street

APN: 009-0054-005 Ord. No. 3911 Enacted: Aug 2, 1977 Construction Date: 1911 414 S Street

APN: 009-0054-006 Ord. No. 3911 Enacted: Aug 2, 1977

Construction Date: 1911

506 S Street APN: 009-0056-005 Ord. No. 3911 Enacted: Aug 2, 1977

Construction Date: 1910-1915

723 S Street APN: 009-0063-016

Ord. No. 82-046 Enacted: Jun 15, 1982 Construction Date: 1913 Historic Name: PG&E Offices

730 S Street

APN: 009-0064-002 Ord. No. 82-046 Enacted: Jun 15, 1982 Construction Date: 1924

Historic Name: Holy Angel Cathedral School

1022 S Street APN: 009-0074-008 Ord. No. 81-117 Enacted: Dec 22, 1981 Construction Date:

1201 S Street & 1831 12th Street

APN: 009-0081-014 Ord. No. 82-046 Enacted: Jun 15, 1982 Construction Date: 1910

Historic Name: St. Elizabeth's Church

1730 S Street APN: 009-0096-009 Ord. No. 82-046 Enacted: Jun 15, 1982

Construction Date: 1904-1907

2601-2603 S Street APN: 010-0045-017 Ord. No. 3911 Enacted: Aug 2, 1977 Construction Date: 1880

OFFICIAL LISTING OF LANDMARKS AND HISTORICAL DISTRICTS

WITHIN THE CITY OF SACRAMENTO

(Pursuant to Chapter 17.134 of the Sacramento City Code)

2812 S Street APN: 010-0054-007 Ord. No. 3911 Enacted: Aug 2, 1977

Construction Date: Unknown

"T" Street:

324 T Street

APN: 009-0111-006 Ord. No. 3911 Enacted: Aug 2, 1977

Enacted: Aug 2, 19// Construction Date: c. 1875

408 T Street

APN: 009-0113-016 Ord. No. 3911 Enacted: Aug 2, 1977

Construction Date: Unknown

DEMOLISHED

415 T Street

APN: 009-0054-018 Ord. No. 3911 Enacted: Aug 2, 1977 Construction Date: 1895

419 T Street

APN: 009-0054-017 Ord. No. 3911 Enacted: Aug 2, 1977 Construction Date: 1905

421-423 T Street APN: 009-0054-016 Ord. No. 3911

Enacted: Aug 2, 1977

Construction Date: c. 1905-1910

425-427 T Street APN: 009-0054-015 Ord. No. 3911 Enacted: Aug 2, 1977

Construction Date: c. 1905

430 T Street

APN: 009-0113-029 Ord. No. 3911 Enacted: Aug 2, 1977

Construction Date: c. 1910-1915 Historic Name: Potter House 504 T Street

APN: 009-0115-004 Ord. No. 3911 Enacted: Aug 2, 1977

Construction Date: 1895-1900

601 T Street APN: 009-0062-021 Ord. No. 82-046 Enacted: Jun 15, 1982 Construction Date: 1912

Historic Name: Ms Rebecca Baker-Fruit and

Confectionery

800 T Street

APN: 009-0122-002 Ord. No. 3911 Enacted: Aug 2, 1977 Construction Date: 1905

912 T Street

APN: 009-0131-008 Ord. No. 3911 Enacted: Aug 2, 1977 Construction Date: c. 1895

922-924 T Street APN: 009-0131-011 Ord. No. 3911 Enacted: Aug 2, 1977 Construction Date: c. 1890

1102 T Street & 2013-2015 11th Street

APN: 009-0135-023 Ord. No. 3911 Enacted: Aug 2, 1977 Construction Date: 1902

1130 T Street APN: 009-0135-026 Ord. No. 3911 Enacted: Aug 2, 1977

Construction Date: 1905-1910

1616 T Street APN: 009-0153-005 Ord. No. 3911 Enacted: Aug 2, 1977 Construction Date: 1912

OFFICIAL LISTING OF LANDMARKS AND HISTORICAL DISTRICTS

WITHIN THE CITY OF SACRAMENTO (Pursuant to Chapter 17.134 of the Sacramento City Code)

1716 T Street APN:009-0155-007 Ord. No. 3911 Enacted: Aug 2, 1977

Enacted: Aug 2, 1977 Construction Date:

1814 T Street APN: 010-0091-004 Ord. No. 3911 Enacted: Aug 2, 1977

Construction Date: c. 1900

1822 T Street APN: 010-0091-006 Ord. No. 3911 Enacted: Aug 2, 1977

Construction Date: c. 1895-1900

1831 T Street APN: 010-0022-014 Ord. No. 3911 Enacted: Aug 2, 1977

Construction Date: c. 1895-1900

2120 T Street

APN: 010-0101-0105 Ord. No. 3911 Enacted: Aug 2, 1977 Construction Date: 1909

2131 T Street APN: 010-0032-012 Ord. No. 3911 Enacted: Aug 2, 1977 Construction Date: c. 1900 ALSO KNOWN AS 1930 22nd ST

2200 T Street APN: 010-0103-003 Ord. No. 3911 Enacted: Aug 2, 1977

Construction Date: 1910

2620 T Street APN: 010-0115-008 Ord. No. 82-046 Enacted: Jun 15, 1982 Construction Date: 1907-1908

Historic Name: Louis Huber-Retail Grocer

3030 T Street APN: 010-0131-008 Ord. No. 2002-032 Enacted: October 3, 2002

Construction Date: 1936 Historic Name: Richfield Gas Station

"U" Street:

122 U Street APN: 009-0102-012 Ord. No. 83-115 Enacted: Sep 22, 1983

Construction Date: 1908

Historic Name: Pumping Station No. 1

321 U Street APN: 009-0111-014 Ord. No. 3911 Enacted: Aug 2, 1977

Construction Date: c. 1890-1895

519-521 U Street APN: 009-0115-016 Ord. No. 3911 Enacted: Aug 2, 1977 Construction Date: c. 1875

909 U Street APN: 009-0131-024 Ord. No. 3911 Enacted: Aug 2, 1977 Construction Date: 1908

1111 U Street APN: 009-0135-018 Ord. No. 3911 Enacted: Aug 2, 1977 Construction Date: c. 1890

1117 U Street APN: 009-0135-016 Ord. No. 3911 Enacted: Aug 2, 1977

Construction Date: c. 1910-1915

1504 U Street APN: 009-0152-004 Ord. No. 3911 Enacted: Aug 2, 1977 Construction Date: c. 1870

OFFICIAL LISTING OF LANDMARKS AND HISTORICAL DISTRICTS WITHIN THE CITY OF SACRAMENTO

(Pursuant to Chapter 17.134 of the Sacramento City Code)

1505 U Street APN: 009-0151-016 Ord. No. 3911 Enacted: Aug 2, 1977

Construction Date: c. 1880-1885

1721 U Street APN: 009-0155-017 Ord. No. 3911 Enacted: Aug 2, 1977 Construction Date: c. 1895

1731 U Street APN: 009-0155-014 Ord. No. 3911 Enacted: Aug 2, 1977 Construction Date: c. 1895

1808 U Street APN: 010-0092-003 Ord. No. 3911 Enacted: Aug 2, 1977 Construction Date: c. 1894

2110 U Street & 2115 21st Street

APN: 010-0102-010 Ord. No. 3911 Enacted: Aug 2, 1977 Construction Date: c. 1883

2131 U Street APN: 010-0101-011 Ord. No. 3911 Enacted: Aug 2, 1977

Construction Date: c. 1910-1915

2211 U Street APN: 010-0103-017 Ord. No. 3911 Enacted: Aug 2, 1977 Construction Date: 1910

2514 U Street APN: 010-0114-006 Ord. No. 3911 Enacted: Aug 2, 1977 Construction Date: c. 1915

"V" Street:

317 V Street APN: 009-0112-017 Ord. No. 3911 Enacted: Aug 2, 1977 Construction Date: Unknown

DEMOLISHED

MOVED TO 2014 6th STREET

909 V Street & 915 V Street APN: 009-0132-018

Ord. No. 3911 Enacted: Aug 2, 1977 Construction Date: c. 1894

1112-1114 V Street APN: 009-0196-006 Ord. No. 3911 Enacted: Aug 2, 1977

Construction Date: c. 1905-1910

1120 V Street APN: 009-0196-008 Ord. No. 3911 Enacted: Aug 2, 1977 Construction Date: c. 1880

2120 V Street APN: 010-0166-028 Ord. No. 3911 Enacted: Aug 2, 1977 Construction Date: 1915

2126-2128 V Street APN: 010-0166-029 Ord. No. 3911 Enacted: Aug 2, 1977 Construction Date: 1915

2600 & 2620 V Street APN: 010-0176-026 Ord. No. 82-046 Enacted: Jun 15, 1982 Construction Date: 1921

Historic Name: Newton Booth School

OFFICIAL LISTING OF LANDMARKS AND HISTORICAL DISTRICTS WITHIN THE CITY OF SACRAMENTO

(Pursuant to Chapter 17.134 of the Sacramento City Code)

NUMBERED STREETS:

2nd Street:

1801 2nd Street APN: 009-0043-003 Ord. No. 82-046 Enacted: Jun 15, 1982 Construction Date: 1912

Historic Name: Thomson-Diggs Company

4th Street:

1000 & 1006 4th Street APN: 006-0087-047 Ord. No. 83-115 Enacted: Sep 28, 1983 Construction Date: 1914

Historic Name: California Fruit Building

1906-1908 4th Street & 330 S Street

APN: 009-0052-031 Ord. No. 82-046 Enacted: Jun 15, 1982 Construction Date: 1898

1919 4th Street APN: 009-0054-022 Ord. No. 3911 Enacted: Aug 2, 1977

Construction Date: 1890-1895

DEMOLISHED

1922 4th Street APN: 009-0052-016 Ord. No. 3911 Enacted: Aug 2, 1977

Construction Date: Unknown

1930 4th Street APN: 009-0052-018 Ord. No. 3911 Enacted: Aug 2, 1977

Construction Date: 1894

2024 4th Street APN: 009-0111-012 Ord. No. 3911 Enacted: Aug 2, 1977 Construction Date: Unknown

DEMOLISHED

2030 4th Street APN: 009-0111-013 Ord. No. 3911

Enacted: Aug 2, 1977

Construction Date: c. 1895-1900

5th Street:

1919 5th Street APN: 009-0056-023 Ord. No. 3911

Enacted: Aug 2, 1977 Construction Date: c. 1890

6th Street:

731 6th Street APN: 002-0141-006 Ord. No. 82-046 Enacted: Jun 15, 1982 Construction Date: 1895

Historic Name: SMUD Station A

813 6th Street APN: 006-0031-005 Ord. No. 83-115 Enacted: Sep 28, 1983 Construction Date: 1916 Historic Name: Hall of Justice

2014 6TH STREET APN: 009-0112-017 Ord. No. 3911 Enacted: Aug 2, 1977 Construction Date: Unknown

DEMOLISHED

MOVED TO FROM 317 V Street

2104 6th Street APN: 009-0116-023 Ord. No. 3911 Enacted: Aug 2, 1977 Construction Date: c. 1885

7th Street:

523-525 7th Street APN: 002-0102-018 Ord. No. 82-029 Enacted: Apr 27, 1982 Construction Date: 1850

OFFICIAL LISTING OF LANDMARKS AND HISTORICAL DISTRICTS

WITHIN THE CITY OF SACRAMENTO

(Pursuant to Chapter 17.134 of the Sacramento City Code)

923 7th Street APN: 006-0034-017 Ord. No. 82-046 Enacted: Jun 15, 1982

Construction Date: c. 1857-1858

Historic Name: John Arnold and Company

Grocery

1009-1011 7th Street APN: 006-0094-002 Ord. No. 82-046 Enacted: Jun 15, 1982 Construction Date: c. 1868 Historic Name: Pioneer House

1015 7th Street APN: 006-0094-001 Ord. No. 82-046 Enacted: Jun 15, 1982 Construction Date: 1921

Historic Name: Merchants National Bank

1122-1126 & 1128 7th Street

APN: 006-0091-024 Ord. No. 82-046 Enacted: Jun 15, 1982

Construction Date: 1910-1911 Historic Name: Hotel Clayton

1909 7th Street APN: 009-0064-001 Ord. No. 82-046 Enacted: Jun 15, 1982 Construction Date: 1920

Historic Name: Grace Day Center

8th Street:

400 8th Street APN: 002-0105-002 Ord. No. 82-029 Enacted: Apr 27, 1982

Construction Date: c. 1902-1903

406 8th Street APN: 002-0105-003 Ord. No. 82-029 Enacted: Apr 27, 1982

Construction Date: c. 1902-1903

510-512 8th Street APN: 002-0102-022 Ord. No. 82-029 Enacted: Apr 27, 1982

Construction Date: c. 1876-1881

515 8th Street APN: 002-0104-001 Ord. No. 82-029 Enacted: Apr 27, 1982 Construction Date: 1896

517 8th Street APN: 002-0104-022 Ord. No. 82-029 Enacted: Apr 27, 1982 Construction Date: 1894

1109 8th Street APN: 006-0098-022 Ord. No. 82-046 Enacted: Jun 15, 1982 Construction Date: 1887

Historic Name: Lucas Tamale Parlor

1117-1123 8th Street & 809 L Street

APN: 006-0098-021 Ord. No. 82-046 Enacted: Jun 15, 1982

Construction Date: American Cash Apartments

1715 8th ST APN: 006-0175-021 Ord. No. 3911 Enacted: Aug 2, 1977

Construction Date: c. 1870

MOVED TO 1725 Capitol Avenue

9th Street:

511 9th Street APN: 006-0053-020 Ord. No. 3911 Enacted: Aug. 2, 1977

Construction Date: c. 1891-1900 Moved From 817 13th Street

515 9th Street APN: 002-0112-001 Ord. No. 82-029 Enacted: Apr 27, 1982

OFFICIAL LISTING OF LANDMARKS AND HISTORICAL DISTRICTS

WITHIN THE CITY OF SACRAMENTO

(Pursuant to Chapter 17.134 of the Sacramento City Code)

Construction Date: c. 1911-1912

922 9th Street APN: 006-0036-031 Ord. No. 82-046 Enacted: Jun 15, 1982 Construction Date: Unknown

DEMOLISHED

1013 & 1015 9th Street APN: 006-0101-001 Ord. No. 82-046 Enacted: Jun 15, 1982

Construction Date: 1878-1879

Historic Name: The People's Acceptance

Building

1017-1031 9th Street APN: 006-0101-021 Ord. No. 82-046 Enacted: Jun 15, 1982 Construction Date: 1870

Historic Name: I.O.O.F Temple

1107 9th Street APN: 006-0102-001 Ord. No. 82-046 Enacted: Jun 15, 1982 Construction Date: 1911

Historic Name: Forum Building

1117-1131 9th Street APN: 006-0102-016 Ord. No. 82-046 Enacted: Jun 15, 1982 Construction Date: 1912-1913 Historic Name: Siller Building

1125 9th Street APN: 006-0102-016 Ord. No. 82-046 Enacted: Jun 15, 1982 Construction Date: Unknown

1127 & 1129 9th Street APN: 006-0102-016 Ord. No. 82-046 Enacted: Jun 15, 1982 Construction Date: 1911 1129 & 1127 9th Street APN: 006-0102-016 Ord. No. 82-046 Enacted: Jun 15, 1982 Construction Date: 1912 Historic Name: Seadler & Hoen

1131 9th Street APN: 006-0102-016 Ord. No. 82-046 Enacted: Jun 15, 1982 Construction Date:

1220 9th Street APN: 006-0155-012 Ord. No. 82-046 Enacted: Jun 15, 1982 Construction Date: 1930

2014 9th Street APN:009-0122-013 Ord. No. 82-046 Enacted: Jun 15, 1982 Construction Date: 1911

Historic Name: Sacramento Fire Department

House #4

2016 9th Street APN: 009-0122-014 Ord. No. 3911 Enacted: Aug 2, 1977

Construction Date: c. 1895-1900

2019-2023 9th Street APN: 009-0131-027 Ord. No. 3911 Enacted: Aug 2, 1977

Construction Date: c. 1900-1905

2117 9th Street APN: 009-0132-022 Ord. No. 3911 Enacted: Aug 2, 1977 Construction Date: Unknown

DEMOLISHED

2128-2132 9th Street APN: 009-0123-015 Ord. No. 3911 Enacted: Aug 2, 1977

Construction Date: c. 1910-1915

OFFICIAL LISTING OF LANDMARKS AND HISTORICAL DISTRICTS

WITHIN THE CITY OF SACRAMENTO

(Pursuant to Chapter 17.134 of the Sacramento City Code)

10th Street:

508 10th Street APN: 002-0112-011 Ord. No. 82-029 Enacted: Apr 27, 1982

Construction Date: c. 1880-1885

512-514 10th Street APN: 002-0112-012 Ord. No. 82-029 Enacted: Apr 27, 1982 Construction Date: Unknown

516 10th Street APN: 002-0112-013

Ord. No. 3911 Enacted: Aug 2, 1977

Construction Date: Unknown Historic Name: Wilder Home MOVED FROM 2625 I ST

530 10th Street APN: 002-0112-016 Ord. No. 82-077 Enacted: Sep 21, 1982

Construction Date: 1901-1902

601 10th Street APN: 002-0155-032 Ord. No. 82-029 Enacted: Apr 27, 1982 Construction Date: 1905

604 10th Street APN: 002-0151-011 Ord. No. 82-029 Enacted: Apr 27, 1982 Construction Date: Unknown

608-610 10th Street APN: 002-0151-012 Ord. No. 82-029 Enacted: Apr 27, 1982 Construction Date: c. 1872 Historic Name: Kuchler Row 612-614 & 616 10th Street APN: 002-0151-012 Ord. No. 82-029 Enacted: Apr 27, 1982 Construction Date: c. 1872 Historic Name: Kuchler Row

1010-1012 10th Street APN: 006-0101-013 Ord. No. 82-046 Enacted: Jun 15, 1982

Construction Date: 1912-1913

Historic Name: Ms. Dora Werner-Hair Dresser

1011 10th Street APN: 006-0103-020 Ord. No. 82-046 Enacted: Jun 15, 1982 Construction Date: 1938

Historic Name: American Trust Company

1016-1020 10th Street APN: 006-0101-015 Ord. No. 82-046 Enacted: Jun 15, 1982 Construction Date: 1925

Historic Name: Hart Brothers Cafeteria

1017 10th Street APN: 006-0103-021 Ord. No. 82-046 Enacted: Jun 15, 1982

Construction Date: 1911-1912

1019-1021 10th Street APN: 006-0103-021 Ord. No. 82-046 Enacted: Jun 15, 1982 Construction Date: 1909-1910

Historic Name: Sacramento Glass and Crockery

Company

1400 10th Street APN: 006-0211-002 Ord. No. 82-046 Enacted: Jun 15, 1982 Construction Date: 1932

Historic Name: California Fruit Exchange

Company

OFFICIAL LISTING OF LANDMARKS AND HISTORICAL DISTRICTS

WITHIN THE CITY OF SACRAMENTO

(Pursuant to Chapter 17.134 of the Sacramento City Code)

1713-1715 10th Street APN: 006-0274-001 Ord. No. 82-046 Enacted: Jun 15, 1982 Construction Date: 1911

Historic Name: M.D. Gillmore Meat Market/H.B. Miller Company

1901 & 1903 10th Street APN: 009-0074-004 Ord. No. 82-046 Enacted: Jun 15, 1982

Construction Date: c. 1894-1895

Historic Name: Thomas Ryan Groceries and

Saloon/Old Ironsides

1905 & 1907 10th Street APN: 009-0074-003 Ord. No. 3911 Enacted: Aug 2, 1977 Construction Date: 1905

1911 10th Street APN: 009-0074-002 Ord. No. 3911

Enacted: Aug 2, 1977 Construction Date: 1907

1913 10th Street APN: 009-0074-005 Ord. No. 3911 Enacted: Aug 2, 1977 Construction Date: 1895

2016 10th Street APN: 009-0131-016 Ord. No. 3911 Enacted: Aug 2, 1977

Construction Date: c. 1900-1905

2112-2114 10th Street APN: 009-0132-012 Ord. No. 3911 Enacted: Aug 2, 1977 Construction Date: 1889

2200 10th Street APN: 009-0197-014 Ord. No. 3911 Enacted: Aug 2, 1977 Construction Date: c. 1888

11th Street:

303 11th Street APN: 002-0075-005 Ord. No. 82-029 Enacted: Apr 27, 1982 Construction Date: Unknown

DEMOLISHED

305 11th Street APN: 002-0075-004 Ord. No. 82-029 Enacted: Apr 27, 1982 Construction Date: Unknown

DEMOLISHED

307 11th Street APN: 002-0075-003 Ord. No. 82-029 Enacted: Apr 27, 1982 Construction Date: Unknown

DEMOLISHED

317 11th Street APN: 002-0075-023 Ord. No. 82-029 Enacted: Apr 27, 1982 Construction Date: Unknown

DEMOLISHED

405 11th Street APN: 002-0115-004 Ord. No. 82-029 Enacted: Apr 27, 1982

Construction Date: 1896-1897

409 11th Street APN: 002-0115-003 Ord. No. 82-029 Enacted: Apr 27, 1982 Construction Date: 1896-1897

411 11th Street APN: 002-0115-002 Ord. No. 82-029 Enacted: Apr 27, 1982 Construction Date: 1896-1897

OFFICIAL LISTING OF LANDMARKS AND HISTORICAL DISTRICTS

WITHIN THE CITY OF SACRAMENTO (Pursuant to Chapter 17.134 of the Sacramento City Code)

415 11th Street APN: 002-0115-007 Ord. No. 82-029 Enacted: Apr 27, 1982

Construction Date: 1896-1897

511 11th Street APN: 002-0116-002 Ord. No. 82-029 Enacted: Apr 27, 1982

Construction Date: 1890-1895

517 11th Street APN: 002-0116-048 Ord. No. 82-029 Enacted: Apr 27, 1982 Construction Date: c. 1895

614 11th Street APN: 002-0155-039 Ord. No. 82-029 Enacted: Apr 27, 1982 Construction Date: c. 1895

719 11th Street APN: 002-0156-019 Ord. No. 3911 Enacted: Aug 2, 1977 Construction Date: c. 1870

915 11th Street APN: 006-0047-001 Ord. No. 3911 Enacted: Aug 2, 1977 Construction Date: 1878

921 11th Street

APN: 006-0047-011/006-0047-012

Ord. No. 82-046 Enacted: Jun 15, 1982 Construction Date: 1926 Historic Name: Elks Building

1017-1025 11th Street

APN: 006-0105-011/006-0105-012

Ord. No. 82-046 Enacted: Jun 15, 1982 Construction Date: 1887

Historic Name: Cathedral of the Blessed

Sacrament

1020 11th Street & 1029-1031 K Street

APN: 006-0103-010 Ord. No. 82-046 Enacted: Jun 15, 1982 Construction Date: 1910-1911

Historic Name: Mohr and Yoerk Realty Co.

1106 11th Street APN: 006-0104-005 Ord. No. 82-046 Enacted: Jun 15, 1982

Construction Date: 1911-1912 Historic Name: Hotel Regis

1110 11th Street APN: 006-0104-006 Ord. No. 82-046 Enacted: Jun 15, 1982

Construction Date: 1913-1914 Historic Name: Howe Apartments

1127-1131 11th Street APN: 006-0106-006 Ord. No. 82-046 Enacted: Jun 15, 1982 Construction Date: 1928

Historic Name: Sacramento Medical Dental

Building

1800 11th Street & 1026 R Street

APN: 009-0073-004 Ord. No. 82-046 Enacted: Jun 15, 1982 Construction Date: 1919-1920

Historic Name: Sacramento Granite and Marble

Works

1801 11th Street & 1026 R Street

APN: 009-0075-001 Ord. No. 82-046 Enacted: Jun 15, 1982

Construction Date: 1907-1908

1901-1903 11th Street

APN: 009-0076-004/009-0076-003

Ord. No. 3911 Enacted: Aug 2, 1977

Construction Date: c. 1900-1905

OFFICIAL LISTING OF LANDMARKS AND HISTORICAL DISTRICTS

WITHIN THE CITY OF SACRAMENTO

(Pursuant to Chapter 17.134 of the Sacramento City Code)

1906 11th Street APN: 009-0074-009 Ord. No. 3911

Enacted: Aug 2, 1977 Construction Date: c. 1890

1909-1911 11th Street APN: 009-0076-002 Ord. No. 3911 Enacted: Aug 2, 1977

Construction Date: c. 1900

1910-1912 11th Street APN: 009-0074-024 Ord. No. 3911 Enacted: Aug 2, 1977 Construction Date: 1895

1914 11th Street APN: 009-0074-025 Ord. No. 3911 Enacted: Aug 2, 1977 Construction Date: c. 1890

1926 11th Street APN: 009-0074-013 Ord. No. 3911

Enacted: Aug 2, 1977 Construction Date: 1901

1930 11th Street APN: 009-0074-014 Ord. No. 3911 Enacted: Aug 2, 1977

Construction Date: 1895-1900

2000 11th Street APN: 009-0133-009 Ord. No. 3911 Enacted: Aug 2, 1977 Construction Date: c. 1900

2004 11th Street APN: 009-0133-010 Ord. No. 3911 Enacted: Aug 2, 1977 Construction Date: c. 1900 2006 11th Street APN: 009-0133-011 Ord. No. 3911 Enacted: Aug 2, 1977 Construction Date: c. 1900

2010-2012 11th Street APN: 009-0133-012 Ord. No. 3911 Enacted: Aug 2, 1977 Construction Date: 1900

2013-2015 11th Street & 1102 T Street

APN: 009-0135-023 Ord. No. 3911 Enacted: Aug 2, 1977 Construction Date: 1902

12th Street:

404-408 12th Street APN: 002-0115-011 Ord. No. 82-046 Enacted: Jun 15, 1982

Construction Date: c. 1910-1911

516-520 12th Street APN: 002-0116-058 Ord. No. 82-046 Enacted: Jun 15, 1982 Construction Date: Unknown

DEMOLISHED

517 12th Street APN: 002-0122-025 Ord. No. 82-046 Enacted: Jun 15, 1982 Construction Date: 1896-1897

Historic Name: Central California Electric

Company

528-530 12th Street APN: 002-0116-011 Ord. No. 82-046 Enacted: Jun 15, 1982

Construction Date: 1892-1893

Historic Name: Fred Mason-Shirt Store and

Factory/Fred Kalliker-Druggist

OFFICIAL LISTING OF LANDMARKS AND HISTORICAL DISTRICTS

WITHIN THE CITY OF SACRAMENTO (Pursuant to Chapter 17.134 of the Sacramento City Code)

619 12th Street APN: 002-0161-020 Ord. No. 82-029 Enacted: Apr 27, 1982 Construction Date: c. 1897

710-714 12th Street APN: 002-0156-012 Ord. No. 82-046 Enacted: Jun 15, 1982 Construction Date: Unknown

816 12th Street APN: 006-0046-001 Ord. No. 82-046 Enacted: Jun 15, 1982 Construction Date: 1914 Historic Name: Jim Denny's

1011-1013 12th Street APN: 006-0111-001 Ord. No. 82-046 Enacted: Jun 15, 1982 Construction Date: 1923-1924

Historic Name: W.D. Fuller and Company

1111 12th Street & 1130 K Street

APN: 006-0106-004 Ord. No. 82-046 Enacted: Jun 15, 1982 Construction Date: 1923-1924

Historic Name: Weinstock, Lubin, and Company

1711 12th Street APN: 006-0282-002 Ord. No. 3911 Enacted: Aug 2, 1977

Construction Date: c. 1895-1900

2015 12th Street APN: 009-0141-001 Ord. No. 3911 Enacted: Aug 2, 1977

Construction Date: c.1895-1900

2127 12th Street APN: 009-0142-022 Ord. No. 3911 Enacted: Aug 2, 1977 Construction Date: c. 1860 13th Street:

220 13th Street APN: 002-0081-007 Ord. No. 3911 Enacted: Aug 2, 1977 Construction Date: Unknown

230 13th Street APN: 002-0081-009 Ord. No. 3911

Enacted: Aug 2, 1977 Construction Date: Unknown

DEMOLISHED

317 13th Street APN: 002-0084-012 Ord. No. 3911 Enacted: Aug 2, 1977 Construction Date: 1886 MOVED FROM 1605 O ST

401 13th Street APN: 002-0123-004 Ord. No. 3911 Enacted: Aug 2, 1977 Construction Date: c. 1890

409 13th Street APN: 002-0123-002 Ord. No. 3911 Enacted: Aug 2, 1977

Construction Date: c. 1880-1890

411 & 413 13th Street APN: 002-0123-001 Ord. No. 3911 Enacted: Aug 2, 1977 Construction Date: 1894

423 13th Street APN: 002-0123-018 Ord. No. 3911 Enacted: Aug 2, 1977

Construction Date: c. 1910-1915

501 13th Street APN: 002-0124-004 Ord. No. 3911 Enacted: Aug 2, 1977

Construction Date: c. 1890-1895

OFFICIAL LISTING OF LANDMARKS AND HISTORICAL DISTRICTS WITHIN THE CITY OF SACRAMENTO

(Pursuant to Chapter 17.134 of the Sacramento City Code)

507 13th Street APN: 002-0124-03 Ord. No. 3911 Enacted: Aug 2, 1977

Construction Date: c. 1890-1895

511 13th Street APN: 002-0124-002 Ord. No. 3911 Enacted: Aug 2, 1977 Construction Date: c. 1887

515 13th Street APN: 002-0124-001 Ord. No. 3911 Enacted: Aug 2, 1977 Construction Date: c. 1885

611 13th Street APN: 002-0163-002 Ord. No. 3911 Enacted: Aug 2, 1977

Construction Date: c. 1895-1890

615 13th Street APN: 002-0163-001 Ord. No. 3911 Enacted: Aug 2, 1977 Construction Date: Unknown

717 13th Street APN: 002-0164-016 Ord. No. 3911 Enacted: Aug 2, 1977

Construction Date: c. 1895-1900

817 13th Street APN: 006-0053-020 Ord. No. 3911 Enacted: Aug 2, 1977

Construction Date: c. 1891-1900

MOVED TO 511 9th ST

1621 13th Street APN: 006-0284-023 Ord. No. 3911 Enacted: Aug 2, 1977

Construction Date: c. 1880-1885

1712 13th Street APN: 006-0282-016 Ord. No. 3911 Enacted: Aug 2, 1977

Construction Date: c. 1885-1890

14th Street:

315 14th Street APN: 002-0086-001 Ord. No. 3911 Enacted: Aug 2, 1977 Construction Date: c. 1881

317 14th Street APN: 002-0086-024 Ord. No. 3911 Enacted: Aug 2, 1977

Construction Date: c. 1890-1895

319 14th Street APN: 002-0086-023 Ord. No. 3911 Enacted: Aug 2, 1977

Construction Date: c. 1890-1895

321 14th Street APN: 002-0086-022 Ord. No. 3911 Enacted: Aug 2, 1977

Construction Date: c. 1890-1895

424 14th Street APN: 002-0123-011 Ord. No. 3911 Enacted: Aug 2, 1977 Construction Date: c. 1890

425-427 14th Street APN: 002-0125-027 Ord. No. 3911 Enacted: Aug 2, 1977 Construction Date: Unknown

524 14th Street APN: 002-0124-014 Ord. No. 3911 Enacted: Aug 2, 1977

Construction Date: c. 1880-1885

OFFICIAL LISTING OF LANDMARKS AND HISTORICAL DISTRICTS

WITHIN THE CITY OF SACRAMENTO

(Pursuant to Chapter 17.134 of the Sacramento City Code)

610 14th Street APN: 002-0163-014 Ord. No. 3911 Enacted: Aug 2, 1977

Construction Date: Unknown MOVED FROM 1232 H ST

613 14th Street APN: 002-0165-001 Ord. No. 3911 Enacted: Aug 2, 1977 Construction Date: c. 1885

617 14th Street APN: 002-0165-023 Ord. No. 3911 Enacted: Aug 2, 1977 Construction Date: c. 1895

621 14th Street APN: 002-0165-022 Ord. No. 3911 Enacted: Aug 2, 1977

Construction Date: c. 1860-1865

819-827 14th Street APN: 006-0055-009 Ord. No. 3911 Enacted: Aug 2, 1977

Construction Date: c. 1900-1905

1017 14th Street APN: 006-0115-015 Ord. No. 3911 Enacted: Aug 2, 1977

Construction Date: Unknown

Historic Name: Merrium Apartments

DEMOLISHED

1712 14th Street APN: 006-0285-013 Ord. No. 3911 Enacted: Aug 2, 1977 Construction Date: c. 1890

1714 14th Street APN: 006-0285-014 Ord. No. 3911 Enacted: Aug 2, 1977 Construction Date: c. 1890 15th Street:

316 & 318 15th Street APN: 002-0086-013 Ord. No. 3911 Enacted: Aug 2, 1977 Construction Date: c. 1885

325 15th Street APN: 002-0092-020 Ord. No. 3911 Enacted: Aug 2, 1977 Construction Date: c. 1891

414 15th Street APN: 002-0125-016 Ord. No. 3911 Enacted: Aug 2, 1977 Construction Date: 1901

501 15th Street APN: 002-0132-003 Ord. No. 3911 Enacted: Aug 2, 1977 Construction Date: Unknown DESTROYED BY FIRE

509-511 15th Street APN: 002-0132-002 Ord. No. 3911 Enacted: Aug 2, 1977 Construction Date: c. 1897

514 15th Street APN: 002-0126-009 Ord. No. 3911 Enacted: Aug 2, 1977 Construction Date: c. 1890

515 15th Street APN: 002-0132-001 Ord. No. 3911 Enacted: Aug 2, 1977 Construction Date: c. 1890

516 15th Street APN: 002-0126-010 Ord. No. 3911 Enacted: Aug 2, 1977 Construction Date: c. 1885

OFFICIAL LISTING OF LANDMARKS AND HISTORICAL DISTRICTS

WITHIN THE CITY OF SACRAMENTO

(Pursuant to Chapter 17.134 of the Sacramento City Code)

519 15th Street APN: 002-0132-024 Ord. No. 3911 Enacted: Aug 2, 1977

Construction Date: c. 1900-1905

521-523 15th Street APN: 002-0132-023 Ord. No. 3911 Enacted: Aug 2, 1977 Construction Date: c. 1896

522 15th Street APN: 002-0126-011 Ord. No. 3911 Enacted: Aug 2, 1977

Construction Date: c. 1875-1880

528-530 15th Street APN: 002-0126-012 Ord. No. 3911 Enacted: Aug 2, 1977

Construction Date: c. 1895-1900

612 15th Street APN: 002-0165-011 Ord. No. 3911 Enacted: Aug 2, 1977

Construction Date: Unknown

629 15th Street APN: 002-0171-019 Ord. No. 3911 Enacted: Aug 2, 1977 Construction Date: 1861

1001-1005 15th Street APN: 006-0121-018 Ord. No. 3911 Enacted: Aug 2, 1977 Construction Date: 1915

1012 15th Street

APN: 006-0115-006/006-0115-007

Ord. No. 82-046 Enacted: Jun 15, 1982 Construction Date: 1903

Historic Name: St. Paul's Episcopal Church

1015 15th Street APN: 006-0121-001 Ord. No. 82-046 Enacted: Jun 15, 1982 Construction Date: 1927-1928

Historic Name: A.C. Westerguard Auto Repair

1720 15th Street APN: 006-0287-012, 013 Ord. No. 2002-031 Enacted: Oct. 3, 2002

Enacted: Oct. 3, 2002 Construction Date: 1917

Historic Name: Wonder Bread Bakery

2031 15th Street APN: 009-0151-021 Ord. No. 3911 Enacted: Aug 2, 1977 Construction Date: 1912

16th Street:

316-318 16th Street APN: 002-0092-010 Ord. No. 82-046 Enacted: Jun 15, 1982 Construction Date: 1923

614 16th Street APN: 002-0171-009 Ord. No. 82-046 Enacted: Jun 15, 1982

Construction Date: 1926-1927

1315 16th Street APN: 006-0174-001 Ord. No. 3911 Enacted: Aug 2, 1977 Construction Date: Unknown MOVED TO 1329 Q ST

1412-1414 16th Street APN: 006-0231-009 Ord. No. 82-046 Enacted: Jun 15, 1982 Construction Date: 1930

1617 16th Street APN: 006-0293-024 Ord. No. 3911 Enacted: Aug 2, 1977

OFFICIAL LISTING OF LANDMARKS AND HISTORICAL DISTRICTS

WITHIN THE CITY OF SACRAMENTO

(Pursuant to Chapter 17.134 of the Sacramento City Code)

Construction Date: Unknown

1621 16th Street APN: 006-0293-028 Ord. No. 3911 Enacted: Aug 2, 1977

Construction Date: Unknown

DEMOLISHED

1700-1706 16th Street APN: 006-0292-009 Ord. No. 3911 Enacted: Aug 2, 1977 Construction Date: 1915

1925 & 1926-1930 16th Street

APN: 009-0092-014 Ord. No. 82-046 Enacted: Jun 15, 1982

Construction Date: 1925-1926

17th Street:

715 17th Street APN:002-0176-001 Ord. No. 3911 Enacted: Aug 2, 1977 Construction Date: 1909

815 17th Street APN: 006-0065-001 Ord. No. 3911 Enacted: Aug 2, 1977 Construction Date: 1910

1122 17th Street APN: 006-0124-006 Ord. No. 82-046 Enacted: Jun 15, 1982 Construction Date: 1932

Historic Name: Young Women's Christian

Association

1411 17th Street APN: 006-0235-026 Ord. No. 3911 Enacted: Aug 2, 1977 Construction Date: c. 1902

1511-1515 17th Street APN: 006-0236-001 Ord. No. 3911 Enacted: Aug 2, 1977 Construction Date: c. 1890

1519 17th Street APN: 006-0236-018 Ord. No. 3911 Enacted: Aug 2, 1977 Construction Date: c. 1890

1524-1528 17th Street APN: 006-0234-027 Ord. No. 3911 Enacted: Aug 2, 1977

Construction Date: c. 1905-1910

18th Street:

505 18th Street APN: 003-0122-003 Ord. No. 3911 Enacted: Aug 2, 1977 Construction Date: 1891

509 18th Street APN: 003-0122-002 Ord. No. 3911 Enacted: Aug 2, 1977 Construction Date: Unknown

617 18th Street APN: 003-0171-022 Ord. No. 3911 Enacted: Aug 2, 1977 Construction Date: 1898

621 18th Street APN: 003-0171-021 Ord. No. 3911 Enacted: Aug 2, 1977

Construction Date: c. 1895-1900

712 18th Street APN: 002-0176-011 Ord. No. 3911 Enacted: Aug 2, 1977

Construction Date: c. 1900-1905

714 18th Street APN: 002-0176-012 Ord. No. 3911 Enacted: Aug 2, 1977

Construction Date: c. 1900-1905

OFFICIAL LISTING OF LANDMARKS AND HISTORICAL DISTRICTS

WITHIN THE CITY OF SACRAMENTO

(Pursuant to Chapter 17.134 of the Sacramento City Code)

818 18th Street APN: 006-0065-010 Ord. No. 3911 Enacted: Aug 2, 1977

Enacted: Aug 2, 1977 Construction Date: c. 1905

820 18th Street APN: 006-0065-011 Ord. No. 3911 Enacted: Aug 2, 1977

Construction Date: 1905-1910

1310 18th Street APN: 006-0176-006 Ord. No. 3911 Enacted: Aug 2, 1977 Construction Date: c. 1890

1312 18th Street APN: 006-0176-006 Ord. No. 3911 Enacted: Aug 2, 1977

Construction Date: 1890

1314 18th Street APN: 006-0176-006 Ord. No. 3911 Enacted: Aug 2, 1977 Construction Date: c. 1890

1315 18th Street APN: 007-0142-001 Ord. No. 3911 Enacted: Aug 2, 1977

Construction Date: 1905-1910

1320 18th Street APN: 006-0176-008 Ord. No. 3911 Enacted: Aug 2, 1977

Construction Date: c. 1900-1905

1417 18th Street APN: 007-0241-023 Ord. No. 3911 Enacted: Aug 2, 1977 Construction Date: c. 1890 1419 18th Street APN: 007-0241-022 Ord. No. 3911 Enacted: Aug 2, 1977 Construction Date: c. 1890

1511 18th Street APN: 007-0242-002 Ord. No. 3911 Enacted: Aug 2, 1977 Construction Date: c. 1895

1513 18th Street APN: 007-0242-001 Ord. No. 3911 Enacted: Aug 2, 1977 Construction Date: c. 1880

1520 18th Street APN: 006-0236-010 Ord. No. 3911 Enacted: Aug 2, 1977 Construction Date: c. 1895

1630 18th Street APN: 006-0295-014 Ord. No. 82-046 Enacted: Jun 15, 1982 Construction Date: c. 1895

1707 18th Street & 1800 Q Street

APN: 007-0312-003 Ord. No. 82-046 Enacted: Jun 15, 1982

Construction Date: 1910-1911, 1926-1927

2017 18th Street APN: 010-0091-021 Ord. No. 3911 Enacted: Aug 2, 1977 Construction Date: c. 1902

19th Street:

509 19th Street APN: 003-0124-003 Ord. No. 3911 Enacted: Aug 2, 1977

Construction Date: c. 1905-1910

OFFICIAL LISTING OF LANDMARKS AND HISTORICAL DISTRICTS

WITHIN THE CITY OF SACRAMENTO (Pursuant to Chapter 17.134 of the Sacramento City Code)

517 19th Street APN: 003-0124-021 Ord. No. 3911 Enacted: Aug 2, 1977

Enacted: Aug 2, 1977 Construction Date: c. 1875

705-707 19th Street APN: 003-0174-003 Ord. No. 3911 Enacted: Aug 2, 1977 Construction Date: 1904

709-711 19th Street APN: 003-0174-002 Ord. No. 3911 Enacted: Aug 2, 1977 Construction Date: 1904

1215 19th Street APN: 007-0143-001 Ord. No. 83-115 Enacted: Sep 28, 1983 Construction Date: 1893

1219 19th Street APN: 007-0143-016 Ord. No. 3911 Enacted: Aug 2, 1977

Construction Date: 1900-1905

1312-1314 19th Street APN: 007-0142-013 Ord. No. 3911 Enacted: Aug 2, 1977

Construction Date: c. 1895-1900

1316-1318 19th Street APN: 007-0142-014 Ord. No. 3911 Enacted: Aug 2, 1977 Construction Date: 1900

1320 19th Street APN: 007-0142-015 Ord. No. 3911 Enacted: Aug 2, 1977 Construction Date: c. 1875 1510 19th Street APN: 007-0242-012 Ord. No. 3911 Enacted: Aug 2, 1977 Construction Date: c. 1890

1512 19th Street APN: 007-0242-013 Ord. No. 3911 Enacted: Aug 2, 1977 Construction Date: c. 1890

1514 19th Street APN: 007-0242-014 Ord. No. 3911 Enacted: Aug 2, 1977 Construction Date: c. 1890

1627 19th Street APN: 007-0313-014 Ord. No. 2001-025 Enacted Apr. 24, 2001 Construction Date: 1909 Historic Name: Traxler House MOVED TO 1817 26th ST IN 2002

1809 19th Street APN: 010-0023-014 Ord. No. 3911 Enacted: Aug 2, 1977 Construction Date: c. 1890

20th Street:

313 20th Street APN: 003-0075-001 Ord. No. 3911 Enacted: Aug 2, 1977

Construction Date: c. 1870-1880

321 20th Street APN: 003-0075-023 Ord. No. 3911 Enacted: Aug 2, 1977 Construction Date: c. 1890

417 20th Street APN:003-0125-024 Ord. No. 82-046 Enacted: Jun 15, 1982 Construction Date: c. 1925

OFFICIAL LISTING OF LANDMARKS AND HISTORICAL DISTRICTS

WITHIN THE CITY OF SACRAMENTO

(Pursuant to Chapter 17.134 of the Sacramento City Code)

Historic Name: Chemical Number 3

601-605 20th Street APN: 003-0175-003 Ord. No. 3911 Enacted: Aug 2, 1977 Construction Date: 1918

816 20th Street APN: 007-0013-008 Ord. No. 3911 Enacted: Aug 2, 1977

Construction Date: Unknown

DEMOLISHED

923 20th Street APN: 007-0016-016 Ord. No. 82-046 Enacted: Jun 15, 1982 Construction Date: 1926

Historic Name: Louis Hageman-Clothing

Cleaners

1015 20th Street APN: 007-0085-001 Ord. No. 82-046 Enacted: Jun 15, 1982

Construction Date: 1921-1922

Historic Name: Miller-Skelton Funeral Chapel

1320 20th Street APN: 007-0144-008 Ord. No. 3911 Enacted: Aug 2, 1977 Construction Date: 1888

1412 20th Street APN: 007-0243-011 Ord. No. 3911 Enacted: Aug 2, 1977 Construction Date: c. 1910

1415 20th Street APN: 007-0245-001 Ord. No. 3911 Enacted: Aug 2, 1977 Construction Date: c. 1950

1819 20th Street APN: 010-0025-018 Ord. No. 3911 Enacted: Aug 2, 1977 Construction Date: c. 1898 1823 20th Street APN: 010-0025-019 Ord. No. 3911

Enacted: Aug 2, 1977 Construction Date: c. 1898

21st Street:

401-403 21st Street APN: 003-0131-004 Ord. No. 3911 Enacted: Aug 2, 1977

Construction Date: Unknown

415 21st Street APN: 003-0131-001 Ord. No. 3911

Enacted: Aug 2, 1977

Construction Date: 1905-1910

501 21st Street APN: 003-0132-004 Ord. No. 3911 Enacted: Aug 2, 1977

Construction Date: c. 1905-1910

508-510 21st Street APN: 003-0126-011 Ord. No. 3911 Enacted: Aug 2, 1977 Construction Date: c. 1913

531 21st Street APN: 003-0132-019 Ord. No. 3911 Enacted: Aug 2, 1977

Construction Date: c. 1905-1910

608-610 21st Street APN: 003-0175-012 Ord. No. 3911 Enacted: Aug 2, 1977

Construction Date: 1905-1910

612 21st Street APN: 003-0175-013 Ord. No. 3911 Enacted: Aug 2, 1977

Construction Date: c. 1910-1915

OFFICIAL LISTING OF LANDMARKS AND HISTORICAL DISTRICTS WITHIN THE CITY OF SACRAMENTO

(Pursuant to Chapter 17.134 of the Sacramento City Code)

626 21st Street APN: 003-0175-015 Ord. No. 3911 Enacted: Aug 2, 1977

Construction Date: 1905-1910

715 21st Street APN: 003-0182-001 Ord. No. 3911 Enacted: Aug 2, 1977

Construction Date: 1905-1910

724 21st Street APN: 003-0176-011 Ord. No. 3911 Enacted: Aug 2, 1977 Construction Date: 1905-1910

725 21st Street APN: 003-0182-015 Ord. No. 3911 Enacted: Aug 2, 1977

Construction Date: 1910-1913

809-811 21st Street APN: 007-0021-002 Ord. No. 3911

Enacted: Aug 2, 1977

Construction Date: c. 1885-1890

1822 21st Street APN: 010-0025-005 Ord. No. 3911 Enacted: Aug 2, 1977 Construction Date: 1898

1903 21st Street APN: 010-0032-003 Ord. No. 3911 Enacted: Aug 2, 1977 Construction Date: c. 1898

1906 21st Street APN: 010-0026-010 Ord. No. 3911 Enacted: Aug 2, 1977 Construction Date: Unknown

DEMOLISHED

1916 21st Street APN: 010-0026-012 Ord. No. 3911 Enacted: Aug 2, 1977

Construction Date: 1905-1910

1922 21st Street APN: 010-0026-014 Ord. No. 3911 Enacted: Aug 2, 1977

Construction Date: c. 1905-1910

1931 21st Street APN: 010-0032-013 Ord. No. 3911 Enacted: Aug 2, 1977 Construction Date: c. 1900

2015 21st Street APN: 010-0101-001 Ord. No. 3911 Enacted: Aug 2, 1977

Construction Date: c. 1910-1915

2019 21st Street APN: 010-0101-019 Ord. No. 3911 Enacted: Aug 2, 1977 Construction Date: c. 1899

2115 21st Street & 2110 U Street

APN: 010-0102-010 Ord. No. 3911 Enacted: Aug 2, 1977 Construction Date: c. 1883

2116 21st Street
APN: 010-0094-021
Ord. No. 3911
Enacted: Aug 2, 1977
Construction Date: c. 1914

Historic Name: J.C. Coffing House/

Coronet Portraits

2121 21st Street APN: 010-0102-009 Ord. No. 3911 Enacted: Aug 2, 1977

Construction Date: Unknown

OFFICIAL LISTING OF LANDMARKS AND HISTORICAL DISTRICTS WITHIN THE CITY OF SACRAMENTO

(Pursuant to Chapter 17.134 of the Sacramento City Code)

2201-2205 21st Street APN: 010-0166-027 Ord. No. 3911 Enacted: Aug 2, 1977

Construction Date: Unknown

2214 21st Street APN: 010-0155-023 Ord. No. 3911 Enacted: Aug 2, 1977 Construction Date: c. 1902

2215 21st Street APN: 010-0166-026 Ord. No. 3911 Enacted: Aug 2, 1977 Construction Date: 1903

22nd Street:

217 22nd Street APN: 003-0083-016 Ord. No. 3911 Enacted: Aug 2, 1977 Construction Date: 1910-1913

328 22nd Street APN: 003-0082-015 Ord. No. 3911 Enacted: Aug 2, 1977 Construction Date: 1910-1915

505 22nd Street APN: 003-0134-003 Ord. No. 3911 Enacted: Aug 2, 1977

Construction Date: 1905-1910

515 22nd Street APN: 003-0134-001 Ord. No. 3911 Enacted: Aug 2, 1977 Construction Date: 1910-1913

617 22nd Street APN: 003-0183-023 Ord. No. 3911 Enacted: Aug 2, 1977 Construction Date: 1905-1910 618 22nd Street APN: 003-0181-009 Ord. No. 3911 Enacted: Aug 2, 1977 Construction Date: c. 1913

627 22nd Street APN: 003-0183-021 Ord. No. 3911 Enacted: Aug 2, 1977

Construction Date: 1905-1910

700 22nd Street APN: 003-0182-006 Ord. No. 3911 Enacted: Aug 2, 1977 Construction Date: c. 1910

709 22nd Street APN: 003-0184-002 Ord. No. 3911 Enacted: Aug 2, 1977 Construction Date: Unknown

711 22nd Street APN: 003-0184-001 Ord. No. 3911 Enacted: Aug 2, 1977

Construction Date: 1910

717 22nd Street APN: 003-0184-022 Ord. No. 3911 Enacted: Aug 2, 1977

Construction Date: 1910-1915

817-819 22nd Street APN: 007-0023-022 Ord. No. 3911 Enacted: Aug 2, 1977 Construction Date: 1910-1913

1026 22nd Street & 2131 K Street

APN: 007-0091-006 Ord. No. 82-046 Enacted: Jun 15, 1982 Construction Date: 1924-1925

Historic Name: J.F. Giovanetti Groceries

OFFICIAL LISTING OF LANDMARKS AND HISTORICAL DISTRICTS WITHIN THE CITY OF SACRAMENTO

(Pursuant to Chapter 17.134 of the Sacramento City Code)

1115 22nd Street APN: 007-0094-001 Ord. No. 3911 Enacted: Aug 2, 1977 Construction Date: 1916

1121 22nd Street APN: 007-0094-021 Ord. No. 3911 Enacted: Aug 2, 1977 Construction Date: c. 1901

1212 22nd Street APN: 007-0151-010 Ord. No. 3911 Enacted: Aug 2, 1977 Construction Date: 1900

1214 22nd Street APN: 007-0151-011 Ord. No. 3911 Enacted: Aug 2, 1977 Construction Date: 1899

1311 22nd Street APN: 007-0154-002 Ord. No. 3911 Enacted: Aug 2, 1977 Construction Date: 1913

1320 22nd Street APN: 007-0152-021 Ord. No. 3911 Enacted: Aug 2, 1977

Construction Date: 1895-1900

1420 22nd Street APN: 007-0251-014 Ord. No. 3911 Enacted: Aug 2, 1977 Construction Date: 1910

1914 22nd Street APN: 010-0032-009 Ord. No. 3911 Enacted: Aug 2, 1977 Construction Date: c. 1912 1930 22nd Street APN: 010-0032-012 Ord. No. 3911 Enacted: Aug 2, 1977 Construction Date: c. 1900 ALSO KNOWN AS 2131 T ST

1931 22nd Street APN: 010-0034-019 Ord. No. 3911 Enacted: Aug 2, 1977

Construction Date: c. 1905-1910

2000 22nd Street APN: 010-0101-006 Ord. No. 3911 Enacted: Aug 2, 1977 Construction Date: 1911

2014 22nd Street APN: 010-0101-008 Ord. No. 3911 Enacted: Aug 2, 1977

Construction Date: c. 1905-1910

2022 22nd Street APN: 010-0101-010 Ord. No. 3911 Enacted: Aug 2, 1977

Construction Date: c. 1905-1911

2100 22nd Street APN: 010-0102-003 Ord. No. 3911 Enacted: Aug 2, 1977 Construction Date: 1911

2101 22nd Street APN: 010-0104-024 Ord. No. 3911 Enacted: Aug 2, 1977

Construction Date: 1900-1905

2107 22nd Street APN: 010-0104-002 Ord. No. 3911 Enacted: Aug 2, 1977

Construction Date: c. 1895-1900

OFFICIAL LISTING OF LANDMARKS AND HISTORICAL DISTRICTS

WITHIN THE CITY OF SACRAMENTO

(Pursuant to Chapter 17.134 of the Sacramento City Code)

2112 22nd Street APN: 010-0102-004 Ord. No. 3911 Enacted: Aug 2, 1977

Enacted: Aug 2, 1977 Construction Date: c. 1910 Historic Name: Sacramento Free Library/McClatchy Library

2122 22nd Street APN: 010-0102-005 Ord. No. 3911 Enacted: Aug 2, 1977 Construction Date: c. 1900

2123 22nd Street APN: 010-0104-018 Ord. No. 3911 Enacted: Aug 2, 1977 Construction Date: 1900

2129 22nd Street APN: 010-0104-020 Ord. No. 3911 Enacted: Aug 2, 1977

Construction Date: c. 1900-1905

2130 22nd Street APN: 010-0102-006 Ord. No. 3911 Enacted: Aug 2, 1977 Construction Date: 1897

2216 22nd Street APN: 010-0166-031 Ord. No. 3911 Enacted: Aug 2, 1977 Construction Date: c. 1911

2217 22nd Street APN: 010-0163-024 Ord. No. 3911 Enacted: Aug 2, 1977 Construction Date: c. 1912

23rd Street:

301 23rd Street APN: 003-0086-004 Ord. No. 3911 Enacted: Aug 2, 1977 Construction Date: 1915

324 23rd Street APN: 003-0084-015 Ord. No. 3911 Enacted: Aug 2, 1977 Construction Date: c. 1895

600 23rd Street APN: 003-0183-010 Ord. No. 3911 Enacted: Aug 2, 1977

Construction Date: Unknown

621 23rd Street APN: 003-0185-020 Ord. No. 3911 Enacted: Aug 2, 1977 Construction Date: c. 1885

625-629 23rd Street APN: 003-0185-019 Ord. No. 3911 Enacted: Aug 2, 1977 Construction Date: c. 1915

1006 23rd Street & 2230 J Street

APN: 007-0093-009 Ord. No. 3911 Enacted: Aug 2, 1977

Construction Date: c. 1900-1905

1217 23rd Street APN: 007-0155-018 Ord. No. 3911 Enacted: Aug 2, 1977

Construction Date: c. 1905-1910

1227 23rd Street APN: 007-0155-017 Ord. No. 3911 Enacted: Aug 2, 1977

Construction Date: 1905-1910

1314 23rd Street APN: 007-0154-012 Ord. No. 3911 Enacted: Aug 2, 1977 Construction Date: 1900

OFFICIAL LISTING OF LANDMARKS AND HISTORICAL DISTRICTS

WITHIN THE CITY OF SACRAMENTO

(Pursuant to Chapter 17.134 of the Sacramento City Code)

1321 23rd Street APN: 007-0156-022 Ord. No. 3911 Enacted: Aug 2, 1977 Construction Date: 1894

1418 23rd Street APN: 007-0253-010 Ord. No. 3911 Enacted: Aug 2, 1977 Construction Date: c.1885

1613 23rd Street APN: 007-0325-002 Ord. No. 3911 Enacted: Aug 2, 1977 Construction Date: c.1889

1929 23rd Street APN: 010-0036-016 Ord. No. 3911 Enacted: Aug 2, 1977 Construction Date: c. 1915

2009 23rd Street APN: 010-0105-002 Ord. No. 3911 Enacted: Aug 2, 1977 Construction Date: c. 1915

2014 23rd Street APN: 010-0103-010 Ord. No. 3911 Enacted: Aug 2, 1977 Construction Date: 1911

2015 23rd Street APN: 010-0105-001 Ord. No. 3911 Enacted: Aug 2, 1977

Construction Date: c. 1915

2030 23rd Street APN: 010-0103-025 Ord. No. 3911 Enacted: Aug 2, 1977 Construction Date: 1911

24th Street:

610 24th Street APN: 003-0185-011 Ord. No. 3911 Enacted: Aug 2, 1977 Construction Date: c. 1895

815 24th Street APN: 007-0031-001 Ord. No. 3911 Enacted: Aug 2, 1977 Construction Date: 1897

1114 24th Street & 2326 K Street

APN: 007-0096-006 Ord. No. 3911 Enacted: Aug 2, 1977 Construction Date: c. 1890

1127 24th Street & 2401 L Street

APN: 007-0102-023 Ord. No. 3911 Enacted: Aug 2, 1977 Construction Date: 1904

1215 24th Street APN: 007-0161-001 Ord. No. 3911 Enacted: Aug 2, 1977

Construction Date: c. 1900-1905

1412 24th Street APN: 007-0255-009 Ord. No. 3911 Enacted: Aug 2, 1977 Construction Date: 1890

1821 24th

APN: 001-0041-002 Ord. No. 82-046 Enacted: Jun 15, 1982 Construction Date: 1930

Historic Name: Pacific Telephone and Telegraph

Garage and Offices

2791 24th Street APN: 013-0041-001 Ord. No. 2005-064 Enacted: Aug 16, 2005 Construction Date: 1921 Historic Name: Sierra School

OFFICIAL LISTING OF LANDMARKS AND HISTORICAL DISTRICTS

WITHIN THE CITY OF SACRAMENTO

(Pursuant to Chapter 17.134 of the Sacramento City Code)

25th Street:

814 25th Street APN: 007-0031-011 Ord. No. 3911 Enacted: Aug 2, 1977

Construction Date: Unknown

DEMOLISHED

1108 25th Street APN: 007-0102-011 Ord. No. 3911 Enacted: Aug 2, 1977

Construction Date: c. 1900

1114 25th Street APN: 007-0102-012 Ord. No. 3911 Enacted: Aug 2, 1977

Construction Date: c. 1890-1895

1116 25th Street APN: 007-0102-013 Ord. No. 3911 Enacted: Aug 2, 1977 Construction Date: 1901

1211 25th Street APN: 007-0163-002 Ord. No. 3911 Enacted: Aug 2, 1977 Construction Date: 1893

1316 25th Street APN: 007-0162-009 Ord. No. 3911 Enacted: Aug 2, 1977 Construction Date: 1890

1617 25th Street APN: 007-0333-024 Ord. No. 3911 Enacted: Aug 2, 1977

Construction Date: Unknown

1619 25th Street APN: 007-0333-023 Ord. No. 3911 Enacted: Aug 2, 1977 Construction Date: 1908 APN: 010-0111-012 Ord. No. 3911 Enacted: Aug 2, 1977 Construction Date: 1913

2014 25th Street

26th Street:

723 26th Street APN: 003-0196-022 Ord. No. 3911 Enacted: Aug 2, 1977 Construction Date: c. 1889

1017 26th Street APN: 007-0105-022 Ord. No. 3911 Enacted: Aug 2, 1977 Construction Date: c. 1903

1019 26th Street APN: 007-0105-021 Ord. No. 3911 Enacted: Aug 2, 1977 Construction Date: c. 1906

1112 26th Street

APN: 007-0104-002,017,018

Ord. No. 82-046 Enacted: Jun 15, 1982

Construction Date: 1908-1910 Historic Name: St. Francis Church

1517 26th Street APN: 007-0266-020 Ord. No. 3911 Enacted: Aug 2, 1977 Construction Date: 1911

1523 26th Street APN: 007-0266-019 Ord. No. 3911 Enacted: Aug 2, 1977 Construction Date: c. 1910

1615 26th Street APN: 007-0335-001 Ord. No. 3911 Enacted: Aug 2, 1977 Construction Date: c. 1910

OFFICIAL LISTING OF LANDMARKS AND HISTORICAL DISTRICTS

WITHIN THE CITY OF SACRAMENTO

(Pursuant to Chapter 17.134 of the Sacramento City Code)

1617 26th Street APN: 007-0335-022 Ord. No. 3911 Enacted: Aug 2, 1977 Construction Date: c. 1910

1625 26th Street APN: 007-0335-020 Ord. No. 3911 Enacted: Aug 2, 1977 Construction Date: c. 1910

1817 26th Street APN: 007-0313-014 Ord. No. 2001-025 Enacted: Apr 24, 2001 Construction Date: 1909 Historic Name: Traxler House Moved From 1627 19th Street

27th Street:

912-914 27th Street APN: 007-0036-019 Ord. No. 3911

Enacted: Aug 2, 1977

Construction Date: c. 1910-1915

1008-1014 27th Street APN: 007-0105-010 Ord. No. 3911 Enacted: Aug 2, 1977

Construction Date: 1910-1913

1015 27th Street APN: 007-0111-001 Ord. No. 3911 Enacted: Aug 2, 1977 Construction Date: c. 1911

1216 27th Street APN: 007-0165-008 Ord. No. 3911 Enacted: Aug 2, 1977 Construction Date: 1911 1400 27th Street APN: 007-0265-009 Ord. No. 82-046 Enacted: Jun 15, 1982 Construction Date: 1937

Historic Name: Young Ladies Institute

Association

28th Street:

310 28th Street APN: 003-0102-010 Ord. No. 3911 Enacted: Aug 2, 1977 Construction Date: Unknown MOVED FROM 2517-2519 L ST

511 28th Street APN: 003-0154-002 Ord. No. 3911 Enacted: Aug 2, 1977

Construction Date: 1915-1920

901 28th Street APN: 007-0044-004 Ord. No. 3911 Engeted: Aug 2, 1972

Enacted: Aug 2, 1977 Construction Date: 1910

903 28th Street APN: 007-0044-003 Ord. No. 3911 Enacted: Aug 2, 1977 Construction Date: 1913

1501 28th Street APN: 007-0274-004 Ord. No. 82-055 Enacted: Jul 6, 1982 Construction Date: 1926

1601-1603 28th Street APN: 007-0343-004 Ord. No. 82-046 Enacted: Jun 15, 1982

Construction Date: 1906-1907

Historic Name: L. Lutenegger Grocery Store

OFFICIAL LISTING OF LANDMARKS AND HISTORICAL DISTRICTS

WITHIN THE CITY OF SACRAMENTO (Pursuant to Chapter 17.134 of the Sacramento City Code)

NAMED STREETS

Alhambra Boulevard:

518 Alhambra Boulevard APN: 003-0162-001 Ord. No. 3911 Enacted: Aug 2, 1977

Construction Date: Unknown

DEMOLISHED

601 Alhambra Boulevard APN: 003-0010-002 Ord. No. 83-115 Enacted: Sep 28, 1983 Construction Date: 1936

Historic Name: Florence Turnton Clunie

Memorial

800 Alhambra Boulevard APN: 007-0051-006 Ord. No. 82-046 Enacted: Jun 15, 1982

Construction Date: 1935-1936

Historic Name: McKinley Park Gas Station

Broadway:

1517 Broadway & 1525 Broadway

APN: 009-0261-009 Ord. No. 82-046 Enacted: Jun 15, 1982 Construction Date: 1927-1928

Historic Name: "Y" Street Service Station

1500, 1504, 1518, 1520 Broadway

APN: 009-0262-001,002,003,004,005,006

Ord. No. 82-055 Enacted: Jul 6, 1982 Construction Date: c. 1940 Historic Name: Tower Theater

1730 Broadway APN: 009-0267-007 Ord. No. 82-046 Enacted: Jun 15, 1982 Construction Date: 1925 2201 Broadway APN: 010-0222-018 Ord. No. 82-046 Enacted: Jun 15, 1982

Construction Date: 1931-1932

Historic Name: Harrold Ellsworth Auto's

2417 Broadway APN: 010-0231-015 Ord. No. 82-046 Enacted: Jun 15, 1982 Construction Date: 1928

Historic Name: Sterling Cleaners

3734 Broadway APN: 013-0153-039 Ord. No. 2000-021 Enacted: May 30, 2000 Construction Date: 1910 Historic Name: Gray Victorian

Capital Avenue ("M" St.):

1716 Capitol Avenue APN: 006-0176-021 Ord. No. 3911 Enacted: Aug 2, 1977 Construction Date: 1891

1717 Capitol Avenue APN: 006-0175-016 Ord. No. 3911 Enacted: Aug 2, 1977 Construction Date: c. 1910

1718 Capitol Avenue APN: 006-0176-003 Ord. No. 3911 Enacted: Aug 2, 1977 Construction Date: c. 1910

1720 Capitol Avenue APN: 006-0176-004 Ord. No. 3911 Enacted: Aug 2, 1977 Construction Date: 1893

OFFICIAL LISTING OF LANDMARKS AND HISTORICAL DISTRICTS

WITHIN THE CITY OF SACRAMENTO

(Pursuant to Chapter 17.134 of the Sacramento City Code)

1725 Capitol Avenue APN: 006-0175-021 Ord. No. 3911 Enacted: Aug 2, 1977 Construction Date: c. 1870

MOVED FROM 1715 8th ST

1730 Capitol Avenue APN: 006-0176-005 Ord. No. 3911

Enacted: Aug 2, 1977

Construction Date: c. 1870-1875

1800-1802 Capitol Avenue

APN: 007-0142-002 Ord. No. 82-046 Enacted: Jun 15, 1982 Construction Date: 1929

1801 Capitol Avenue APN: 007-0141-020 Ord. No. 82-046 Enacted: Jun 15, 1982 Construction Date: 1929

1806 Capitol Avenue APN: 007-0142-004 Ord. No. 82-046 Enacted: Jun 15, 1982 Construction Date: 1914-1915

1813 Capitol Avenue

Ord. No. 3911

Enacted: Aug 2, 1977

APN: 007-0141-015

Construction Date: Unknown DESTROYED BY FIRE

1817 Capitol Avenue APN: 007-0141-014 Ord. No. 3911

Enacted: Aug 2, 1977 Construction Date: c. 1896

1909 Capitol Avenue APN: 007-0143-012 Ord. No. 82-089 Enacted: Nov 3, 1982 Construction Date: c. 1905 2015 Capitol Avenue APN: 007-0145-008 Ord. No. 82-046 Enacted: Jun 15, 1982 Construction Date: 1924

2117 Capitol Avenue APN: 007-0096-016 Ord. No. 3911 Enacted: Aug 2, 1977 Construction Date: 1889 MOVED FROM 2301 L Street

2200 Capitol Avenue APN: 007-0154-003 Ord. No. 3911 Enacted: Aug 2, 1977 Construction Date: c. 1877

2209 Capitol Avenue APN: 007-0153-016 Ord. No. 3911 Enacted: Aug 2, 1977 Construction Date: 1901

2210 Capitol Avenue APN: 007-0154-005 Ord. No. 3911 Enacted: Aug 2, 1977 Construction Date: 1902

2231 & 2223 Capitol Avenue

APN: 007-0153-013 Ord. No. 82-046 Enacted: Jun 15, 1982

Construction Date: 1938-1939

2300 Capitol Avenue & 1301 23rd Street

APN: 007-0156-002 Ord. No. 3911 Enacted: Aug 2, 1977 Construction Date: c. 1895

2301 Capitol Avenue APN: 007-0155-016 Ord. No. 3911 Enacted: Aug 2, 1977

Construction Date: c. 1905-1910

OFFICIAL LISTING OF LANDMARKS AND HISTORICAL DISTRICTS

WITHIN THE CITY OF SACRAMENTO

(Pursuant to Chapter 17.134 of the Sacramento City Code)

2305 Capitol Avenue APN: 007-0155-015 Ord. No. 3911

Enacted: Aug 2, 1977 Construction Date: 1906

2315 Capitol Avenue APN: 007-0155-019 Ord. No. 3911 Enacted: Aug 2, 1977 Construction Date: 1906

2320 Capitol Avenue APN: 007-0156-007 Ord. No. 3911 Enacted: Aug 2, 1977 Construction Date: 1894

2417 Capitol Avenue APN: 007-0161-015 Ord. No. 3911 Enacted: Aug 2, 1977 Construction Date: 1898

2500 Capitol Avenue APN: 007-0164-003 Ord. No. 3911

Enacted: Aug 2, 1977 Construction Date: c. 1880

2514 Capitol Avenue APN: 007-0164-006 Ord. No. 3911 Enacted: Aug 2, 1977 Construction Date: 1903

2515 Capitol Avenue APN: 007-0163-014 Ord. No. 3911 Enacted: Aug 2, 1977 Construction Date: 1911

2526 Capitol Avenue APN: 007-0164-009 Ord. No. 3911 Enacted: Aug 2, 1977 Construction Date: 1904

2527 Capitol Avenue APN: 007-0163-019 Ord. No. 3911 Enacted: Aug 2, 1977 Construction Date: 1894

2530 Capitol Avenue APN: 007-0164-010 Ord. No. 3911 Enacted: Aug 2, 1977

Construction Date: c. 1905-1910

2627-2629 Capitol Avenue APN: 007-0165-011 Ord. No. 3911 Enacted: Aug 2, 1977

Construction Date: c. 1905-1910

2801 Capitol Avenue APN: 007-0173-004 Ord. No. 82-046 Enacted: Jun 15, 1982

Construction Date: 1849/1922

Capitol Mall:

914 Capitol Mall (northside)

APN: 006-0161-001 Ord. No. 82-046 Enacted: Jun 15, 1982 Construction Date: 1928

Historic Name: State Library and Courts

Building

915 Capitol Mall (southside)

APN: 006-0161-001 Ord. No. 82-046 Enacted: Jun 15, 1982 Construction Date: 1925

Historic Name: Jesse Unruh Building (Office Building Number One)

Folsom Boulevard:

3720 Folsom Boulevard APN: 0080-0402-027 Ord. No. 2002-017 Enacted: May 27, 2002 Construction Date: 1915

Historic Name: Sacramento Fire Department,

UPDATED February 2007

60

OFFICIAL LISTING OF LANDMARKS AND HISTORICAL DISTRICTS

WITHIN THE CITY OF SACRAMENTO

(Pursuant to Chapter 17.134 of the Sacramento City Code)

Chemical Company No. 4

Granada Way:

3145 Granada Way

APN: 007—0123-134/037

Ord. No. 2005-065 Enacted: Aug 30, 2005 Construction Date: 1933

Historic Name: Sacramento Fire Station #4

McKinley Boulevard:

3919 McKinley Boulevard

APN: 004-0111-014 Ord. No. 94-533 Enacted: Aug 30, 1994 Construction Date: 1937-1938

Historic Name: Theodore Judah Elementary

School

Montgomery Way

2761 Montgomery Way APN: 031-0231-015 Ord. No. 2005-019 Enacted: March 15, 2005 Construction Date: 1927

Historic Name: J.C Carly House

Sacramento City College:

3835 Freeport Boulevard APN: 013-0010-005 Ord. No. 96-009 Enacted: Apr 2, 1996

Construction Date: 1938-1939

Historic Name: Sacramento Junior College

-Aeronautical Addition

-Engineering Technology Building (Fine Arts

Center)

-Fine Arts Building (Auditorium)

-Gymnasium

-Library-DEMOLISHED

State Capitol:

APN: 006-0162-001 Ord. No. 82-046 Enacted: Jun 15, 1982

Construction Date: 1860-1874

Stockton Boulevard:

1601, 1661, 1724 Stockton Boulevard & 1671

Alhambra Boulevard

APN: 007-0353-004,005,006,007

Ord. No. 83-115 Enacted: Sep 28, 1983 Construction Date:

Historic Name: Libby, McNeil, and Libby Fruit

and Vegetable Cannery

UPDATED February 2007

61

OFFICIAL LISTING OF LANDMARKS AND HISTORICAL DISTRICTS WITHIN THE CITY OF SACRAMENTO

(Pursuant to Chapter 17.134 of the Sacramento City Code)

Bridges, Memorials, Statues, Monuments, Parks and Sites

A.J. Stevens Statue (Cesar Chavez Plaza Park):

APN: 006-0042-001 Ord. No. 83-115 Enacted: Sep 28, 1983 Construction Date: 1888

1025 Alhambra Boulevard APN: 007-0123-046 Ord. No. 82-046 Enacted: Jun 15, 1982 Construction Date: 1927

Historic Name: Alhambra Theater Fountain

Callahan Memorial (Southside Park):

APN: 009-0121-001/009-0183-016

Ord. No. 83-115 Enacted: Sep 28, 1983 Construction Date: 1934

Coleman Memorial (Cesar Chavez Plaza Park):

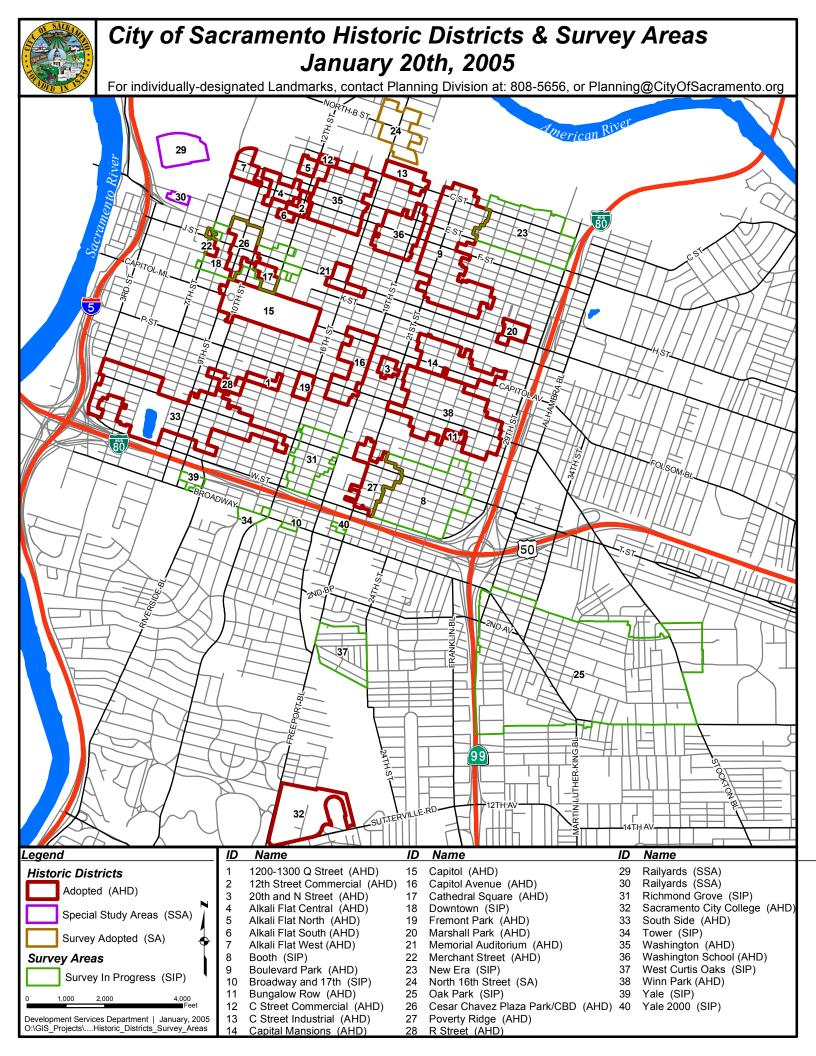
APN: 006-0042-001 Ord. No. 83-115 Enacted: Sep 28, 1983 Construction Date: 1926

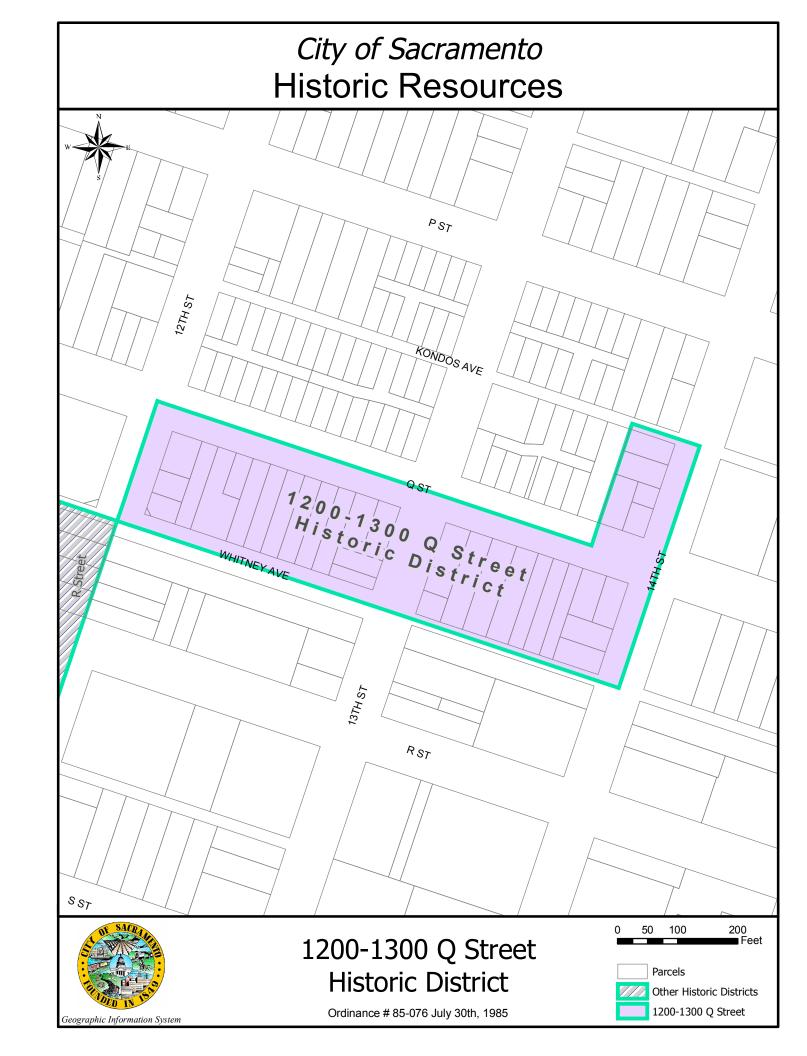
State Office of Capitol Grounds (Capitol Park):

APN: 006-0162-001 Ord. No. 83-115 Enacted: Sep 28, 1983

Construction Date: 1860-1874

2.2 Adopted Historic Districts



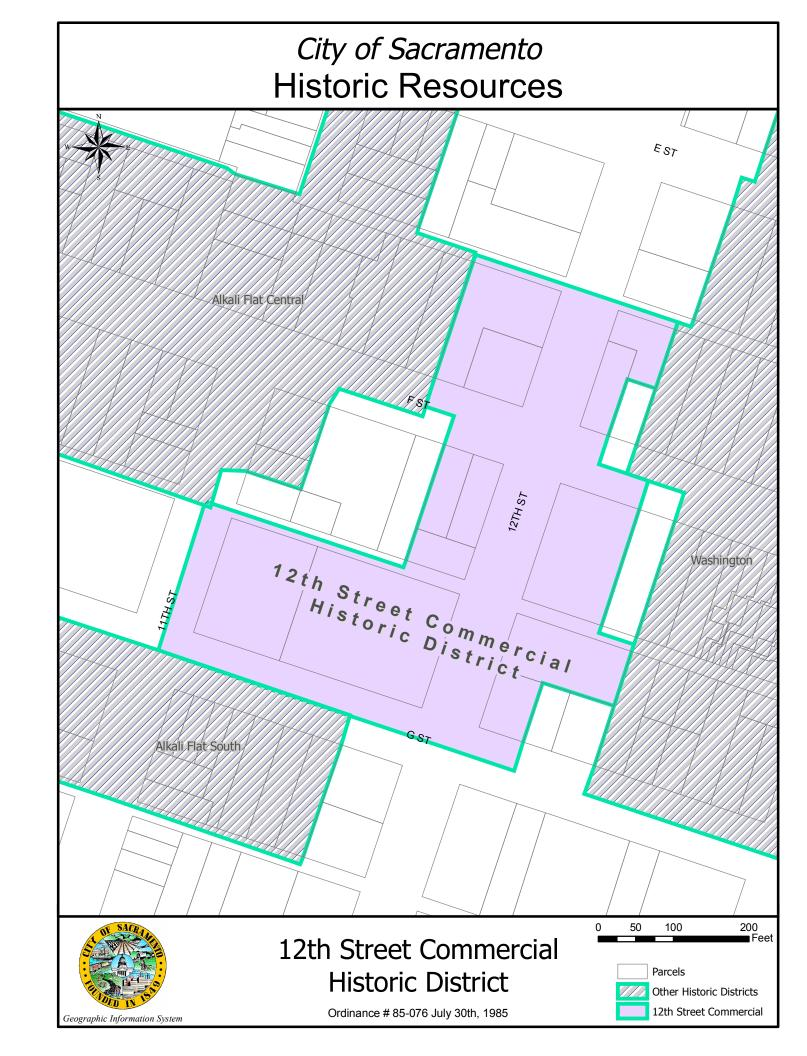


1200-1300 Q Street Historic District

This Historic District consists of a two-block row of modest high basement buildings on Q Street, predominantly simple high basement cottages, on the half block behind Q Street. It is a cohesive row of buildings dating from 1885-1895. Its identity as a neighborhood is enhanced by the mature trees, which line its streets, and by the incompatibility of surrounding land uses. The houses are all in the same small scale, they have similar materials, texture, color, height, and set back, and there is a rhythm to their spacing and shape. The area also contains a rare example of a late nineteenth century simple Delta type cottage facing the alley and is located behind 1322 Q Street. Many Sacramento alleys once served as auxiliary residential streets lined with very simple cottages. Now, only this one remains of that formerly common street pattern. This neighborhood has always housed working class families as tenants and owners.

Three basement cottages from the Alkali Flat Historic District and one high basement Craftsman bungalow from 16th Street have been moved in the one half block area on the west side of 14th Street north of Q Street. These buildings were moved as part of a Capitol Area Development Authority project. They help to give an architectural feel of time and place to this District.

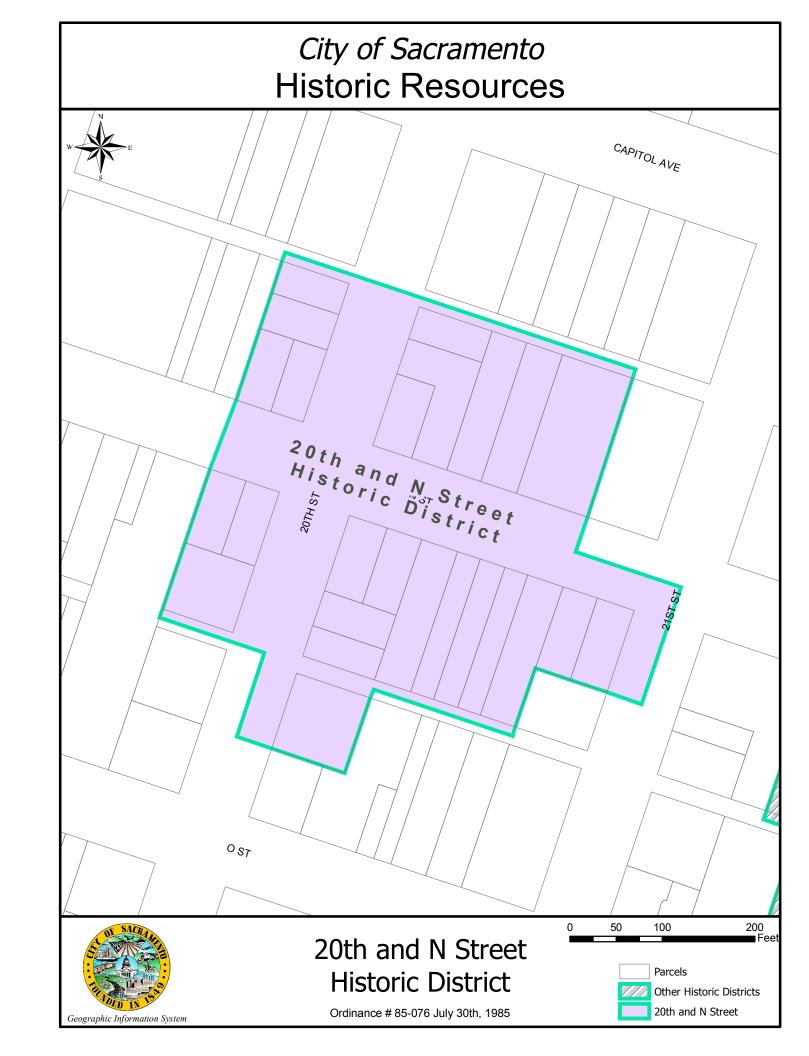
Ordinance # 85-076 July 30, 1985



12th Street Commercial Historic District

The theme of this District relates the importance of this early commercial area and its transportation role. An early route to the gold fields of the north, 12th Street, has a long history of significance as a transportation, communication, and commercial corridor. Much of the original fabric of this activity has disappeared and what little remains has been largely modified. The advent of the automobile was an important element in the evolution of this street's current appearance and uses. The buildings within this District date from 1895 to 1912. This unique clustering of structures has retained early twentieth century feeling and association.

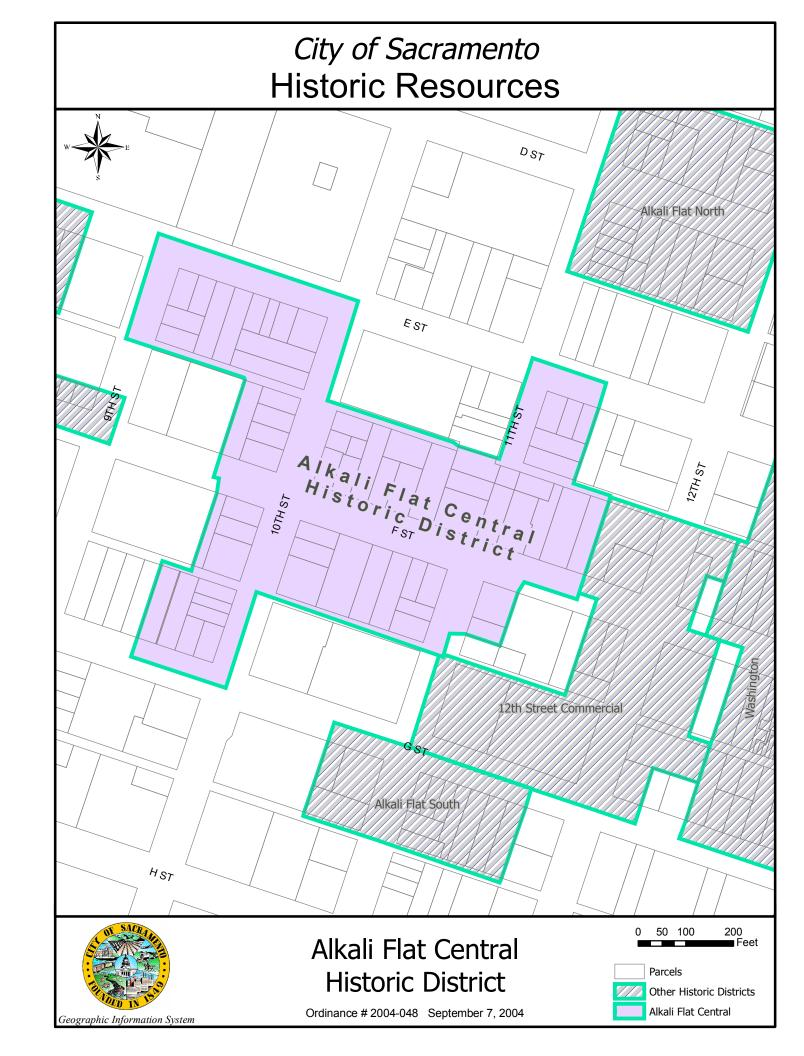
Ordinance # 85-076 July 30, 1985



20th and N Streets Historic District

This is a small but distinctive neighborhood of simple working class cottages located between the wealthier neighborhoods of larger homes to the east and west. Perhaps it housed servants for those neighborhoods, as it was located near the same streetcar line. Most of the cottages were built in the 1880's and 1890's in variations of the simple high basement style with gable or hip roofs and very little ornamental detail. This District exhibits a rhythm in materials, texture, and setback.

This District is bounded by the railroad to the west, less cohesive residential areas to the north and south and by commercial spillover from 21st Street on the east.



Alkali Flat Central Historic District

Alkali Flat Central Historic District and Contributing Resources: The Central Alkali Flat district contains the largest variety of building styles, ages and types in the area. The components are largely nineteenth century Queen Anne and Eastlake cottages, and early twentieth century Colonial Revival and Craftsman in style. However, there are examples of Greek Revival, Gothic Revival, Moorish design, Second Empire, Stick Style, Prairie School, Federal and Italianate modes. There is also a mixture of building types ranging from small, early, single family residences to larger apartment buildings constructed after 1900.

Ordinance #2004-048 September 7, 2004

Alkali Flat Central Historic District

House Number	Street	Street Type	Parcel Number	Status
511	9TH	ST	002-0112-002	Vacant
515	9TH	ST	002-0112-001	Contributing - Individual Landmark
502	10TH	ST	002-0112-010	Contributing
508	10TH	ST	002-0112-011	Contributing - Individual Landmark
512	10TH	ST	002-0112-012	Contributing - Individual Landmark
516	10TH	ST	002-0112-013	Contributing - Individual Landmark
517	10TH	ST	002-0116-040	Contributing
519	10TH	ST	002-0116-041	Vacant
521	10TH	ST	002-0116-042	Contributing
522	10TH	ST	002-0112-014	Contributing
524	10TH	ST	002-0112-015	Contributing
530	10TH	ST	002-0112-016	Contributing - Individual Landmark
600	10TH	ST	002-0151-010	Non-Contributing
601	10TH	ST	002-0155-032	Contributing - Individual Landmark
604	10TH	ST	002-0151-011	Contributing - Individual Landmark
605	10TH	ST	002-0155-031	Contributing
608	10TH	ST	002-0151-012	Contributing - Individual Landmark
615	10TH	ST	002-0155-040	Non-Contributing
616	10TH	ST	002-0151-013	Contributing - Individual Landmark
618	10TH	ST	002-0151-014	Vacant
620	10TH	ST	002-0151-015	Vacant
624	10TH	ST	002-0151-016	Vacant
511	11TH	ST	002-0116-002	Contributing - Individual Landmark
515	11TH	ST	002-0116-001	Contributing
516	11TH	ST	002-0116-037	Vacant
517	11TH	ST	002-0116-048	Contributing - Individual Landmark
518	11TH	ST	002-0116-038	Vacant
524	11TH	ST	002-0116-023	Vacant
600	11TH	ST	002-0155-037	Contributing
603	11TH	ST	002-0157-003	Contributing
609	11TH	ST	002-0157-002	Non-Contributing
612	11TH	ST	002-0155-038	Contributing
613	11TH	ST	002-0157-001	Non-Contributing
614	11TH	ST	002-0155-039	Contributing - Individual Landmark
900	E	ST	002-0112-003	Contributing
906	Е	ST	002-0112-004	Contributing
912	E	ST	002-0112-005	Contributing - Individual Landmark
UPDATED Februar	y 2007			73

Note: Address of properties may not be all the address associated with the property; address shown reflect the address designated for the parcel by the Sacramento County Recorder's Office.

Alkali Flat Central Historic District

914 916	E E	ST ST	002-0112-006 002-0112-007	Contributing - Individual Landmark Contributing
918	E	ST	002-0112-007	Contributing
922	E	ST	002-0112-025	Contributing
<i>522</i>	_	O1	002 0112 020	Contributing
1100	E	ST	002-0116-003	Contributing - Individual Landmark
1106	Е	ST	002-0116-004	Contributing - Individual Landmark
1110	E	ST	002-0116-005	Contributing
924	F	ST	002-0151-009	Non-Contributing
1001	F	ST	002-0116-022	Contributing
1007	F	ST	002-0116-021	Contributing
1010	F	ST	002-0155-033	Contributing - Individual Landmark
1011	F	ST	002-0116-020	Contributing
1015	F	ST	002-0116-045	Contributing
1017	F	ST	002-0116-051	Non-Contributing
1020	F	ST	002-0155-034	Contributing - Individual Landmark
1021	F	ST	002-0116-046	Contributing
1024	F	ST	002-0155-035	Contributing - Individual Landmark
1026	F	ST	002-0155-036	Contributing
1029	F	ST	002-0116-039	Contributing - Individual Landmark
1101	F	ST	002-0116-047	Non-Contributing
1101	F	ST	002-0116-054	Non-Contributing
1105	F	ST	002-0116-053	Contributing - Individual Landmark
1107	F	ST	002-0116-050	Contributing - Individual Landmark
1115	F	ST	002-0116-049	Contributing - Individual Landmark
1117	F	ST	002-0116-013	Contributing - Individual Landmark
	•	0.	002 01.10 01.0	Continuous grant and Landman
917	G	ST	002-0151-030	Contributing - Individual Landmark
919	G	ST	002-0151-027	Non-Contributing
921	G	ST	002-0151-018	Vacant
925	G	ST	002-0151-017	Contributing - Individual Landmark

UPDATED February 2007 73



North Alkali Flat Historic District

Description: This small area of nineteenth-century houses centers on D Street between 11th and 12 Streets. The Maria Hastings Building is its stellar contributor. Approximately six buildings within the district have been demolished or removed. However, the area's visual coherence and its links to Sacramento's architectural development have weakened substantially.

New boundaries are not being proposed but because so many of the district's buildings have been demolished or removed in the past decade, the City of Sacramento should reexamine its commitment to preserving this area.

North Alkali Flat Historic District
Ordinance # 85-076
July 30, 1985
Renamed
Alkali Flat North Historic District
Ordinance #2004-048
September 7, 2004



Alkali Flat South Historic District

Alkali Flat South Historic District and Contributing Resources: The Alkali Flat South district is characterized by a row of small Italianate and Queen Anne houses that convey a sense of time and place through their similar size, scale and overall form. The grouping is relatively consistent in the visual features that hold it together such as fenestration and design details creating the texture of the ensemble

Ordinance #2004-048 September 7, 2004

Alkali Flat South Historic District

House Number	Street	Street Type	Parcel Number	Status
709	11 TH	ST	002-0156-002	Non-Contributing
714	11 TH	ST	002-0154-011	Non-Contributing
715	11 TH	ST	002-0156-023	Non-Contributing
1022	G	ST	002-0154-008	Contributing-Individual Landmark
1030	G	ST	002-0154-025	Non-Contributing
1100	G	ST	002-0156-003	Vacant
1104	G	ST	002-0156-004	Vacant
1106	G	ST	002-0156-005	Contributing - Individual Landmark
1108	G	ST	002-0156-006	Contributing - Individual Landmark
1112	G	ST	002-0156-008	Contributing - Individual Landmark
1118	G	ST	002-0156-009	Contributing
1120	G	ST	002-0156-010	Contributing



Alkali Flat West Historic District

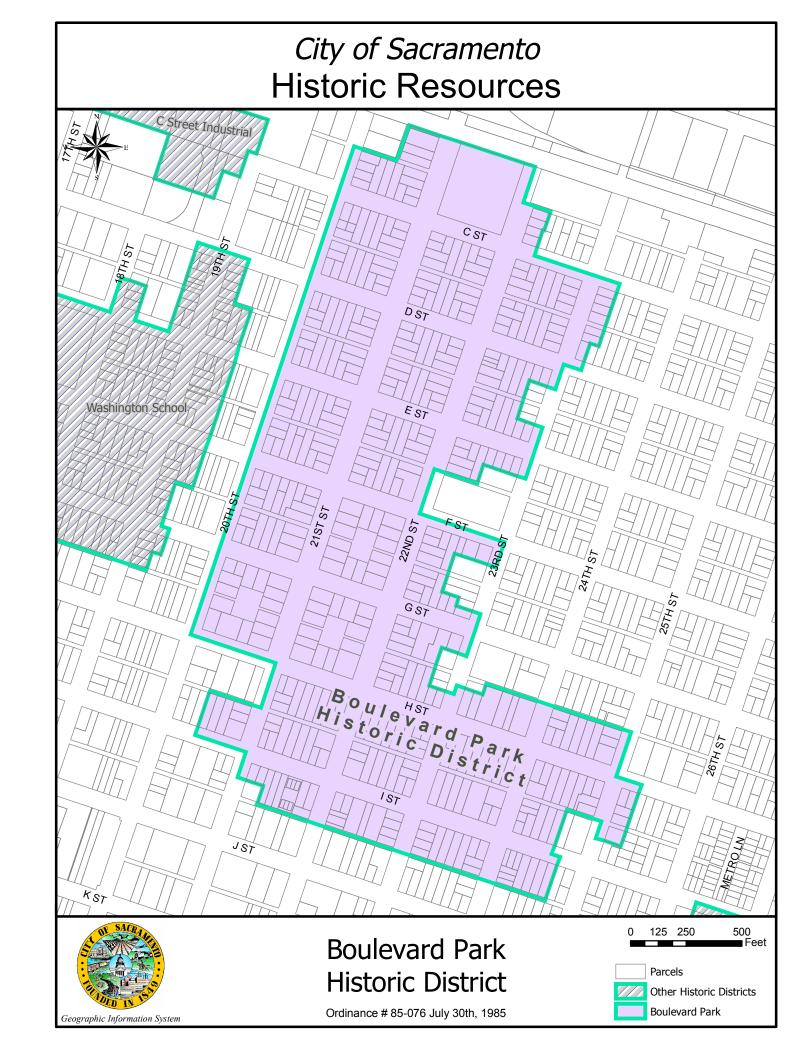
Alkali Flat West Historic District and Contributing Resources: The Alkali Flat West district lies at the westernmost perimeter of the Alkali Flat area and contains a National Register property that may be a representative of prepackaged houses that came by ship to Sacramento during its early establishment. Other houses along E Street form a cohesive row representative of the overall area in size, scale and image. The district also contains some larger turn of the century and early 1900 apartment houses.

Ordinance #2004-048 September 7, 200

Alkali Flat West Historic District

House Number	Street	Street Type	Parcel Number	Status
517	7TH	ST	002-0102-020	Contributing
521	7TH	ST	002-0102-019	Contributing
523	7TH	ST	002-0102-018	Contributing - Individual Landmark
		ST		
506	8TH	ST	002-0102-008	Contributing
510	8TH	ST	002-0102-022	Contributing - Individual Landmark
511	8TH	ST	002-0104-002	Contributing
515	8TH	ST	002-0104-001	Contributing - Individual Landmark
516	8TH	ST	002-0102-011	Vacant
517	8TH	ST	002-0104-022	Contributing - Individual Landmark
519	8TH	ST	002-0104-020	Vacant
519	8TH	ST	002-0104-021	Vacant
728	E	ST	002-0102-007	Contributing - Individual Landmark
729	E	ST	002-0105-010	Contributing - Individual Landmark
800	E	ST	002-0104-003	Vacant
804	E	ST	002-0104-004	Contributing - Individual Landmark
806	Е	ST	002-0104-005	Contributing
808	Е	ST	002-0104-026	Contributing - Individual Landmark
810	Е	ST	002-0104-008	Contributing
816	Е	ST	002-0104-009	Contributing
701	F	ST	002-0102-017	Vacant
705	F	ST	002-0102-016	Contributing
711	F	ST	002-0102-015	Vacant
717	F	ST	002-0102-014	Vacant
719	F	ST	002-0102-013	Contributing - Individual Landmark
721	F	ST	002-0102-012	Vacant
	_			
801	F	ST	002-0104-024	Contributing
805	F -	ST	002-0104-023	Contributing
811	F -	ST	002-0104-018	Vacant
813	F	ST	002-0104-017	Contributing - Individual Landmark
819	F	ST	002-0104-016	Contributing
821	F	ST	002-0104-015	Contributing
827	F	ST	002-0104-014	Contributing - Individual Landmark
831	F	ST	002-0104-025	Contributing - Individual Landmark

UPDATED February 2007



Boulevard Park Historic District

Boulevard Park is one of the most distinctive Districts in the Old City. Except for a few houses around its edges and a few which were moved into the area, it was almost entirely built between 1905 and 1915, when the old racetrack on the site was sold by Park Realty. The predominant styles were bungalows and Cube Types usually in a blend of the Craftsman and Colonial Revival styles.

The Boulevard Park Historic District is in two but distinct and related parts. The main part is focused on the north-south boulevards at 21st and 22nd Streets. As a general rule. Cube Type houses filled the sites on the boulevards and bungalows were built on the cross streets. At the corners of F, G, H, and I Streets, large architect-designed houses were built, and on H and I Streets, these large and imposing houses continued to be built eastward past the edge of the old racetrack land into a neighborhood of earlier structures. The 2300 block of H Street consists of one of the most impressive rows of late Victorian architecture in Sacramento. Although these houses are different in style from the rest of Boulevard Park, they are similar in character to those large and impressive houses immediately to the west in scale, height, rhythm, and setback, and clearly relate to the later buildings. The scale of the whole area is generally larger than that of the older neighborhoods and is defined by the Cube Type. In addition to the exceptional architectural cohesiveness of this area, it is tied together by prominent features of landscaping. The boulevards and mid-block open spaces between 20th and 21st, F and H are unique to this neighborhood. The trees are important features throughout the City, but the northwest quadrant of the Old City, beginning with Boulevard Park, has the finest trees of all. They help to link this neighborhood together and to the fine but generally post-1920 neighborhood to the east.

Boulevard Park is bound on the west by a half-block buffer of small houses between 20th Street and the railroad, on the north by the levee, on the east by a post-1920 neighborhood linked to Boulevard Park by landscape features and style of architecture and on the south by a generally mixed use neighborhood.



BUNGALOW ROW HISTORIC DISTRICT

The Contributing resources in this district include a distinctive grouping of Bungalow residences with features and characteristics that strongly reflect the design, materials and image of the architecture in the Craftsman style during the period of 1900 to 1915. The grouping is cohesive in terms of the scale, size, design and materials of its components, and conveys a sense of the time and place of its origins.

Ordinance # 2004-009 March 23, 2004

Bungalow Row Historic District

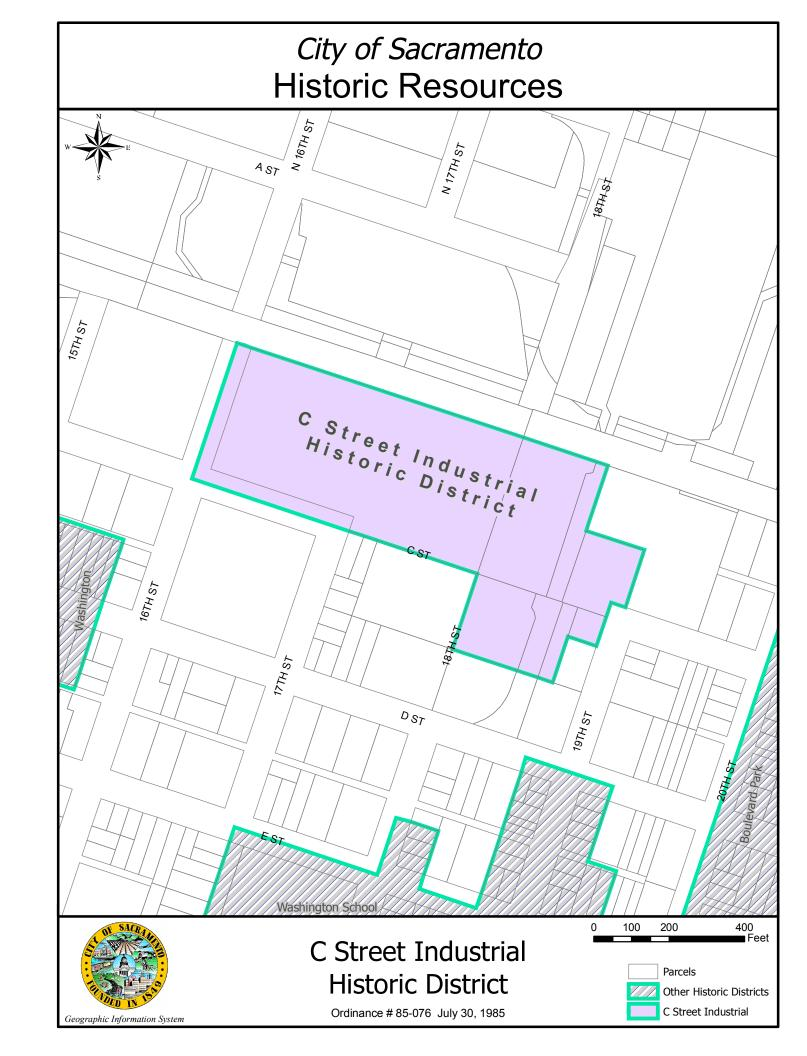
Address	Street	Street Type	Parcel Number	Status
1617	25th	ST	007-0333-024	Contributing
1619	25th	ST	007-0333-023	Contributing
1611	26th	ST	007-0335-002	Contributing
1615	26th	ST	007-0335-001	Contributing
1616	26th	ST	007-0333-013	Contributing
1617	26th	ST	007-0333-022	Contributing
1619	26th	ST	007-0335-021	Contributing
1625	26th	ST	007-0335-022	Contributing
1626	26th	ST	007-0333-014	Non-Contributing
1631	26th	ST	007-0335-019	Contributing
2501	Q	ST	007-0333-022	Contributing
2505	Q	ST	007-0333-021	Contributing
2511	Q	ST	007-0333-020	Contributing
2515	Q	ST	007-0333-019	Contributing
2519	Q	ST	007-0333-018	Contributing
2523	Q	ST	007-0333-017	Contributing
2527	Q	ST	007-0333-016	Contributing
2531	Q	ST	007-0333-015	Contributing



C Street Commercial Historic District

This small block face of structures is visually related in terms of scale, style and materials. The structures are not individually distinguished architecturally but are attractive representatives of the commercial buildings of the 1920 era. The grouping portrays an unusually cohesive block face with few, if any, alterations.

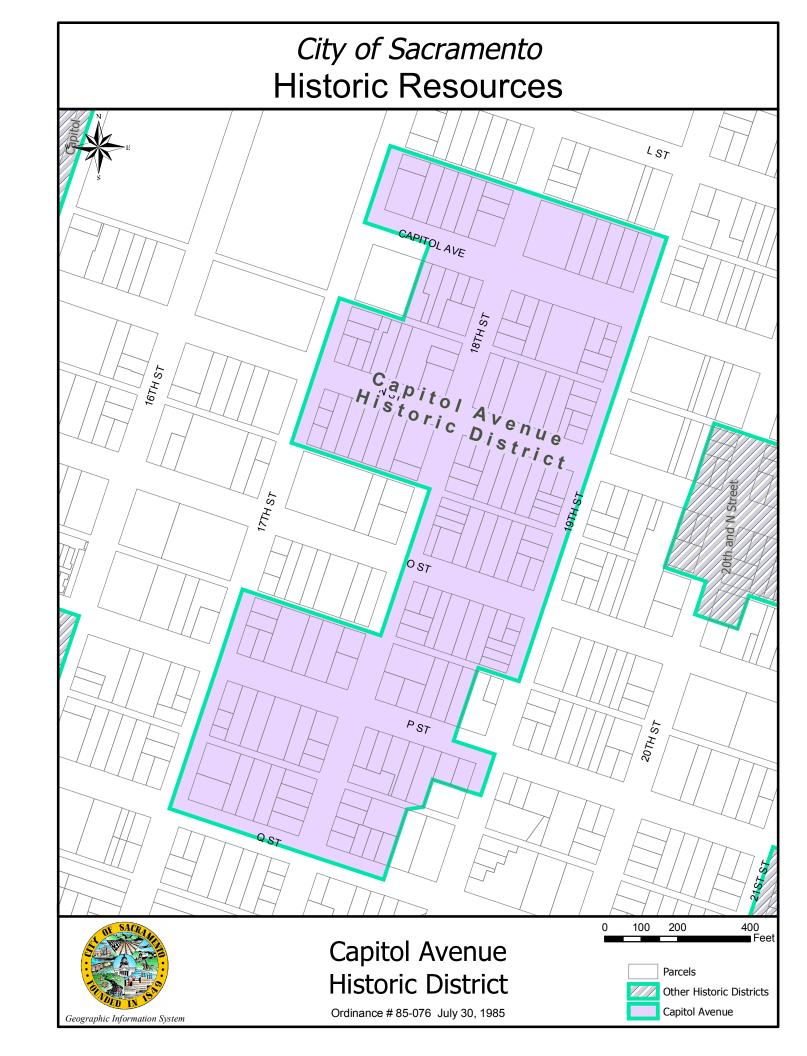
The boundaries are well defined by vacant land and new construction.



"C" Street Industrial Historic District

This Historic District reflects Sacramento's role in the industrial development of the Sacramento Valley and of California. The buildings vary in style from Vernacular Industrial to Modern and in time from 1914 to 1938. Slight Classical ornamentation is found in the earlier building with the streamline look found on the newer buildings.

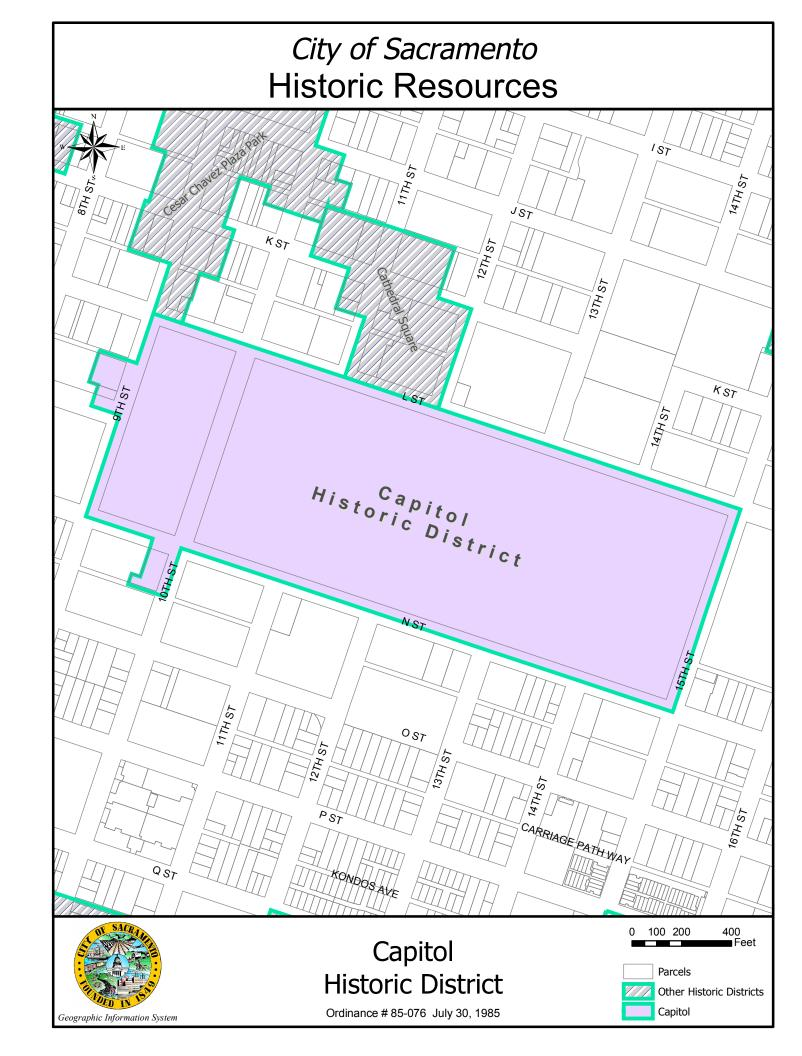
The boundaries are defined by the railway tracks to the north, a City park to the west, residential to the east, and surface parking, new commercial and residential to the south.



Capitol Avenue Historic District

The Capitol Avenue Historic District was built in two major periods, the 1870's and the 1890's. The many Italianates in this area, especially along P Street, from the 1870's give it a distinctive character. No other part of the City has so many houses of this style. Mixed in with the Italianates are simple high basement cottages, which are very sympathetic in style, as well as a large number of larger Queen Annes and Colonial Revivals from the 1890's. Buildings of the two styles relate well on the street, as they share a vertical directional expression, rhythm, materials, color, and setback. The juxtaposition of these two distinct styles of architecture provides a graphic picture of the history of the neighborhood, demonstrating two periods of prosperity when the area remained desirable. The neighborhood has suffered some intrusions of modern apartment construction. Like many other older parts of Sacramento, however, the tree-lined streets provide continuity even to the architecturally eroded areas. Because the trees serve in this way, the effects of the modern construction, no matter how bad or insensitive it might be, are lessened when the new building is set back the same distance as the houses of the original neighborhood.

This neighborhood once extended further to the north and west but has been eroded by modern apartment houses to the west and commercial expansion of the downtown to the north. There is a railroad half a block to the east, and to the south the houses are generally newer and smaller and have a different character.

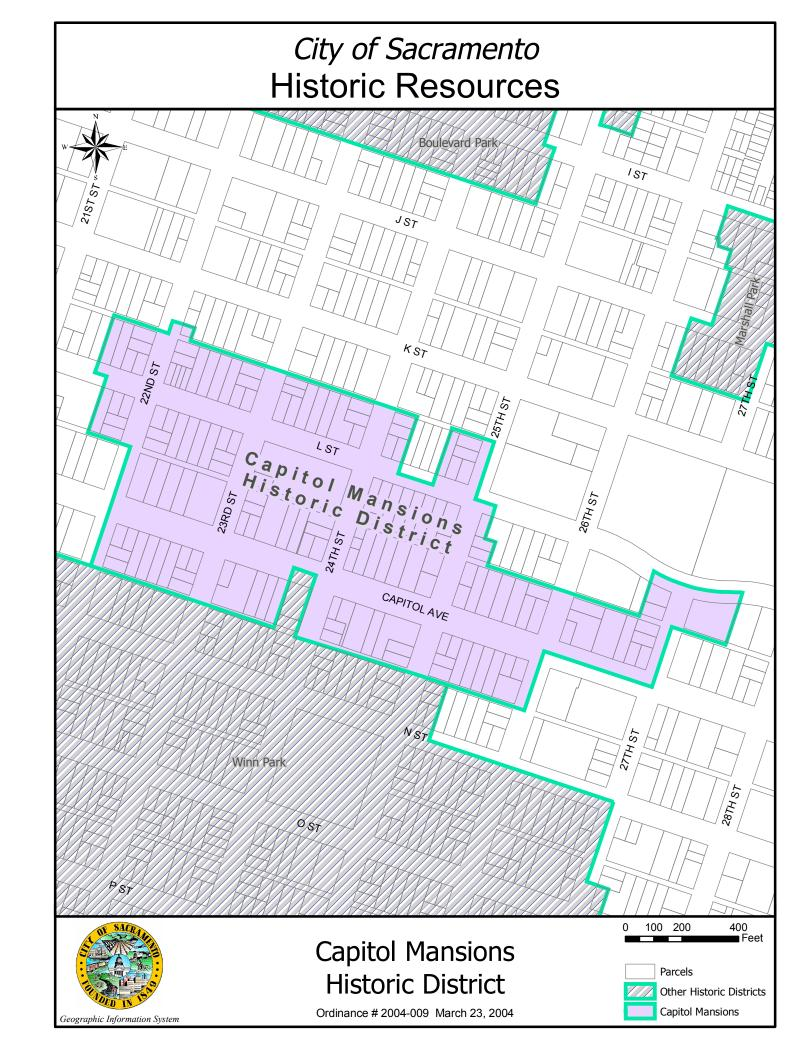


Capitol Historic District

The Capitol Historic District is strongly influenced by the presence of the California State Capitol built between 1860 and 1874 in the Classical Revival Style. The State Capitol is located at the western end of the 34-acre Capitol Park. The Park also holds the Insectary Building built in the Craftsman Style which is now used as the State Office of Capitol Grounds. To the northwest of the Capitol is Office Building One. This five-story structure is in the Neo-Classical Style and was constructed in 1925. An almost identical five-story structure is found to the south of Office Building One. This is the Library and Courts Building built in 1928, also Neo-Classical Style. Both buildings flank a circular landscaped fountain located within a traffic roundabout. These three prominent buildings and the roundabout are key elements to the Historic District. To the south of the Capitol and the Park are located other private and government buildings. These include the Lewis Apartments, an eight story structure, as well as government structures ranging in style from the State Printing Office (1922) in the Utilitarian Style with Classical influences to the Moderne lines of the State Department of Consumer Affairs Building (1940), the Franchise Tax Building, Moderne with Gothic Revival influences (1927), and the simple Moderne detailing of the Department of Transportation Buildings, and the Department of Food and Agriculture Buildings.

The District is bounded to the north by L Street, and the multi-story commercial buildings located on the north side of L, by 9th Street on the west with its private and Federal buildings, by 15th Street to the east of Capitol Park with parking lots and the Capitol Area Development Authority apartment structures. The south boundary is less well defined geographically, but is quite clear visually as parking lots start where buildings stop.

The theme of the District is governmental. The buildings, which represent government use, are from different eras and of varied styles, but the visual boundary is quite clear between the area and the buildings to the north, west and east. This is due as much to the type and design of the area structures as it is to the landscaped open spaces between the District and the adjacent streets. The demolition of adjacent buildings and their replacement with surface parking lots clearly defines the southern boundary.



CAPITOL MANSIONS HISTORIC DISTRICT

The Contributing resources in this district reflect a group of larger, stately structures that were originally single-family residences. The district also includes two Landmark churches. Significant features and characteristics of the Contributing resources include: raised basements that enhance the magnitude of these residential structures, features and materials consistent with Queen Anne and "Classic Box" styles of architecture, including highly developed front stair, porch, and trim details, largely constructed of wood, highly finished and painted.

Ordinance # 2004-009 March 23, 2004

House Number	Street	Street Type	Parcel Number	Status
1115	22ND	ST	007-0094-001	Contributing - Individual Landmark
1116	22ND	ST	007-0092-014	Contributing
1117	22ND	ST	007-0094-022	Contributing
1118	22ND	ST	007-0092-015	Non-Contributing
1121	22ND	ST	007-0094-021	Contributing - Individual Landmark
1121	ZZND	O1	007 0004 021	Contributing marviadal Editamank
1211	22ND	ST	007-0153-002	Contributing
1212	22ND	ST	007-0151-010	Contributing - Individual Landmark
1214	22ND	ST	007-0151-011	Contributing - Individual Landmark
1215	22ND	ST	007-0153-001	Contributing
1311	22ND	ST	007-0154-002	Contributing - Individual Landmark
1315	22ND	ST	007-0154-001	Contributing
1116	23RD	ST	007-0094-011	Contributing
1117	23RD	ST	007-0096-019	Non-Contributing
1119	23RD	ST	007-0096-018	Contributing
1120	23RD	ST	007-0094-012	Contributing
1121	23RD	ST	007-0096-024	Non-Contributing
1212	23RD	ST	007-0153-011	Contributing
1214	23RD	ST	007-0153-011	Contributing
1215	23RD 23RD	ST	007-0155-001	Contributing
1217	23RD 23RD	ST	007-0155-018	Contributing - Individual Landmark
1227	23RD 23RD	ST	007-0155-017	Contributing - Individual Landmark
1221	23110	01	007-0133-017	Contributing - Individual Landmark
1301	23RD	ST	007-0156-002	Contributing
1308	23RD	ST	007-0154-011	Contributing
1311	23RD	ST	007-0156-025	Non-Contributing
1314	23RD	ST	007-0154-012	Contributing - Individual Landmark
				•
1116	24TH	ST	007-0096-007	Contributing
1117	24TH	ST	007-0102-025	Contributing
1120	24TH	ST	007-0096-008	Non-Contributing
1121	24TH	ST	007-0102-024	Contributing
1127	24TH	ST	007-0102-023	Contributing - Individual Landmark
1201	24TH	ST	007-0161-003	Non-Contributing
1209	24TH	ST	007-0161-002	Non-Contributing
1215	24TH	ST	007-0161-001	Contributing - Individual Landmark
1216	24TH	ST	007-0155-026	Contributing
1217	24TH	ST	007-0161-021	Contributing
1219	24TH	ST	007-0161-020	Non-Contributing
1228	24TH	ST	007-0155-008	Contributing
	000=			

UPDATED February 2007

1228	24TH	ST	007-0155-022	Vacant
1305	24TH	ST	007-0162-003	Contributing
1309	24TH	ST	007-0162-002	Contributing
1505	27111	01	007-0102-002	Contributing
1315	24TH	ST	007-0162-001	Contributing
4440	OFTIL	O.T.	007.0400.040	
1116	25TH	ST	007-0102-013	Contributing - Individual Landmark
1118	25TH	ST	007-0102-014	Contributing
1211	25TH	ST	007-0163-002	Contributing - Individual Landmark
1214	25TH	ST	007-0161-011	Non-Contributing
1215	25TH	ST	007-0163-001	Contributing
1217	25TH	ST	007-0163-018	Contributing
1220	25TH	ST	007-0161-012	Non-Contributing
1220	20111	01	007-0101-012	Non-contributing
1306	25TH	ST	007-0162-020	Contributing
1309	25TH	ST	007-0164-002	Contributing
1312	25TH	ST	007-0162-021	Contributing
1315	25TH	ST	007-0164-001	Contributing
				s errand danig
1216	26TH	ST	007-0163-011	Contributing
1217	26TH	ST	007-0165-019	Contributing
1224	26TH	ST	007-0163-012	Non-Contributing
1227	26TH	ST	007-0165-015	Non-Contributing
1310	26TH	ST	007-0164-011	Contributing
1210	27TH	ST	007-0165-006	Contributing
1214	27TH	ST	007-0165-007	Contributing
1216	27TH	ST	007-0165-008	Contributing - Individual Landmark
1220	27TH	ST	007-0165-009	Contributing
0447		CT	007 0002 040	Contribution
2117	L	ST	007-0092-019	Contributing
2118	L	ST	007-0151-007	Contributing
2119	L	ST	007-0092-018	Vacant
2126	L	ST	007-0151-008	Contributing - Individual Landmark
2127	L	ST	007-0092-017	Contributing - Individual Landmark
2130	L	ST	007-0151-009	Contributing - Individual Landmark
2131	L	ST	007-0092-016	Non-Contributing
2200	L	ST	007-0153-003	Contributing - Individual Landmark
2201	L	ST	007-0094-023	Non-Contributing
2203	L	ST	007-0094-024	Non-Contributing
2205	L	ST	007-0094-025	Non-Contributing
2206	L	ST	007-0153-004	Contributing
	_	0.	337 3 733 304	Solution

UPDATED February 2007

98

2207	L	ST	007-0094-026	Non-Contributing
2208	L	ST	007-0153-005	Contributing - Individual Landmark
2211	L	ST	007-0094-018	Contributing
2212	L	ST	007-0153-006	Contributing
2215	L	ST	007-0094-017	Contributing - Individual Landmark
2216	L	ST	007-0153-007	Contributing
2219	L	ST	007-0094-016	Contributing
2220	L	ST	007-0153-008	Contributing
2223	L	ST	007-0094-015	Contributing
2227	L	ST	007-0094-014	Contributing
2228	_ L	ST	007-0153-009	Contributing
	_	01	007 0100 000	Contributing
2230	L	ST	007-0153-010	Contributing - Individual Landmark
2231	L	ST	007-0193-010	Contributing - marvidual Landmark Contributing
2231	L	31	007-0094-013	Contributing
0004		ОТ	007 0000 005	O anticle of a second state of the second
2301	L	ST	007-0096-025	Contributing - Individual Landmark
2307	L	ST	007-0096-015	Contributing - Individual Landmark
2309	L	ST	007-0096-014	Contributing
2317	L	ST	007-0096-013	Contributing
2319	L	ST	007-0096-012	Contributing
2324	L	ST	007-0155-025	Contributing - Individual Landmark
2327	L	ST	007-0096-022	Non-Contributing
2331	L	ST	007-0096-009	Contributing
2401	L	ST	007-0102-023	Contributing - Individual Landmark
2404	L	ST	007-0161-004	Contributing
2408	L	ST	007-0161-005	Non-Contributing
2409	L	ST	007-0102-022	Non-Contributing
2412	L	ST	007-0161-006	Contributing - Individual Landmark
2416	L	ST	007-0161-007	Contributing
2420	L	ST	007-0161-008	Contributing
2423	L	ST	007-0102-017	Contributing
2424	_ I	ST	007-0161-009	Contributing
2425	L	ST	007-0101-009	Non-Contributing
2430	L	ST		_
	_		007-0161-010	Non-Contributing
2431	L	ST	007-0102-015	Contributing - Individual Landmark
0.500		o-T	00= 0400 000	0
2500	L	ST	007-0163-003	Contributing
2630	L	ST	007-0165-006	Contributing
2700	L	ST	007-0171-001	Contributing - Individual Landmark
2200	CAPITOL	AVE	007-0154-003	Contributing - Individual Landmark
2201	CAPITOL	AVE	007-0153-017	Non-Contributing
2204	CAPITOL	AVE	007-0154-004	Contributing

UPDATED February 2007

98

2209	CAPITOL AVE	007-0153-016	Contributing - Individual Landmark
2210	CAPITOL AVE	007-0154-005	Contributing - Individual Landmark
2214	CAPITOL AVE	007-0154-006	Contributing
2215	CAPITOL AVE	007-0153-015	Non-Contributing
2218	CAPITOL AVE	007-0154-007	Contributing
2219	CAPITOL AVE	007-0153-014	Non-Contributing
			_
2220	CAPITOL AVE	007-0154-008	Contributing
2223	CAPITOL AVE	007-0153-013	Contributing - Individual Landmark
2226	CAPITOL AVE	007-0154-009	Contributing
2230	CAPITOL AVE	007-0154-010	Contributing
2301	CAPITOL AVE	007-0155-016	Contributing - Individual Landmark
2305	CAPITOL AVE	007-0155-015	Contributing - Individual Landmark
2306	CAPITOL AVE	007-0156-025	Non-Contributing
2315	CAPITOL AVE	007-0155-019	Contributing - Individual Landmark
2316	CAPITOL AVE	007-0156-005	Non-Contributing
20.0	0,41102 7442	001 0100 000	Tion commodating
2317	CAPITOL AVE	007-0155-012	Non-Contributing
2318	CAPITOL AVE	007-0156-006	Non-Contributing
			_
2319	CAPITOL AVE	007-0155-023	Vacant
2320	CAPITOL AVE	007-0156-007	Contributing - Individual Landmark
2323	CAPITOL AVE	007-0155-024	Vacant
2327	CAPITOL AVE	007-0155-010	Contributing
2331	CAPITOL AVE	007-0155-009	Contributing
2401	CAPITOL AVE	007-0161-019	Contributing
2405	CAPITOL AVE	007-0161-018	Contributing
2406	CAPITOL AVE	007-0162-004	Contributing
2408	CAPITOL AVE	007-0162-005	Contributing
2409	CAPITOL AVE	007-0161-017	Contributing
	CAPITOL AVE		_
2413		007-0161-016	Contributing
2414	CAPITOL AVE	007-0162-006	Non-Contributing
2417	CAPITOL AVE	007-0161-015	Contributing - Individual Landmark
2424	CAPITOL AVE	007-0162-007	Contributing
2425	CAPITOL AVE	007-0161-014	Non-Contributing
2431	CAPITOL AVE	007-0161-013	Non-Contributing
2500	CAPITOL AVE	007-0164-003	Contributing - Individual Landmark
2501	CAPITOL AVE	007-0163-017	Non-Contributing
2504	CAPITOL AVE	007-0164-004	Contributing
2507	CAPITOL AVE	007-0163-016	Contributing
2509	· · · - = · · · -		_
	CAPITOL AVE	007-0163-015	Contributing
	CAPITOL AVE	007-0163-015 007-0164-005	Contributing Contributing
2510	CAPITOL AVE	007-0164-005	Contributing
2510 2514	CAPITOL AVE CAPITOL AVE	007-0164-005 007-0164-006	Contributing Contributing - Individual Landmark
2510	CAPITOL AVE	007-0164-005	Contributing

UPDATED February 2007

2518	CAPITOL AVE	007-0164-007	Non-Contributing
2522	CAPITOL AVE	007-0164-008	Contributing
2526	CAPITOL AVE	007-0164-009	Contributing - Individual Landmark
2527	CAPITOL AVE	007-0163-019	Contributing - Individual Landmark
2529	CAPITOL AVE	007-0163-020	Contributing
2530	CAPITOL AVE	007-0164-010	Contributing - Individual Landmark
2601	CAPITOL AVE	007-0165-015	Non-Contributing
2601 2609	CAPITOL AVE CAPITOL AVE	007-0165-015 007-0165-020	Non-Contributing Contributing
			•
2609	CAPITOL AVE	007-0165-020	Contributing
2609 2615	CAPITOL AVE CAPITOL AVE	007-0165-020 007-0165-013	Contributing Contributing
2609 2615 2621	CAPITOL AVE CAPITOL AVE CAPITOL AVE	007-0165-020 007-0165-013 007-0165-012	Contributing Contributing Contributing

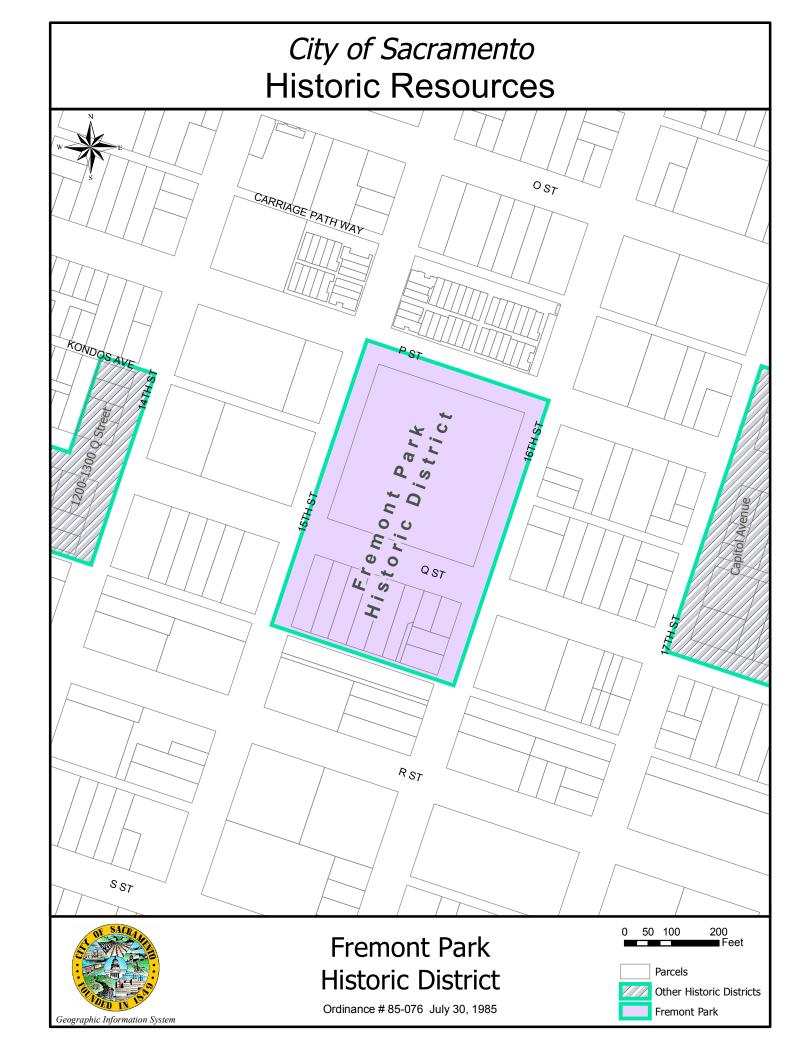
UPDATED February 2007 98



Cathedral Square Historic District

The strongest theme in this District is that given by the Cathedral of the Blessed Sacrament built in 1887. This structure dominates the view from 11th, 12th and K Streets. The retail and hotel structure facing the Cathedral, even though its use has been changed, still supports the architectural feel of the area. The 11th and L Streets building and the Senator Hotel Building, even though a block away from the Cathedral, continued the same architectural quality of the District. This architectural elegance reflects to some degree the association of the area to the adjacent Capitol to the south. Although the District is only separated from the Capitol by L Street, it is the heavy landscaping of the Capitol grounds as well as the dramatic change of use that provides the southern boundary.

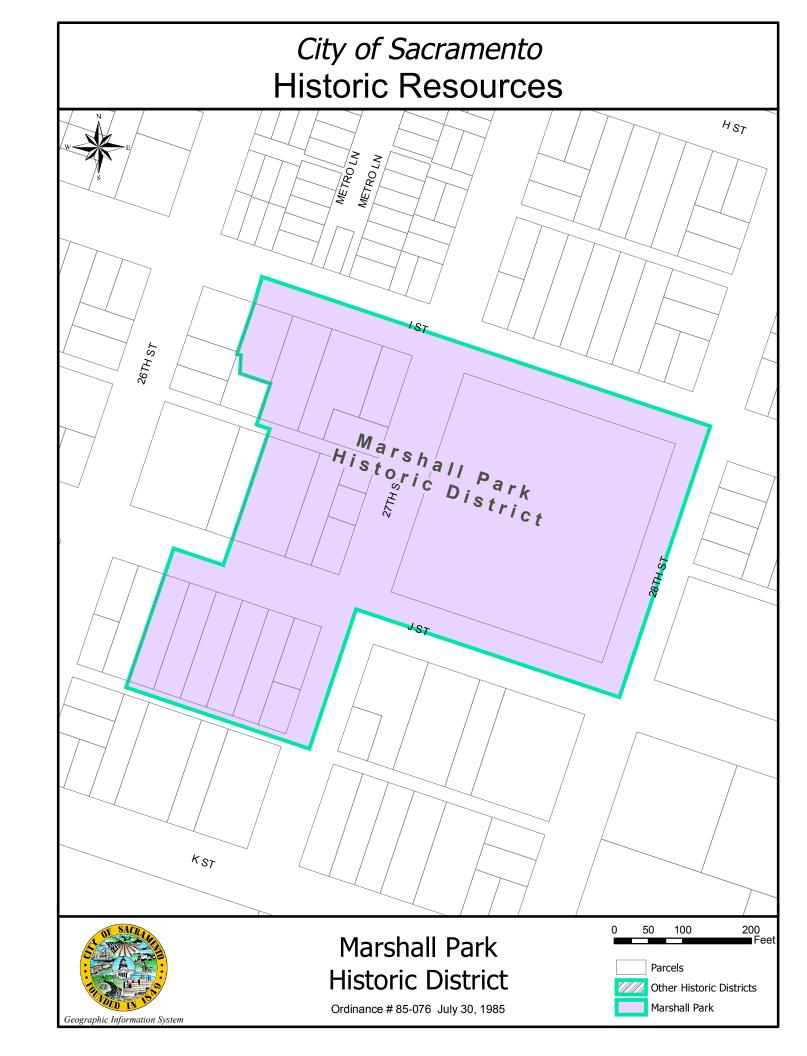
The Historic District is generally bounded by the K Street alleyway to the north between 10th and 12th Streets and L Street to the south.



Fremont Park Historic District

This Historic District consists of one block facing Fremont Park, which is the focus of the District. The predominant style of the buildings is high basement Queen Anne, with the prominent gables serving to give continuity to the architecture and provide an impressive frontage on the Park. An unusual feature of the buildings is that most have been altered, some very severely, but nevertheless they serve a very important urban function in the group. There is a rhythm to the shapes and spacing of the buildings, and most of all, to the gables that give this area its continuity. Most of the houses were built in the late 1890's although two Craftsman apartments built after 1910 and one older Italianate was moved to its site in 1901. These three buildings give variety to the area without detracting from its coherence, and the apartment at the corner of 16th and O serves the important function of giving definition to the block by its sitting.

The Fremont Park Historic District is surrounded on all sides by commercial land uses, particularly on 15th and 16th Streets. It is an anchor of visual stability in a changing neighborhood.

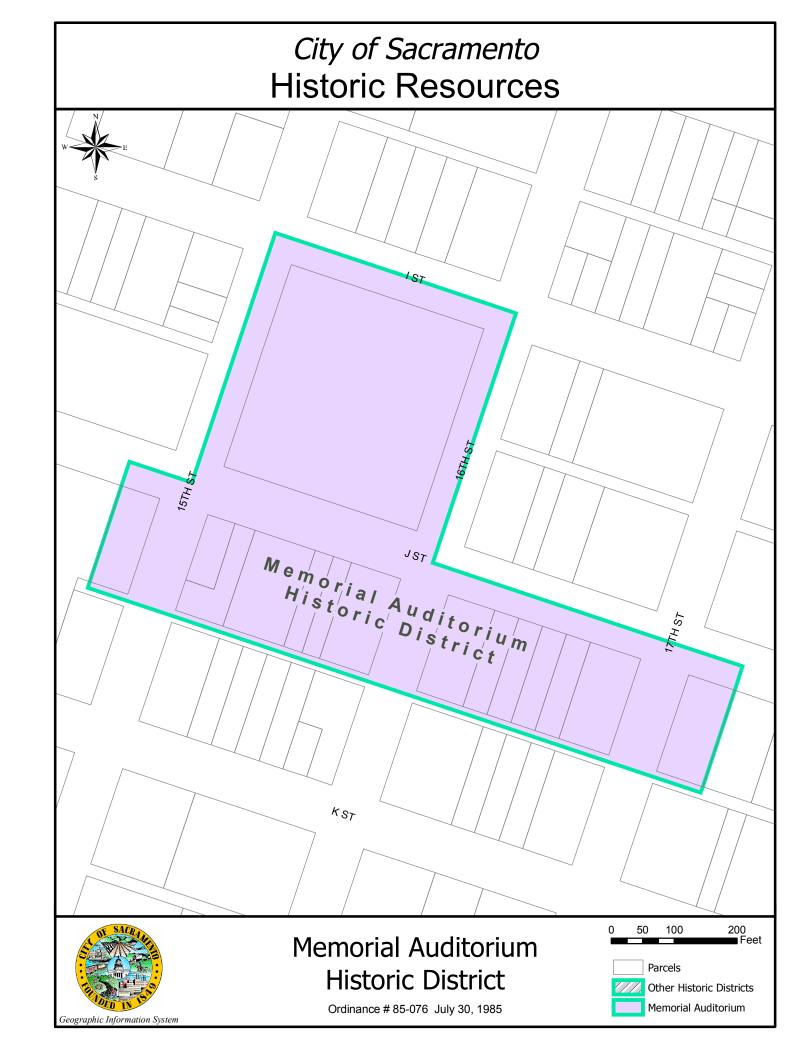


Marshall Park Historic District

The Marshall Park Historic District is a small and diverse neighborhood linked together by its relationship to Marshall Park. It consists of two streets, I and J, which run up to the Park, and one block of 27th Street, which faces it.

The dominant architectural style is the Queen Anne with multiple gable roofs, notably in most of the J Street houses, and in the very imposing house at the corner of I Street across from the Park. All of these houses were built between 1895 and 1900. There are also apartment houses on both I and 27th Streets, which show the influence of the Craftsman style. The surrounding residential neighborhood is supportive of the Historic District in style and character but has had many modern intrusions and lacks the cohesiveness of these few blocks.

Proposed Marshall Park Historic District Ordinance # 85-076 July 30, 1985



Memorial Auditorium Historic District

This District essentially constitutes the Memorial Auditorium and the block face opposite the Auditorium and the half block to the east on the south side of J Street. The scale and materials of some of the structures are strongly contributory to the Auditorium. Some portions of the streetscape are minimally intact but the District could be increasingly supportive of the Memorial Auditorium if it were rehabilitated sensitively in the future.

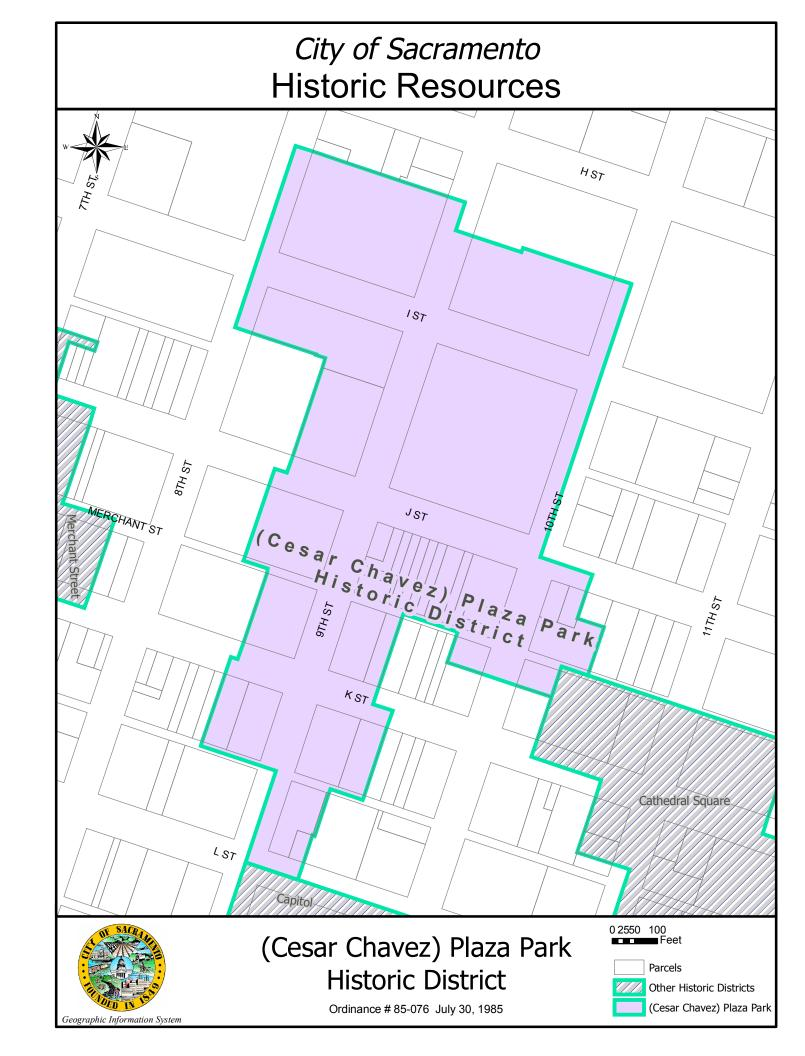
The boundaries are defined by new construction, parking lots and non-contributory older buildings.



Merchant Street Historic District

The Merchant Street Historic District is significant as the site of Sacramento's early 20th century banking center. The District also has the distinction of including Pioneer Hall, an early structure which retains a high degree of design integrity and has strong historical associations. The time span for the District ranges from 1868 for Pioneer Hall, to 1921 for the Merchant's National Bank Building. The District includes three banks, which relate in use, building material and classical detailing. The grouping of mature visually cohesive trees along 7th Street is an important feature of the area.

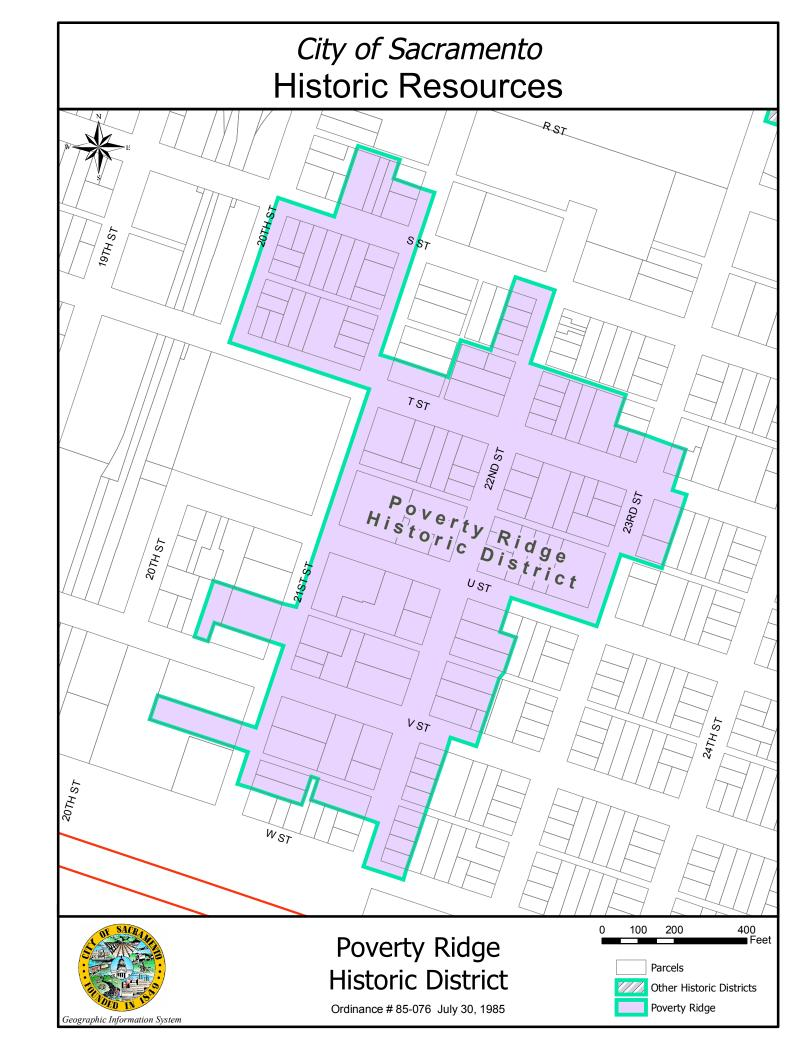
The District comprises a specific and distinct environment in scale, time frame, and general elegance of the building style. All structures show strong classical influence on their architectural design. The structures exhibit deeply molded decorative detailing and surfaces of granite, concrete, terra cotta, and brick. These materials and classical detailing contrast sharply with the surrounding modern structures.



[Cesar Chavez] Plaza Park/CBD Historic District

The Plaza Park/Central Business District Historic District represents the core of Sacramento's business district with a particular focus on the era between 1910-1930. Of additional importance is the age of some of the structures which date back to the very early commercial development of the City when J Street was one of the major transportation routes to the northern gold fields. Many of the buildings along J street still retain evidence of the original structures built prior to the raising of the streets in their basements and under the sidewalks. Many alleys in this area still retain their cobblestone paving. A number of the sidewalks in the area have their original curbstones.

Plaza Park/CBD Historic District Ordinance # 85-076 July 30, 1985

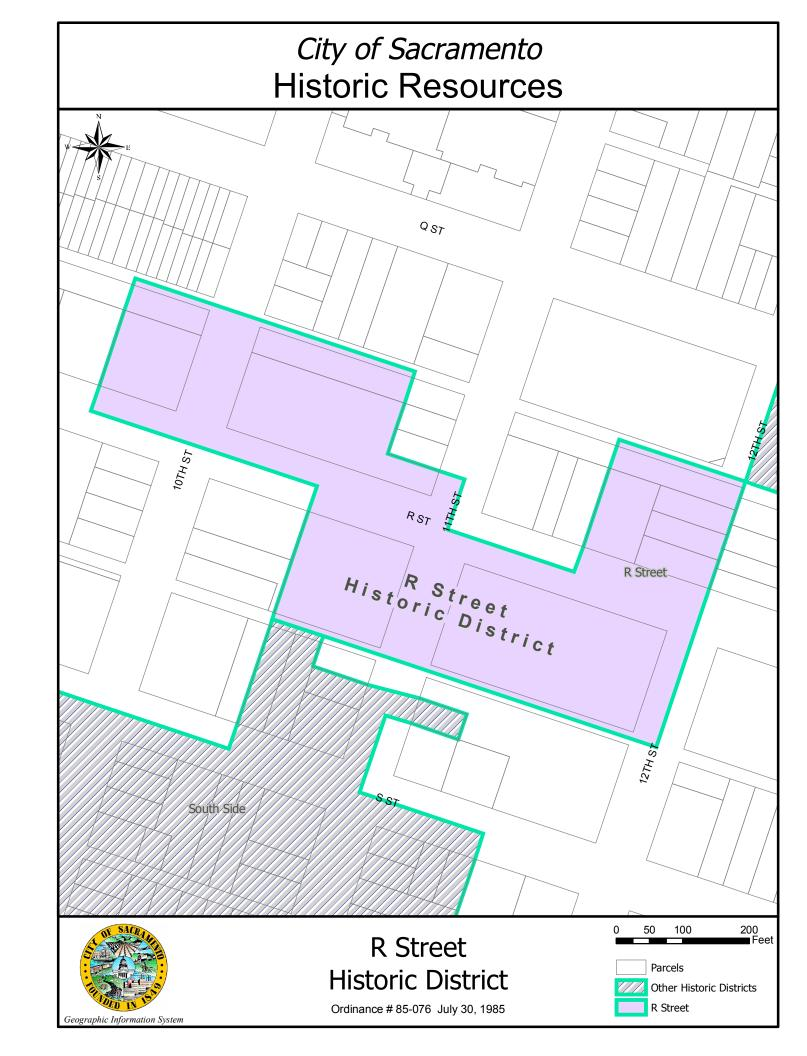


Poverty Ridge Historic District

Poverty Ridge is one of the most distinctive neighborhoods in the Old City for several reasons. It is built on a slight hill, the houses are large and typically set on broad lots, and it was the wealthiest part of Sacramento when it was built. In addition, there are a great many houses which have been influenced by the Prairie Style with its long horizontal roof lines, banding of windows, and characteristic detail which gives the District a unique architectural character. When it was built it would have been an up-to-date neighborhood in almost any city in the United States.

The neighborhood dates from the turn of the century to about 1915, although there are some fine later houses as well. The focal point of the District was originally along 21st and 22nd Streets although there have been serious losses on 21st Street in recent years. Other important houses on the cross streets are mostly at the corners. There are also many Craftsman houses in the neighborhood including many bungalows in the block bounded by S and T, 20th and 21st Streets. While not a part of Poverty Ridge proper, this block was developed within its sphere, apparently as a middle-class effort to associate with the prestige of the wealthier Poverty Ridge.

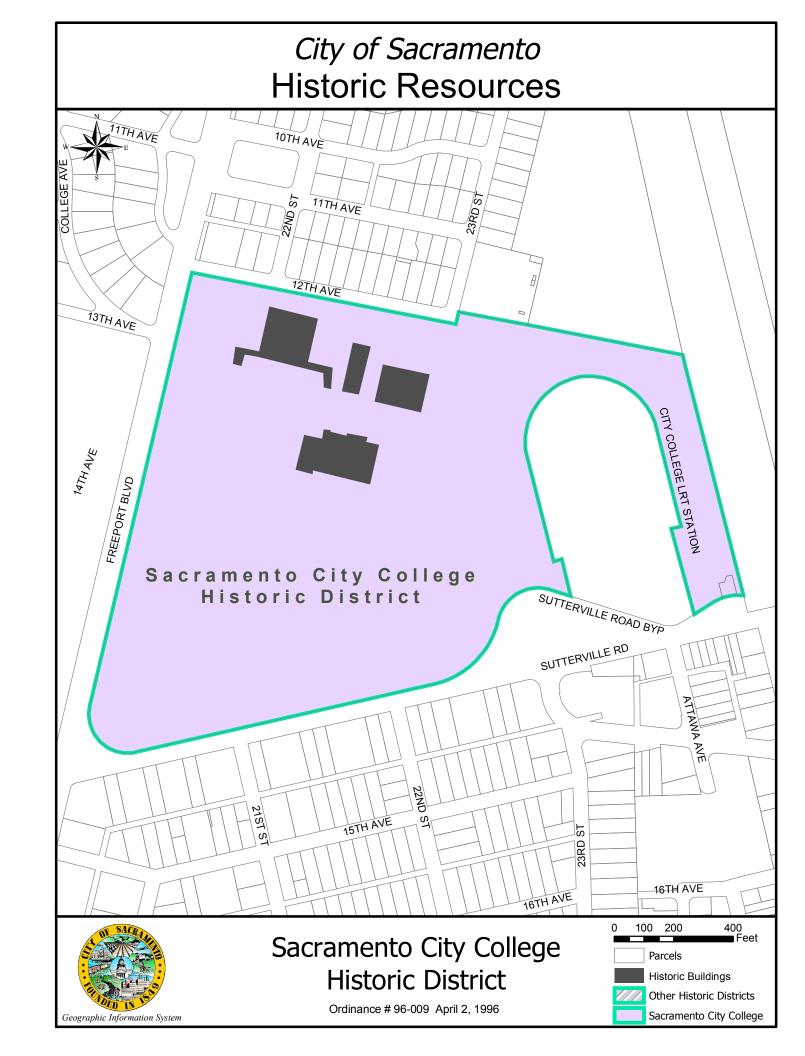
The boundaries of the District are naturally defined by the contours of the ridge for which the neighborhood is named. Below the ridge to the east is a large less cohesive neighborhood of bungalows and other post-1920 houses. The freeway runs near the natural southern boundary and industrial development begins above S Street near the natural northern boundary. On the west, the boundary line is drawn irregularly to include two important houses on the west side of 21st Street but to exclude the modern intrusions that have eroded the quality of the area. The square block at the northwest corner between S and T, 20th and 21st Streets, is bound on three sides by industrial land uses, and on the east by a part of Poverty Ridge which has suffered commercial intrusions on the east side of 21st Street.



R Street Historic District

The buildings within this District face R Street from 10th Street running east to 12th Street. The construction dates run from 1910 to 1930 with the use concentrated in warehousing, commercial distribution and light industrial.

Inasmuch as Sacramento's early development was so closely tied to the evolution of the railroads, those structures still remaining along the R Street tracks are of particular importance in reflecting this connection. Remaining railroad-related enclaves of structures are rare along the tracks. This grouping whose uses were related to railroad access and transportation needs reflect that important relationship. The boundaries are well defined by a change in building styles to the north and south and newer construction to the west and east.

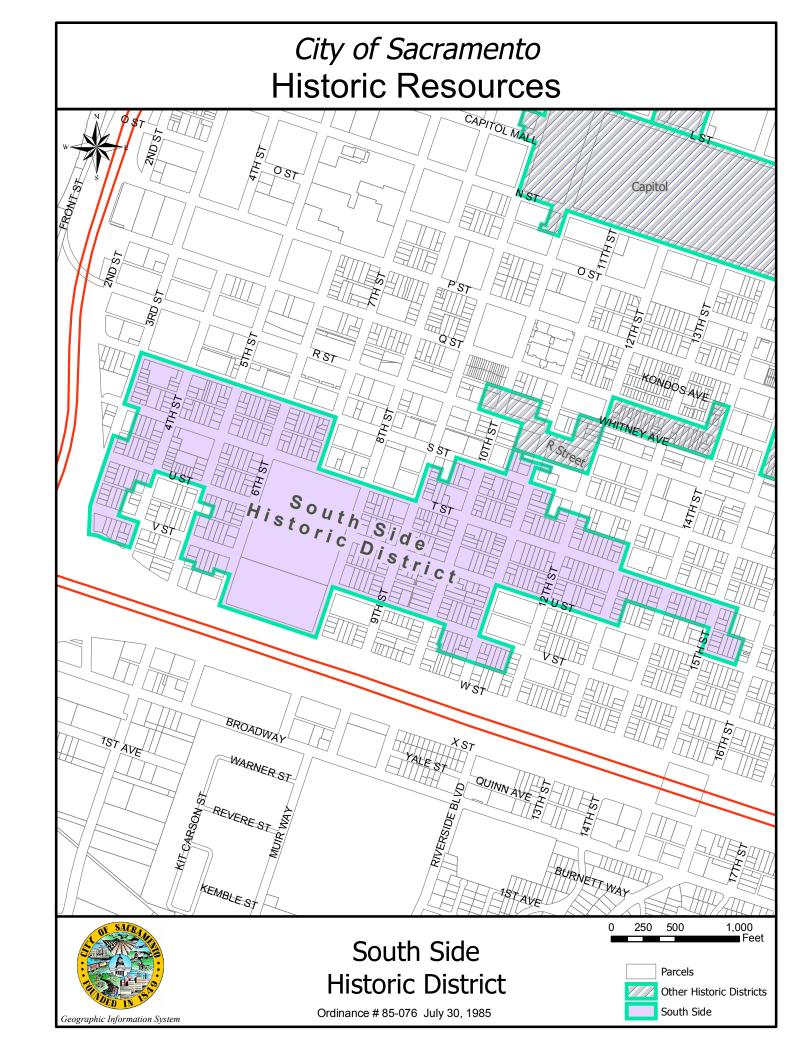


Sacramento City College Historic District

The Sacramento City College Historic District consists of five buildings, designed by Sacramento architect, Harry J. Devine, Sr., under the Public Works Administration (PWA) grants. The Annex, the first project, consisting of the Library and Classrooms building, the Gymnasium, and the Fine Arts Building, was built around a Quadrangle, already partially surrounded by the existing, now razed, Romanesque Revival buildings of the mid 1920's campus construction program. These new buildings were spaced among the existing ones. The other two buildings of the Historic District, the Engineering Technology Building (now the Fine Arts Center), and the Aeronautical Addition, were built two years later as part of the extensions, and are located to the east of the auditorium, not on the Quadrangle. Also included in the extensions were the Cafeteria and Student Management Building, and the Home Economics Building. The former lost its integrity with a 1963 addition, and the latter has been demolished and replaced.

All of the buildings have the PWA Moderne style mixed with elements of traditional revival styles. They are characterized by monolithic reinforced concrete elements softened by brick elements. The buildings are tied to one another stylistically, and by the materials and the repetition of design elements. While individually several of the buildings have had additions and alterations, both the individual buildings and the District as a whole retain integrity of location, design, materials, workmanship, feeling, and association. The setting has been altered by changes to the Quadrangle, the loss of the 1920's buildings, and the addition of the newer buildings.

Ordinance # 96-009 April 2, 1996



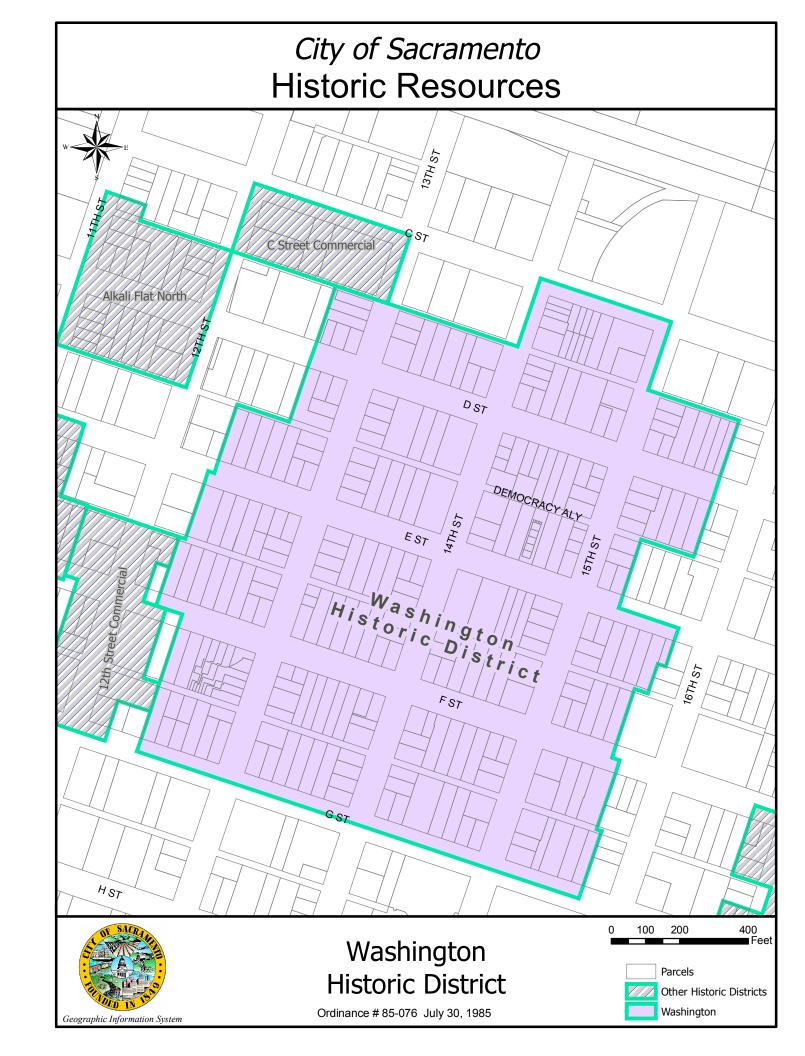
South Side Historic District

The South Side Historic District is the largest District in the City. But, it is linked by its relationship to the South Side Park itself, which divides the District into two distinct sub-areas. West of the Park is the largest unified area of predominantly simple high basement cottages in the Old City. Therefore, although there are many vacant lots and deteriorating structures, the neighborhood is largely free of modern intrusions. Many of these vacant or nearly vacant areas are included within the boundaries of the District, such as the northwest corner of this area along 3rd Street, because of a unit of landscaping and a historic continuity with the west.

Most of the houses are simple high basement cottages or high basement Queen Annes built for working-class tenants and owners between 1895 and 1905. The 400 block of T Street is the most complete block in the District and represents in microcosm the rest of the District. It is a block of several different styles all linked by high basements and in rhythm of spacing, height, scale, setback, materials, and texture.

The sub-area east of the Park is similar in its styles and building patterns although it is less easy to define and characterize. Rather than vacant lots, it has been intruded upon by modern apartments. Some of it was built somewhat later, and the general character of the buildings, although similar in style, are slightly larger and more ornamented for a more prosperous group of residents. Much of the District consists of simple high basement cottages but is frequently punctuated by larger houses in the Queen Anne and Colonial Revival styles. There are several large intrusions within the District itself as well as at its edges. which accounts for its irregular shape. The William Land School might be considered a secondary focal point after South Side Park. In the panhandle that stretches to the east, there are many bungalows including some very fine rows on 13th and U Streets. Although the styles of the buildings change and with them the directional expression, height, materials and texture, the neighborhood is linked by its tree lined streets. As the change of styles is from contiguous periods of time rather than by separate ones, it represents a neighborhood that was in a continuous process of building by similar kinds of people rather than sociologically distinct neighborhood.

The District is bounded roughly by the Freeway on the west and south, by industrial development above S Street, and by newer and less cohesive neighborhoods to the east and south.

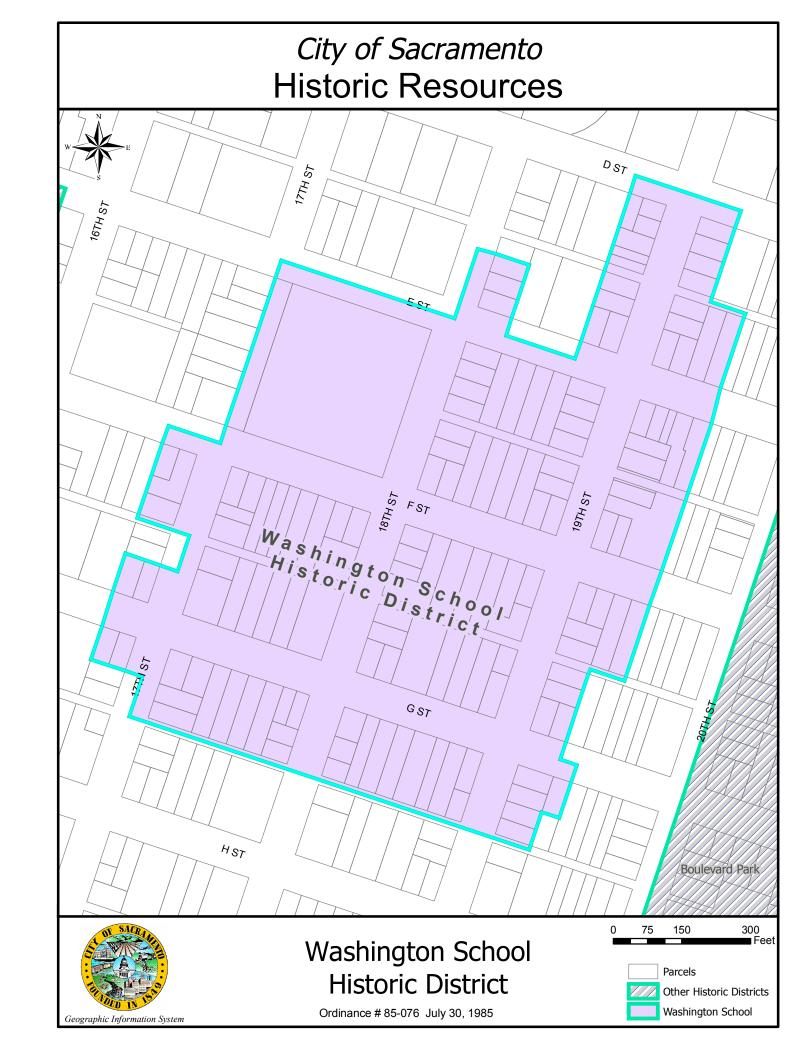


Washington Historic District

The Washington District covers a large area with a great many significant structures. The Historic District has suffered somewhat by intrusions of modern apartment buildings but it remains a cohesive neighborhood with some similarities to Alkali Flat.

The buildings date from the 1870's and 1880's, but there are a great many buildings from the 1890's and a number from the 1900's as well. Despite the very long period during which this area was built up, it retains a surprising visual coherence due to the distinctive qualities of Sacramento architecture. Chief among these is the persistence of the high basement buildings, which gives continuity to Italianate, Eastlake, Queen Anne, Colonial Revival, and a variety of vernacular building types over a period of 60 years. It is the high basement buildings in all its many stylistic clothing that provides the dominant fabric of this District. Perhaps the finest row of diverse high basement buildings in Sacramento is along F Street in the Washington District, culminating in the 1400 Block. Like Alkali Flat, the rows of high basement buildings are punctuated now and then by larger houses and apartments, which help to give definition and identity to the immediate surroundings. In another form which is typical of Sacramento, many of these apartments are designed in the manner of single-family houses so as not to disrupt visually the consistent character of the streets. Most of these buildings are on F and G and 13th Streets. The best example is perhaps at 1221-23 F. The majority of the buildings in the District were built for working-class families although there were more prosperous homes mixed in which like the apartment houses serve to give definition and identity to their immediate surroundings.

The Washington District Historic District is bound most distinctly on the west, east, and north by commercial spillover from 12th and 16th Streets, and by industries below the levee. On the south, the neighborhood once extended further but has been eroded by offices, commercial, and institutional land uses.

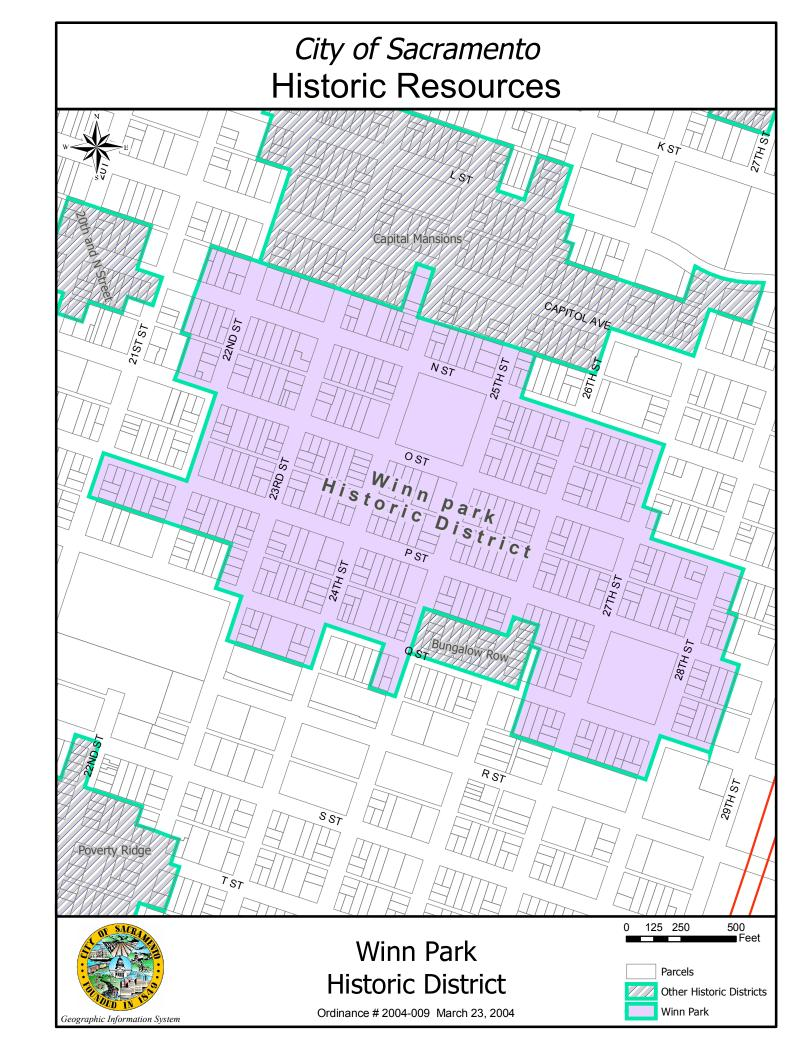


Washington School Historic District

The Washington School Historic District is similar to the other north side Historic Districts to the west in its general character, although it is also a transitional neighborhood architecturally. Like the others, it consists predominantly of working class cottages, but of a somewhat later date. There is also a mixture of larger and more imposing houses and apartments on F Street, which is the main artery of the neighborhood.

Construction began in significant numbers in the 1880's and continued through 1905 with the high basement Eastlakes, Queen Annes, Colonial Revivals, and vernacular buildings. After about 1905, there were Cube Types and Bungalows built in the eastern end , principally along F Street. The District has two principal focuses, one of them being the Washington School itself, which is fronted by impressive rows on F and 18th Streets. The large trees on the streets around the school give it further unity. The other focal point of the area is F Street, which runs past the school and has many larger houses and apartment buildings, which demonstrates an evolution in styles as the construction moved east. The mixture of newer styles here is nicely integrated with the predominant 19th century high basement structures because they are located principally in larger buildings on the main thoroughfare and in that way are highlighted and allowed to assert themselves.

The Washington School Historic District is bound on the north and east by the railroad and related industrial land uses. Its boundaries to the west and south are less distinct. The neighborhood used to extend in those directions but has been eroded by commercial spillover from 16th Street and modern apartments on the west and by office, commercial and institutional land uses on the south.



WINN PARK HISTORIC DISTRICT

The Contributing resources in this district are primarily residential with a variety of architectural styles reflecting the residential evolution of Sacramento from the late nineteenth century through the 1940s, an era when Sacramento was expanding its presence and character as a substantial twentieth-century city. The features and characteristic reflect the growth of a strong middle class in architectural styles in design and materials, extend from the late Queen Anne, through Colonial and Classical Revival themes, including the Period Revival styles of the 1930s and 1940s. The overall continuity of scale, size and landscaping that is particularly enhanced by its large street trees, generous street widths and front yard greenery is an important characteristic of the district.

Ordinance # 2004-009 March 23, 2004

House Number	Street	Street Type	Parcel Number	Status
1609	21ST	ST	007-0321-002	Contributing
1615	21ST	ST	007-0321-001	Vacant
1320	22ND	ST	007-0152-021	Contributing - Individual Landmark
1412	22ND	ST	007-0251-012	Contributing
1416	22ND	ST	007-0251-013	Contributing
1417	22ND	ST	007-0253-019	Contributing
1420	22ND	ST	007-0251-014	Contributing - Individual Landmark
1421	22ND	ST	007-0253-018	Non-Contributing
1430	22ND	ST	007-0251-015	Non-Contributing
1431	22ND	ST	007-0253-017	Non-Contributing
1511	22ND	ST	007-0254-002	Contributing
1515	22ND	ST	007-0254-001	Contributing
1525	22ND	ST	007-0254-021	Non-Contributing
1020	ZZIND	01	007-0204-021	Non Contributing
1608	22ND	ST	007-0321-010	Contributing
1611	22ND	ST	007-0323-002	Contributing
1614	22ND	ST	007-0321-011	Contributing
1615	22ND	ST	007-0323-001	Contributing
				C
1317	23RD	ST	007-0156-023	Contributing
1321	23RD	ST	007-0156-022	Contributing - Individual Landmark
1414	23RD	ST	007-0253-008	Contributing
1416	23RD	ST	007-0253-009	Contributing
1417	23RD	ST	007-0255-018	Non-Contributing
1418	23RD	ST	007-0253-010	Contributing - Individual Landmark
1421	23RD	ST	007-0255-017	Contributing
1500	23RD	ST	007-0254-010	Non-Contributing
1508	23RD	ST	007-0254-011	Contributing
1511	23RD	ST	007-0256-002	Non-Contributing
1514	23RD	ST	007-0254-012	Contributing
1515	23RD	ST	007-0256-001	Contributing
1516	23RD	ST	007-0254-013	Contributing
1517	23RD	ST	007-0256-027	Contributing
1520	23RD	ST	007-0254-014	Non-Contributing
1523	23RD	ST	007-0256-026	Contributing
1610	23RD	ST	007-0323-011	Contributing
1613	23RD 23RD	ST	007-0325-011	Contributing - Individual Landmark
1614	23RD 23RD	ST	007-0323-002	Contributing - Individual Landmark Contributing
1017	20110	01	007-0020-012	Contributing

UPDATED February 2007

129

1615	23RD	ST	007-0325-001	Non-Contributing
1616	23RD	ST	007-0323-013	Contributing
1619	23RD	ST	007-0325-021	Contributing
1620	23RD	ST	007-0323-014	Contributing
1624	23RD	ST	007-0323-015	Contributing
1630	23RD	ST	007-0323-016	Contributing
				-
1713	23RD	ST	007-0326-002	Contributing
1715	23RD	ST	007-0326-001	Contributing
1314	24TH	ST	007-0156-009	Non-Contributing
1316	24TH	ST	007-0156-010	Non-Contributing
1317	24TH	ST	007-0162-019	Non-Contributing
1321	24TH	ST	007-0162-018	Non-Contributing
1322	24TH	ST	007-0156-011	Non-Contributing
1412	24TH	ST	007-0255-009	Contributing - Individual Landmark
1414	24TH	ST	007-0255-010	Non-Contributing
1424	24TH	ST	007-0255-011	Non-Contributing
1500	24TH	ST	007-0256-010	Contributing
1504	24TH	ST	007-0256-011	Contributing
1508	24TH	ST	007-0256-012	Contributing
1512	24TH	ST	007-0256-029	Contributing
1513	24TH	ST	007-0262-002	Contributing
1514	24TH	ST	007-0256-030	Contributing
1515	24TH	ST	007-0262-001	Contributing
1516	24TH	ST	007-0256-015	Contributing
1517	24TH	ST	007-0262-020	Contributing
1522	24TH	ST	007-0256-016	Non-Contributing
1525	24TH	ST	007-0262-019	Contributing
1530	24TH	ST	007-0256-017	Non-Contributing
1611	24TH	ST	007-0331-002	Contributing
1614	24TH	ST	007-0325-010	Contributing
1615	24TH	ST	007-0331-001	Contributing
1616	24TH	ST	007-0325-011	Non-Contributing
1617	24TH	ST	007-0331-025	Contributing
1620	24TH	ST	007-0325-012	Contributing
1621	24TH	ST	007-0331-024	Contributing
1626	24TH	ST	007-0325-013	Contributing
1630	24TH	ST	007-0325-014	Contributing
1710	24TH	ST	007-0326-011	Contributing
1714	24TH	ST	007-0326-012	Non-Contributing

UPDATED February 2007

130

1316	25TH	ST	007-0162-009	Contributing - Individual Landmark
1317	25TH	ST	007-0164-023	Non-Contributing
1320	25TH	ST	007-0162-010	Contributing
1321	25TH	ST	007-0164-022	Non-Contributing
1330	25TH	ST	007-0162-011	Non-Contributing
				· ·
1409	25TH	ST	007-0263-002	Contributing
1415	25TH	ST	007-0263-001	Non-Contributing
1417	25TH	ST	007-0263-024	Contributing
	20	0.	007 0200 021	oonang .
1511	25TH	ST	007-0264-002	Contributing
1513	25TH	ST	007-0264-025	Contributing
1010	23111	31	007-0204-025	Contributing
1515	OFTLI	CT	007 0064 004	Contribution
1515	25TH	ST	007-0264-024	Contributing
1517	25TH	ST	007-0264-023	Contributing
1520	25TH	ST	007-0262-009	Non-Contributing
1521	25TH	ST	007-0264-022	Non-Contributing
1526	25TH	ST	007-0262-010	Contributing
1609	25TH	ST	007-0333-002	Contributing
1615	25TH	ST	007-0333-001	Contributing
1616	25TH	ST	007-0331-012	Non-Contributing
1618	25TH	ST	007-0331-013	Contributing
1624	25TH	ST	007-0331-014	Contributing
1630	25TH	ST	007-0331-015	Contributing
				-
1714	25TH	ST	007-0332-008	Non-Contributing
				C
1414	26TH	ST	007-0263-011	Contributing
1415	26TH	ST	007-0265-001	Non-Contributing
1416	26TH	ST	007-0263-012	Non-Contributing
1419	26TH	ST	007-0265-018	Contributing
1420	26TH	ST	007-0263-013	Contributing
1421	26TH	ST	007-0265-016	Non-Contributing
1425	26TH	ST	007-0205-010	_
				Contributing
1431	26TH	ST	007-0265-020	Contributing
1501	OCTLI	СТ	007 0066 000	Non Contribution
1501	26TH	ST	007-0266-003	Non-Contributing
1510	26TH	ST	007-0264-011	Contributing
1511	26TH	ST	007-0266-002	Contributing
1514	26TH	ST	007-0264-012	Contributing
1515	26TH	ST	007-0266-001	Contributing
1516	26TH	ST	007-0264-013	Contributing
1517	26TH	ST	007-0266-020	Contributing - Individual Landmark
1523	26TH	ST	007-0266-019	Contributing - Individual Landmark
1529	26TH	ST	007-0266-018	Contributing

UPDATED February 2007

131

1600	26TH	ST	007-0333-010	Contributing
1610	26TH	ST	007-0333-011	Contributing
1614	26TH	ST	007-0333-012	Contributing
				· ·
1400	27TH	ST	007-0265-009	Contributing - Individual Landmark
1412	27TH	ST	007-0265-010	Contributing
1416	27TH	ST	007-0265-011	Contributing
1430	27TH	ST	007-0265-012	Non-Contributing
		.		
1509	27TH	ST	007-0272-002	Non-Contributing
1515	27TH	ST	007-0272-001	Contributing
1516	27TH	ST	007-0266-010	Contributing
1517	27TH	ST	007-0272-023	Contributing
1520	27TH	ST	007-0272-023	Contributing
1525	27TH	ST	007-0272-022	Contributing
1528	27111 27TH	ST	007-0272-022	Contributing
1520	27 111	31	007-0200-012	Contributing
1608	27TH	ST	007-0335-011	Non-Contributing
1614	27111 27TH	ST	007-0335-011	Contributing
1618		ST		_
	27TH	ST	007-0335-013	Non-Contributing
1626	27TH	51	007-0335-014	Non-Contributing
1703	27TH	ST	007 0242 002	Non Contributing
			007-0342-003	Non-Contributing
1710	27TH	ST	007-0336-008	Contributing
1711	27TH	ST	007-0342-002	Non-Contributing
1714	27TH	ST	007-0336-009	Contributing
1715	27TH	ST	007-0342-001	Non-Contributing
4504	0.0711	0.7	007 0074 004	
1501	28TH	ST	007-0274-004	Contributing - Individual Landmark
1504	28TH	ST	007-0272-010	Contributing
1505	28TH	ST	007-0274-003	Vacant
1511	28TH	ST	007-0274-002	Vacant
1515	28TH	ST	007-0274-001	Contributing
1516	28TH	ST	007-0272-013	Contributing
1517	28TH	ST	007-0274-023	Contributing
1520	28TH	ST	007-0272-014	Contributing
1521	28TH	ST	007-0274-022	Non-Contributing
1601	28TH	ST	007-0343-004	Contributing - Individual Landmark
1605	28TH	ST	007-0343-003	Contributing
1611	28TH	ST	007-0343-002	Contributing
1613	28TH	ST	007-0343-001	Contributing
1617	28TH	ST	007-0343-024	Non-Contributing
1621	28TH	ST	007-0343-023	Non-Contributing
1625	28TH	ST	007-0343-022	Contributing
				<u>-</u>

UPDATED February 2007

132

1714	28TH	ST	007-0342-009	Non-Contributing
1714	28TH	ST	007-0342-012	Non-Contributing
2330	CAPITOL	AVE	007-0156-008	Contributing
2114	N	ST	007-0251-007	Contributing
2115	N	ST	007-0152-015	Contributing - Individual Landmark
2115	N	ST	007-0152-016	Contributing
2119	N	ST	007-0152-014	Contributing - Individual Landmark
2120	N	ST	007-0251-008	Non-Contributing
2122	N	ST	007-0251-009	Non-Contributing
2123	N	ST	007-0152-013	Contributing - Individual Landmark
2127	N	ST	007-0152-011	Contributing
2128	N	ST	007-0251-010	Contributing - Individual Landmark
2130	N	ST	007-0251-011	Contributing - Individual Landmark
2131	N	ST	007-0152-010	Contributing - Individual Landmark
				· ·
2200	N	ST	007-0253-001	Contributing - Individual Landmark
2204	N	ST	007-0253-002	Non-Contributing
2207	N	ST	007-0154-017	Non-Contributing
2208	N	ST	007-0253-003	Contributing - Individual Landmark
2213	N	ST	007-0154-016	Contributing - Individual Landmark
2214	N	ST	007-0253-004	Contributing
				S
2215	N	ST	007-0154-015	Contributing - Individual Landmark
2217	N	ST	007-0154-014	Contributing - Individual Landmark
2218	N	ST	007-0253-005	Contributing - Individual Landmark
2222	N	ST	007-0253-006	Non-Contributing
2227	N	ST	007-0154-013	Non-Contributing
2228	N	ST	007-0253-007	Contributing - Individual Landmark
				Ç
2300	N	ST	007-0255-001	Contributing
2301	N	ST	007-0156-021	Contributing - Individual Landmark
2304	N	ST	007-0255-002	Contributing
2305	N	ST	007-0156-020	Contributing
2308	N	ST	007-0255-003	Non-Contributing
2311	N	ST	007-0156-024	Non-Contributing
2312	N	ST	007-0255-004	Contributing - Individual Landmark
2315	N	ST	007-0156-026	Non-Contributing
2316	N	ST	007-0255-005	Non-Contributing
2320	N	ST	007-0255-006	Contributing
2321	N	ST	007-0156-015	Non-Contributing
2323	N	ST	007-0156-014	Non-Contributing
2326	N	ST	007-0255-007	Contributing - Individual Landmark
2327	N	ST	007-0156-013	Contributing
-				3

UPDATED February 2007

133

2330	N	ST	007 0255 009	Non Contributing
			007-0255-008	Non-Contributing
2331	N	ST	007-0156-012	Non-Contributing
2401	N	ST	007-0162-017	Contributing
2405	N	ST	007-0162-016	Contributing
2409	N	ST	007-0162-015	Contributing
2415	N	ST	007-0162-014	Contributing
2417	N	ST	007-0162-014	Contributing - Individual Landmark
2417	N	ST	007-0162-013	<u> </u>
				Contributing
2425	N	ST	007-0162-012	Non-Contributing
2431	N	ST	007-0162-011	Non-Contributing
2500	N	ST	007-0263-003	Non-Contributing
2501	N	ST	007-0164-021	Contributing - Individual Landmark
2504	N	ST	007-0263-004	Contributing - Individual Landmark
2505	N	ST	007-0164-020	Contributing
2510	N	ST	007-0263-005	Contributing
2514	N	ST	007-0263-006	Contributing
2518	N	ST	007-0263-007	Contributing
2522	N	ST	007-0263-007	Non-Contributing
		ST		Contributing - Individual Landmark
2526	N		007-0263-009	<u> </u>
2530	N	ST	007-0263-010	Contributing - Individual Landmark
2600	N	ST	007-0265-002	Contributing - Individual Landmark
2604	N	ST	007-0265-003	Contributing
2610	N	ST	007-0265-004	Non-Contributing
2616	N	ST	007-0265-005	Contributing
2618	N	ST	007-0265-006	Non-Contributing
2620	N	ST	007-0265-007	Non-Contributing
				3
2626	N	ST	007-0265-008	Non-Contributing
2630	N	ST	007-0265-009	Contributing
2117	0	ST	007-0251-017	Contributing
2125	0	ST	007-0251-017	Non-Contributing
2123	O	31	007-0251-010	Non-Contributing
2200	0	ST	007-0254-003	Contributing
2204	0	ST	007-0254-004	Contributing
2210	Ο	ST	007-0254-005	Contributing
2211	0	ST	007-0253-016	Contributing - Individual Landmark
2215	0	ST	007-0253-015	Contributing - Individual Landmark
2216	0	ST	007-0254-006	Non-Contributing
2219	0	ST	007-0253-014	Contributing - Individual Landmark
2220	O	ST	007-0254-007	Non-Contributing
2221	O	ST	007-0253-013	Contributing
2224	0	ST	007-0254-008	Non-Contributing
	J	.	00. 0201 000	

UPDATED February 2007

134

2225	0	ST	007-0253-020	Non-Contributing
2227	0	ST	007-0253-021	Non-Contributing
2228	0	ST	007-0254-009	Contributing
2229	0	ST	007-0253-011	Contributing
				3
2300	0	ST	007-0256-003	Contributing - Individual Landmark
2301	0	ST	007-0255-016	Contributing
2304	0	ST	007-0256-004	Non-Contributing
2305	0	ST	007-0255-015	Contributing
2308	0	ST	007-0256-005	Non-Contributing
				_
2308	0	ST	007-0256-006	Non-Contributing
2314	0	ST	007-0256-007	Non-Contributing
2315	0	ST	007-0255-014	Contributing
2318	0	ST	007-0256-008	Non-Contributing
2319	0	ST	007-0255-013	Contributing - Individual Landmark
2321	0	ST	007-0255-012	Contributing - Individual Landmark
2322	0	ST	007-0256-009	Contributing - Individual Landmark
2400	0	ST	007-0262-003	Non-Contributing
2406	0	ST	007-0262-004	Contributing
2408	0	ST	007-0262-005	Contributing
2414	0	ST	007-0262-006	Non-Contributing
2418	0	ST	007-0262-007	Non-Contributing
2430	0	ST	007-0262-008	Contributing
		•		
2500	0	ST	007-0264-003	Contributing
2501	0	ST	007-0263-021	Contributing
2504	0	ST	007-0263-021	Contributing
		ST	007-0263-020	_
2505	0			Contributing
2509	0	ST	007-0263-019	Non-Contributing
2510	0	ST	007-0264-005	Contributing
2511	0	ST	007-0263-018	Contributing
2512	0	ST	007-0264-006	Contributing
2514	0	ST	007-0264-007	Non-Contributing
2517	0	ST	007-0263-017	Contributing - Individual Landmark
2521	0	ST	007-0263-016	Non-Contributing
2524	0	ST	007-0264-008	Non-Contributing
2526	0	ST	007-0264-009	Contributing
2527	0	ST	007-0263-015	Contributing
2530	0	ST	007-0264-010	Contributing - Individual Landmark
2531	0	ST	007-0263-014	Contributing
				<u>-</u>
2600	0	ST	007-0266-003	Non-Contributing
2604	0	ST	007-0266-004	Non-Contributing
2608	0	ST	007-0266-005	Contributing
_500	•	J.	23. 0200 000	229

UPDATED February 2007

135

2609	0	ST	007-0265-015	Contributing
2610	Ο	ST	007-0266-006	Contributing - Individual Landmark
2615	0	ST	007-0265-014	Non-Contributing
2619	0	ST	007-0265-013	Contributing
2630	0	ST	007-0266-021	Contributing
	_			
2700	0	ST	007-0272-003	Contributing
2701	0	ST	007-0271-024	Contributing
2706	0	ST	007-0271-024	Contributing
2710		ST	007-0272-004	Non-Contributing
	0			
2712	0	ST	007-0272-027	Non-Contributing
2722	0	ST	007-0272-028	Non-Contributing
2728	0	ST	007-0272-009	Contributing
2100	Р	ST	007-0321-003	Contributing
2104	Р	ST	007-0321-004	Contributing
2110	Р	ST	007-0321-017	Contributing - Individual Landmark
2116	Р	ST	007-0321-018	Contributing
2118	Р	ST	007-0321-006	Non-Contributing
2120	Р	ST	007-0321-007	Non-Contributing
2124	Р	ST	007-0321-008	Contributing
2130	Р	ST	007-0321-009	Contributing
				· ·
2200	Р	ST	007-0323-003	Contributing
2204	Р	ST	007-0323-004	Contributing
2210	Р	ST	007-0323-005	Contributing
2211	P	ST	007-0254-020	Contributing
2214	Р	ST	007-0323-006	Contributing
2215	Р	ST	007-0254-019	Contributing
2216	Р	ST	007-0234-013	Contributing
2219	r P	ST	007-0325-007	Non-Contributing
2222	P	ST	007-0234-018	_
				Non-Contributing
2223	Р	ST	007-0254-017	Non-Contributing
2226	Р	ST	007-0323-009	Contributing
2227	P	ST	007-0254-016	Contributing
2229	Р	ST	007-0254-015	Contributing
2230	Р	ST	007-0323-010	Contributing
2300	Р	ST	007-0325-004	Non-Contributing
2301	Р	ST	007-0256-025	Non-Contributing
2305	Р	ST	007-0256-024	Non-Contributing
2308	Р	ST	007-0325-003	Non-Contributing
2311	Р	ST	007-0256-031	Non-Contributing
2312	Р	ST	007-0325-005	Non-Contributing
2319	Р	ST	007-0256-020	Contributing
				-

UPDATED February 2007

136

2320	Р	ST	007-0325-022	Non-Contributing
2321	Р	ST	007-0256-019	Non-Contributing
2327	Р	ST	007-0256-018	Contributing
2328	Р	ST	007-0325-009	Contributing
2331	Р	ST	007-0256-017	Non-Contributing
				G
2400	Р	ST	007-0331-003	Contributing
2401	Р	ST	007-0262-018	Contributing
2404	Р	ST	007-0331-004	Contributing
2405	Р	ST	007-0262-017	Contributing
2408	Р	ST	007-0331-005	Non-Contributing
2409	Р	ST	007-0262-015	Contributing
2409	Р	ST	007-0262-016	Contributing
2414	Р	ST	007-0331-006	Non-Contributing
2415	Р	ST	007-0262-014	Non-Contributing
2418	Р	ST	007-0331-007	Non-Contributing
2419	Р	ST	007-0262-013	Non-Contributing
2420	Р	ST	007-0331-028	Non-Contributing
2423	Р	ST	007-0262-012	Non-Contributing
2424	Р	ST	007-0331-027	Non-Contributing
2425	Р	ST	007-0262-011	Contributing - Individual Landmark
	•			
2500	Р	ST	007-0333-003	Contributing - Individual Landmark
2501	Р	ST	007-0264-021	Non-Contributing
2504	Р	ST	007-0333-004	Contributing
2507	Р	ST	007-0264-020	Contributing
2509	Р	ST	007-0264-019	Contributing
2510	Р	ST	007-0333-005	Contributing
2512	Р	ST	007-0333-006	Contributing
2515	Р	ST	007-0264-018	Non-Contributing
2518	Р	ST	007-0333-007	Non-Contributing
2519	Р	ST	007-0264-017	Contributing
2521	P	ST	007-0264-016	Contributing
2522	Р	ST	007-0333-008	Contributing
2525	Р	ST	007-0264-015	Non-Contributing
2526	Р	ST	007-0333-009	Contributing
2531	Р	ST	007-0264-014	Contributing
_00.	·	•	00. 020. 0	oong
2600	Р	ST	007-0335-003	Contributing - Individual Landmark
2601	Р	ST	007-0266-018	Contributing
2604	P	ST	007-0335-004	Contributing
2607	Р	ST	007-0266-017	Contributing - Individual Landmark
2608	Р	ST	007-0335-005	Contributing - Individual Landmark
2609	Р	ST	007-0266-016	Contributing - Individual Landmark
	•	<u>.</u> .	00. 0200 0.0	
2612	Р	ST	007-0335-006	Contributing
	÷	-·		· · · · · · · · · · · · · · · · · ·

UPDATED February 2007

137

2615	Р	ST	007-0266-015	Contributing
2616	Р	ST	007-0335-007	Contributing
2620	Р	ST	007-0335-008	Contributing
2621	Р	ST	007-0266-014	Contributing - Individual Landmark
2625	Р	ST	007-0266-013	Contributing - Individual Landmark
2626	Р	ST	007-0335-009	Contributing
2630	Р	ST	007-0335-010	Non-Contributing
	-			
2701	Р	ST	007-0272-021	Contributing
2705	P	ST	007-0272-021	Contributing
2711	P	ST	007-0272-020	Non-Contributing
				_
2717	Р	ST	007-0272-018	Contributing
2727	P -	ST	007-0272-017	Contributing
2729	Р	ST	007-0272-016	Non-Contributing
2731	Р	ST	007-0272-015	Contributing
2801	Р	ST	007-0274-021	Non-Contributing
2805	Р	ST	007-0274-020	Contributing
2808	Р	ST	007-0343-005	Contributing
2811	Р	ST	007-0274-019	Contributing
2812	Р	ST	007-0343-006	Contributing
2816	Р	ST	007-0343-007	Contributing
				ŭ
2300	Q	ST	007-0326-003	Contributing
2301	Q	ST	007-0325-020	Contributing
2304	Q	ST	007-0326-004	Contributing
2307	Q	ST	007-0325-019	Contributing - Individual Landmark
2310	Q	ST	007-0326-005	Vacant
2311	Q	ST	007-0325-018	Contributing
2313	Q	ST	007-0325-017	Contributing
				•
2314	Q	ST	007-0326-015	Non-Contributing
2315	Q	ST	007-0325-016	Contributing
2321	Q	ST	007-0325-015	Non-Contributing
2324	Q	ST	007-0326-009	Contributing
2330	Q	ST	007-0326-010	Contributing
2401	Q	ST	007-0331-023	Contributing
2405	Q	ST	007-0331-022	Contributing
2407	Q	ST	007-0331-021	Contributing
2409	Q	ST	007-0331-026	Non-Contributing
2417	Q	ST	007-0331-018	Non-Contributing
2423	Q	ST	007-0331-017	Non-Contributing
2425	Q	ST	007-0331-016	Non-Contributing
2426	Q	ST	007-0332-006	Contributing
				_
2430	Q	ST	007-0332-007	Contributing

UPDATED February 2007

138

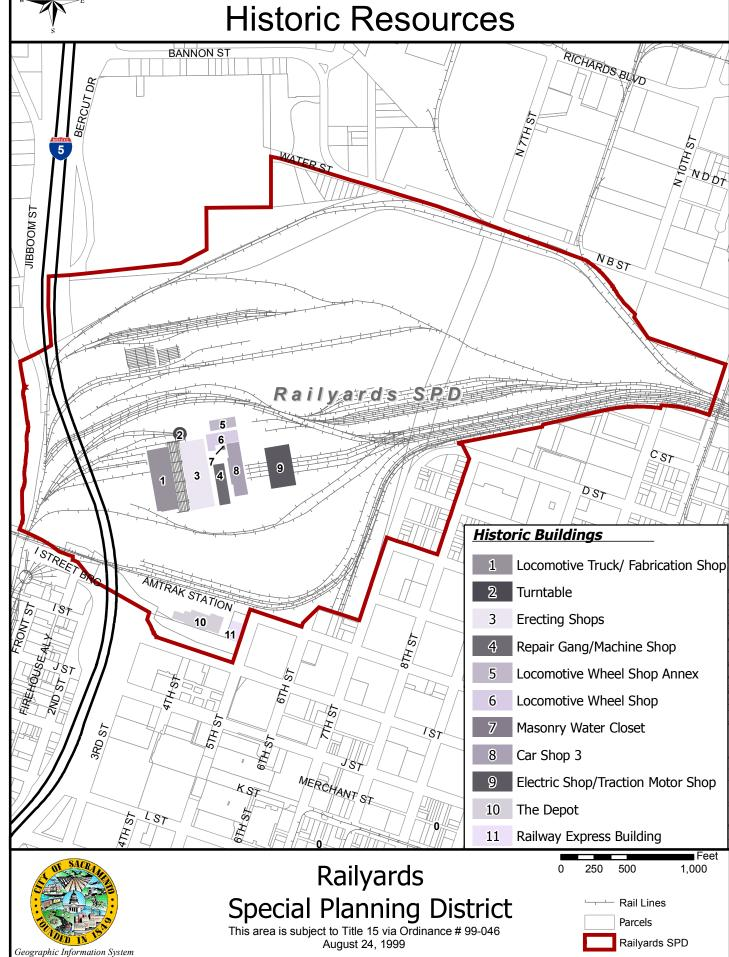
2612	Q	ST	007-0336-003	Contributing
2615	Q	ST	007-0335-017	Contributing
2616	Q	ST	007-0336-004	Contributing
2619	Q	ST	007-0335-016	Non-Contributing
2620	Q	ST	007-0336-005	Non-Contributing
2623	Q	ST	007-0335-015	Non-Contributing
2624	Q	ST	007-0336-006	Contributing
2630	Q	ST	007-0336-007	Non-Contributing
2631	Q	ST	007-0335-014	Non-Contributing
2706	Q	ST	007-0342-004	Non-Contributing
2710	Q	ST	007-0342-005	Contributing
2714	Q	ST	007-0342-006	Contributing
2718	Q	ST	007-0342-007	Contributing
2720	Q	ST	007-0342-008	Contributing
2724	Q	ST	007-0342-010	Contributing
2730	Q	ST	007-0342-011	Contributing
2801	Q	ST	007-0343-021	Non-Contributing
2809	Q	ST	007-0343-020	Contributing
2813	Q	ST	007-0343-019	Non-Contributing
2817	Q	ST	007-0343-018	Contributing
WINN PARK			007-0341-001	Contributing

139

2.3 Special Planning Districts, Survey Areas, and Individual Resources-Special Protection



City of Sacramento Historic Resources



Railyards Special Planning District

Sacramento's earliest commercial activities occurred in the vicinity of the confluence of the American and Sacramento Rivers. With the gold rush and the steady stream of riverboats, the Sacramento embarcadero became a very busy transshipment point and the town grew outward from the waterfront. The early years were plagued with floods through the marshy area immediately north of the central city. With the coming of the railroad, this open area in close proximity to the city was ideal for a terminus and during the 1860's, it was filled in. It became the western of the end of the transcontinental railroad and grew rapidly.

With the growth of the California economy, the railroad terminus became a major hub in western transportation. California agricultural production flowed out of California by rail and riverboat and products and people flowed into the Central Valley. The rail yards and the waterfront grew to keep pace with California's burgeoning economy and position in international commerce.

The rail yards became the major shops for the Southern Pacific Railroad. It contained the principal fabrication and repair facilities for the railroad and until early in World War II, it was the largest industrial site west of the Mississippi River. It was completely self-contained and was capable of everything from silver-plating the passenger car silver ware to construction of a locomotive from the ground up. In its heydays, the payroll exceeded 3,000 men. The western terminus also contained a large passenger depot and the railway Express Agency building.

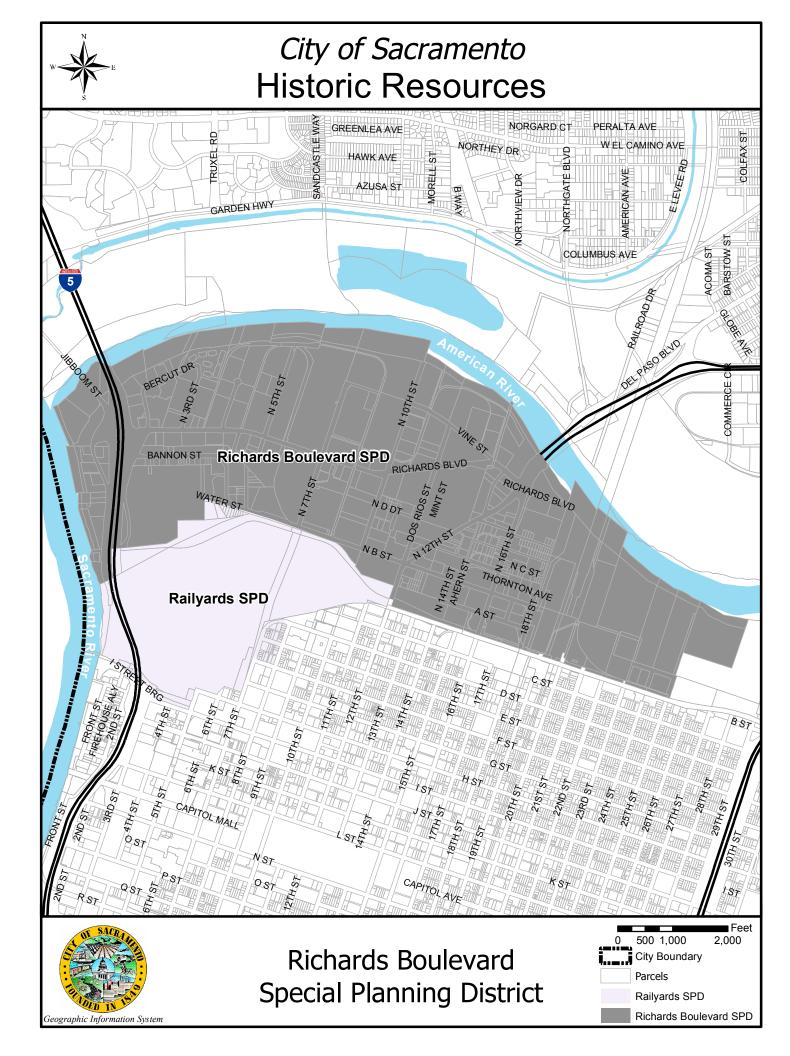
With the rise of airline travel after World War II and competition with the growing highway network, the railroad activity declined. The work in the shops was cut back with changeover to diesel electric locomotives and the passenger traffic fell. Sacramento water borne transportation activities were relocated to West Sacramento with the completion of the Sacramento River Deep Water Channel. And by the early 1970's, the completion of Interstate 5, between the old riverfront embarcadero and the rail yards cut off river to rail direct access.

Maintenance and operational activities have declined and changed. The old Depot has become the Amtrak Station and there is still freight traffic through the area. Amtrak has cross-country trains operating out of the Depot, but most of the passenger volume is commute traffic to and from the Bay Area, Stockton, and the Central Valley. There is local freight switching for some of the industries in the adjacent Richards Boulevard Historic District on the north side of the rail yards, but the rail activity is a shadow of its former self. The Railroad Depot and the Railway Express Agency buildings remain but are significantly under utilized.

Proposed Railyards Historic District Subject to Title 15 via Ordinance # 99-046, 96-062 August 24, 1999

Richards Boulevard Special Planning District

Note: The map on the next page is of the entire Special Planning District. The protected historic resources within this area are listed by address on the following pages.



Richards Blvd. Special Planning District Survey

An Historic and Architectural Survey was conducted within the Richards Boulevard Area for the purpose of identifying significant cultural resources. The Survey process included extensive historic research about and within the study area to gain an understanding of its past, its present evolution, and a context for the evaluation of its resources. This information will guide the planning process and help determine the opportunity or necessity for building or structure preservation within the area.

The survey utilized the given boundaries as delineated in the Boundary Map and according to criteria established by the City of Sacramento. This survey has identified and evaluated significant non-residential properties within the study area, constructed between 1839 (the first western settlement in Sacramento) and 1950. A wide range of resources was utilized in the preparation of historic documentation of inventory, historic background, and findings. Resources included original government documents and archives, personal and public histories, periodicals and publications, private documents and collections, and oral histories.

Criteria for Evaluation

Evaluation criteria utilized in this survey are those established by the National Register of Historic Places and by the city in its previous survey update. Evaluation criteria are based primarily upon associations of property with persons or events possessing a degree of local historic or cultural importance, or upon architectural values and/or noteworthy construction techniques, and utilize the National Register of Historic Places criteria, described as follows:

'The quality of significance in American history, architecture, archeology, and culture in districts, sites, buildings, structures, and objects that possess integrity of location, design, setting, materials, workmanship, felling, and association, and:

- A. that are associated with events that have made a significant contribution to the broad patterns of our history; or
- B. that are associated with the lives of persons significant in out past; or
- C. that embody the distinctive characteristics of a type, period, or method of construction, or that represent the work of a master, or that possess high artistic values, or that represent a significant and distinguishable entity whose components may lack individual distinction; or
- D. that have yielded, or may likely to yield, information important in prehistory or history.

Summary

The Richards Boulevard Project Area, as currently defined, encompasses the Southern Pacific Railyards as well as lands between the northern edge of the Old City grid and the American River. This area has experienced several events

Richards Blvd. Special Planning District Survey

over time that have shaped its current uses and conditions. This piece of land, nestled in a curve of the American River, has long been subject to floods and marshland conditions. Its location, adjacent to one of the West's largest industrial sites, has also limited its development for other than primary industrial uses. The structures found in the Area largely reflect that heritage and include attractive grouping of brick buildings used for industrial and warehouse functions.

Also located in the Area are a significant water filtration plant, an important former power generation and distribution facility, and the former city incinerator. In contrast, the Area additionally contains small and non-conforming neighborhoods of residential buildings. Though rather modest in size and design, the Dreher-Basler neighborhood represents a small residential island amid the busy thoroughfares, warehouses, industrial and light manufacturing structures, distribution companies, and transient population. These residential buildings are not treated in this report.

The social history of the Area includes, as well, an attraction to the transients, the homeless, and the seasonal agricultural workers that dates back to at least the Great Depression and the creation of Hoovervilles and hobo jungles in the Area and along the American River. This activity has been widespread throughout the area for a number of years, and appears to have affected land use and development patterns of the area to some extent, as well as that of the Gardenland area to the north across the American River. This tradition continues to the present, with some support agencies now located in the area to assist these groups of people.

Two potential districts appear to meet the criteria for listing in the National Register of Historic Places and the Sacramento Register: the Central Pacific/Southern Pacific Locomotive Works and the industrial area along North 16th Street, with its collection of attractive utilitarian brick buildings. The Sacramento City Waste Water Treatment Plant complex also appears to meet National Register of Historic Places eligibility criteria, as does the nearby former P.G. and E. Power Plant designed by Willis Polk. Some additional structures located within the Project Area appear to meet criteria for listing in the National Register of Historic Places and the Sacramento Register.¹

-

¹ Boghosian, Paula, "<u>Richards Boulevard Area Architectural and Historical Property Survey</u>," Prepared for the City of Sacramento. Revised September 2000.

Special Planning District: Richards Blvd. Architectural and Historical Property Survey

Landmarks

Address	APN	Other Identifiers
101 Bercut Drive	001-0210-023	Sacramento River Water Treatment Plant
Jibboom Street/Sacramento River		Jibboom St. Bridge/CalTrans#24C-22
I Street/Sacramento River		I Street Bridge/CalTrans Bridge #24-C/***
700 Dos Rios Boulevard	001-0082-001	Dos Rios School
Jibboom Street	001-0190-004/	Sacramento River Station B
	001-0190-012	
424 N. 7th Street	001-0020-045	Bercut-Richards Cannery/Lodi Mission Partners
311 N. 12th Street	001-0130-022	Acme Cabinet Shop
116 N. 16th Street	002-0051-002	Sacramento Pipe Works
200 N. 16th Street	001-0151-005	Sacramento Produce Terminal Building
470 N. 16th Street	001-0141-024	Mack Truck Int. Corp./Crest Carpet Co.
500 N. 16th Street	001-0130-009	Western Mach. Company-DEMOLISHED 3/2003
550 N. 16th Street	001-0103-001	International Harvester-DEMOLISHED 8/2003
1341 N. C Street	001-0130-007	Fire Station #14

North 16th Street Historic District

Contributing Structures

Address	APN	Other Identifiers
1615 Thornton Avenue	001-0152-017	
1600 N. A Street	002-0053-004	Del Monte/Calpack Cannery Warehouse
1601 N. A Street	002-0055-004	Del Monte/Blue Diamond Grower's Exchange
1401 N. C Street	001-0142-014	Triangle Produce/Polly Distributing
1501 N. C Street	001-0142-019	Triangle Produce
1515 N. C Street	001-0142-020	Triangle Produce/Admail West
1527 N. C Street	001-0142-014	Pacific Flooring Supply/Acme Beverage
1610-1620 N. C Street	001-0152-003	Cardinal Scale Company
116 N. 16th Street	002-0051-002	Sacramento Pipe Works
200 N. 16th Street	001-0151-005	Sacramento Produce Terminal Building
215-217 N. 16th Street	001-0153-001	Russell Brothers Company
221 N. 16th Street	001-0152-018	Ward Seed Company
235 N. 16th Street	001-0152-019	Western Body Company
83 N. 17th Street	002-0054-001	Capital Machine and Welding Works

^{***-}Listed on the National Register of Historic Places

2.4 Sacramento Register Nominations Pendingas of February 2007

SACRAMENTO REGISTER, Pending Landmark Nominations

None pending as of February 2007.

NATIONAL REGISTER OF HISTORIC PLACES-INCLUDING NATIONAL HISTORIC LANDMARKS AND STATE HISTORIC LANDMARKS

Office of Historic Preservation Listings in City of Sacramento as of December 2006

Listings are numerically/alphabetically by street address.

Note Right Column: CR=California Register

NR= National Register

California Points of Names Names 1 2 LA ROSE APAR 3 4 5 6 7 7 8 9 10 CALVIN E CROC 11 12 13 14 KUCHLER ROW 15 WHEELER HOU 16 CALIFORNIA ST 17 BLUE ANCHOR 18 CALIFORNIA ST 19 PUMPING STAT	California Points of Historical Interest as of December 2006 ST# Street Names 500 10TH ST LA ROSE APARTMENTS 502 10TH ST 504 10TH ST 508 10TH ST 510 10TH ST 520 10TH ST 520 10TH ST 521 10TH ST	ST#	Street	vear built			
	PARTMENTS	ST#	Street	vear built		r	
	PARTMENTS	001			7 7 7	CHL	CPHI
	PARTMENTS	200	10TH ST	1910	×		
		502	10TH ST	1905	×		
		504	10TH ST	1905			
		208	10TH ST	1883	×		
		512	10TH ST	1893			
		519	10TH ST	1911	×		
		520	10TH ST	1906			
		521	10TH ST	1910			
		524	10TH ST	1902			
	CROCKER HOUSE	530	10TH ST	1901	×		
		601	10TH ST	1905			
		604	10TH ST	1890	×		
		209	10TH ST	1905			
	ROW	809	10TH ST	1872			
	WHEELER HOUSES / KUCHLER ROW	612	10TH ST	1872	×		
	CALIFORNIA STATE CAPITOL COMPLEX	1000	10TH ST	1860		×	
	BLUE ANCHOR BLDG/CALIFORNIA FRUIT EXCHANGE/STATE OFFICE	1400	10TH ST		×		
	CALIFORNIA STATE CAPITOL		10TH ST	1869			
20	PUMPING STATION #2	915	11TH AVE	1914	×		
		315	11TH ST	1888			
21		317	11TH ST	1892	×		
22		401	11TH ST	1910			
23		405	11TH ST	1896			
24		409	11TH ST	1896			
25		411		1896			
26		415	11TH ST	1896			
27		511	11TH ST	1893			
28		515	11TH ST	1893			
59		517		1900			
30		009	11TH ST	1913			
31		612	11TH ST	1903	×		
32		614	11TH ST	1895	×		
		921	11TH ST	1925	×		
34 FRED MAS	FRED MASON-SHIRT STORE & FACTORY-FARLEY'S GROCERY/GOMEZ PR	528	12TH ST	1895	×		

	Names	#LS	Street	year built NR		CR (CHL C	CPHI
32	MERRIUM APARTMENTS		14TH ST	1913		×		
36	FIREHOUSE NO.3/ENGINE COMPANY NO.3 FIREHOUSE	1215	19TH ST	1893		×		
37			19TH ST	1900		×		
38	EDWARD P HOWE, JR HOUSE		21ST ST	1903	×	×		
36	SACRAMENTO CITY COLLEGE MUNICIPAL WATER TOWER	3581	23RD ST	1937		×		
40	SUTTER'S LANDING		28TH ST				×	
4		3460	2ND AVE			×		
42	WHAT CHEER HOUSE	106	2ND ST				×	
43	KING, BARROLL & CO	110	2ND ST			×		
44	HOWARD HOUSE	111	2ND ST			×		
45	NATIONAL HOTEL	112	2ND ST			×		
46	WINKLE BAKERY	114	2ND ST			×		
47	EBNER'S HOTEL	116	2ND ST				×	
48	LADY ADAMS BLDG	119	2ND ST	1852			×	
49	HARRIS BLDG	121	2ND ST			×		
20	FOSTER SALOON	906	2ND ST			×		
21	SCHROTH BLDG	806	2ND ST			×		
25	HALL, LUHRS & COMPANY	912	2ND ST			×		
23	BARNUM HOTEL	916	2ND ST			×		
24	BAKER - HAMILTON BLDG	924				×		
22	OUR HOUSE SALOON	926	2ND ST			×		
99	HEYWOOD BLDG	1001	2ND ST			×		
22	PONY EXPRESS TERMINAL/B F HASTINGS BUILDING	1006	2ND ST	1852			×	
28	ARCADE HOTEL	1008	2ND ST		×	×		
29	SMITH BLDG	1009	2ND ST			×		
09	ADAMS EXPRESS BLDG	1012	2ND ST	1853		×	~	
61	PIONEER TELEGRAPH STATION	1015	2ND ST				×	
62	SITE OF ORLEANS HOTEL	1018		1852			>	
63	CARPENTER BLDG	1019	2ND ST			×		
64	ST CHARLES STORE	1023	2ND ST			×		
9	UNION HOTEL	1026	2ND ST	1855		×		
99	MORSE BLDG	1027	2ND ST			×		
29	BANK EXCHANGE BUILDING	1030	2ND ST	1855	×	X		
89	DEMOCRATIC STATE JOURNAL	1100	2ND ST			×		
69	RIVETT-FULLER BLDG	1106	2ND ST			X		
20	GOODELLS CARPENTER SHOP	1110	2ND ST			×		

L	12		-		0	
	Names	,,	year built	Z Y Z	CK CH	CFI
71	SADDLE ROCK RESTAURANT					
72	SACRAMENTO ENGINE COMPANY #3	1120 2ND ST		×		
73	PACIFIC STABLES	1124 2ND ST		×		
74	CLARENDON HOTEL	1128 2ND ST		×		
22	THOMPSON-DIGGS COMPANY	1801 2ND ST	1912	×		
92	SKAGGS BUILDING #1	2ND ST				
22	SKAGGS BUILDING #2	2ND ST		×		
78	LATCHER BLDG	2ND ST		×		
79	CORNWALL BLDG	2ND ST				
80	FREY BLDG	2ND ST		×		
81	FRATT BLDG	2ND ST		×		
82	WESTERN HOTEL	2ND ST	1875		×	
83	D. O. MILLS BANK BUILDING	2ND ST	1853		×	
84	LEWIS BUILDING, WOODRUFF BUILDING	3440 3RD AVE	1915	×		
82		3450 3RD AVE		×		
98	PIONEER MUTUAL VOLUNTEER FIREHOUSE	917 3RD ST	1854		×	
87	ORIGINAL SACRAMENTO BEE BUILDING	1016 3RD ST	1857		×	
88	CALIFORNIA'S FIRST PASSENGER RAILROAD	3RD ST	1855		×	
88	FIRE STATION NO.6/OAK PARK FIRE STATION	3414 4TH AVE	1915	×		
06	DUNLAP'S DINING ROOM	4322 4TH AVE	1907	×		
91		4TH ST			×	
95	OLD FOLSOM POWERHOUSE- SACRAMENTO STATION A	601 6TH ST	1895	×	×	
93	SACRAMENTO HALL OF JUSTICE/SACRAMENTO CITY POLICE DEPT	813 6TH ST	1915	×		
94	SITE OF CONGREGATIONAL CHURCH		1849		×	
98	SACRAMENTO AFRICAN METHODIST EPISCOPAL CHURCH	715 7TH ST	1850	X	×	
96	PIONEER HALL	1009 7TH ST	1868	×		
26	MERCHANTS NATIONAL BANK OF SACRAMENTO	1015 7TH ST	1921	×		
86	SITE OF FIRST AND SECOND STATE CAPITOLS AT SACRAMENTO	7TH ST		×		
66	FIRST JEWISH SYNAGOGUE OWNED BY A CONGREGATION SITE	7TH ST	1852		×	
100		510 8TH ST	1881			
101		515 8TH ST	1896			
102	MESICK HOUSE		1894	×		
103		515 9TH ST	1911	×		
104			1849		×	
105		3312 BRADSHAW RD	1869	×		
106	SACRAMENTO CITY CEMETERY	900 BROADWAY	1850		×	

	Names	#LS	Street	vear built	NR	CR	CHL	CPHI
107	SACRAMENTO BANK BUILDING	∞	BROADWAY					
108	GLOBE MILLS HISTORIC DISTRICT		CST	1908		×		
109	CALPAK PLANT NO.11/DEL MONTE PLANT NO.11	1721	CST		×	×		
110	CALIFORNIA ALMOND GROWERS EXCHANGE;	1809	CST	1914			×	
111	WAREHOUSE		CST	1908		×		
112	ELEVATOR		CST	1908		×		
113	NORTH SILOS		CST	1908		×		
114	SOUTH SILOS		CST	1941		X		
115	CENTRAL/SQUARE SILOS		CST	1941		X		
116	BOILER		CST	1941		×		
117	DIEPENBROCK HOUSE	2315	CAPITOL AVE			×		
118	OLD TAVERN / SACRAMENTO BREWERY, SUTTER HOSPITAL PERSONNEL	2801	CAPITOL AVE		×	×		
119	CALIFORNIA STATE LIBRARY; LIBRARY & COURTS BUILDING	914	CAPITOL MALL	1928		×	×	
120	OFFICE BUILDING ONE	915	CAPITOL MALL	1925			×	
121	TOWER BRIDGE		CAPITOL MALL	1934		×		
122	CAPITOL EXTENSION DISTRICT/LIBRARY AND COURTS BUILDING		CAPITOL MALL			×		
123		1103	DST	1872	×	×		
124		1107	DST	1869		X		
125	ALKALI FLAT HOUSE	1111	DST	1877		X		
126		1120	DST	1893		X		
127	MARIA HASTINGS RESIDENCE AKA 1119 D ST	1123	DST			×		
128		1129	DST	1895		X		
129		1404	DST	1907		×		
130	ALKALI FLAT NORTH HISTORIC DISTRICT		DST	1860		X		
131	ANTON WAGNER DUPLEX	701	E ST	1869		X		
132	DALBY APARTMENTS	728	E ST			X		
133		729	E ST			×		
134		804	E ST			X		
135		806	EST	1893	×	×		
136		808		1893	×	X		
137		810			×	×		
138		006	E ST	1894	X	X		
139		906	E ST		×	×		
140		912			×	×		
141		916	E ST		×	×		
142		918		1868	×	×		
								Ī

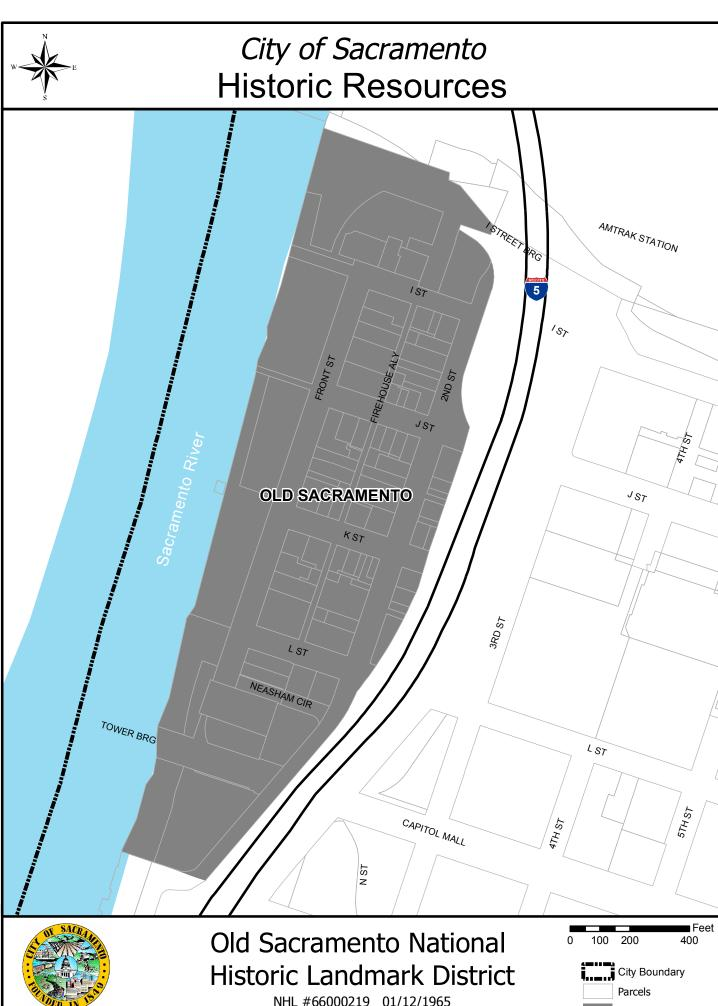
	Names	ST# Street	year built NR		CR CHL C	CPHI
143		922 E ST	1910	×		
144		1100 EST	1895	×		
145		1104 E ST	1910			
146		1110 EST	1893			
147	ALKALI FLAT WEST HISTORIC DISTRICT	EST	1860			
148	ALKALI FLAT CENTRAL HISTORIC DISTRICT	EST	1856			
150		719 FST	1860			
151		721 FST	1906	×		
152		805 FST	1914			
153		811 FST	1898	×		
154		813 FST	1897	×		
155		819 FST	1898	×		
156		821 FST	1898			
157		Щ	1898	×		
158		829 FST	1898			
159		1001 FST	1890			
160		1005 FST	1895			
161		1009 FST	1912)	
162	HUBBARD-UPSON HOUSE	1010 FST	1864		(
163		1015 FST			(
164		F	1865)	
165		1021 FST	1900			
166		1024 F ST	1869			
167		1026 FST	1910			
168	J. NEELY JOHNSON HOUSE	1029 FST	1853	×		
169		1105 FST	1902			
170			1864	×	\ \ \	
171			1900		(
172			1893		(
173			1894	×	(
174			1910	×	(
175		9978 FOLSOM BLVD	1912	×	(
176	C K MCCLATCHY SENIOR HIGH SCHOOL MAIN BUILDING		1936		\ \ \	
177	C K MCCLATCHY SENIOR HIGH SCHOOL 1938		1938			
178		FREEPORT		×		
179	C K MCCLATCHY SENIOR HIGH SCHOOL SIGN	3066 FREEPORT BLVD		^ ×		

Ra Na	Names	# <u></u> の	Street	year bullt	Ź	707	
180 SA	SACRAMENTO CITY COLLEGE/SACRAMENTO JUNIOR COLLEGE ANNEX	3835	FREEPORT BLVD	1928	×	×	
181 SA	SACRAMENTO CITY COLLEGE LIBRARY	3835	FREEPORT BLVD	1936	×	×	
182 SA	SACRAMENTO CITY COLLEGE MEN'S GYMNASIUM	3835	FREEPORT BLVD	1937	×	×	
183 SA	SACRAMENTO CITY COLLEGE AUDITORIUM, FINE ARTS BUILDING	3835	FREEPORT BLVD	1937	×	×	
184 SA	SACRAMENTO CITY COLLEGE ENGINEERING TECHNOLOGY BUILDING	3835	FREEPORT BLVD	1939	×	×	
185 SA	SACRAMENTO CITY COLLEGE AERONAUTICAL ADDITION	3835	FREEPORT BLVD	1939	×	×	
186 EA	EAGLE THEATER	922	FRONT ST		×	×	
	DELTA KING	1000	FRONT ST			×	
188 BR	BRANNAN BLDG 2; NEWTON BOOTH HOME SITE	1015	FRONT ST		×	×	
189 BC	BOOTH BLDG 1	1017	FRONT ST		×	×	
190 BC	BOOTH BLDG 2	1019	FRONT ST		×	×	
191 LE	LEGGETT ALE HOUSE	1023	FRONT ST		×	×	
192 UN	UNITED STATES HOTEL	1029	FRONT ST		×	×	
193 NE	NEW YORK DRUG STORE	1031	FRONT ST		×	×	
194 LA	LAMBARD FLOUR MILLS	1101	FRONT ST		×	×	
195 ST	STEVENS, CHESLEY & CO	1107	FRONT ST		×	×	
196 HII	HILL, CLARK & COMPANY	1109	FRONT ST		×	×	
197 SA	SACRAMENTO CRACKER COMPANY 1	1113	FRONT ST		×	×	
198 SA	SACRAMENTO CRACKER COMPANY 2	1115	FRONT ST		×	×	
199 SA	SACRAMENTO CRACKER COMPANY 3	1117	FRONT ST		×	×	
	BROOKLYN HOTEL	1119	-		×	×	
	STANFORD BROTHERS WAREHOUSE	1201	-		×	×	
202 CA	CAVERT BLDG	1207			×	×	
203 BC	BOYD & DAVIS		FRONT ST		×	×	
204 OL	OLD SACRAMENTO HISTORIC DISTRICT		FRONT ST	1851	×		
205 FIF	FIRST TRANSCONTINENTAL RAILROAD		FRONT ST	1863		×	
206 SI ⁻	SITE OF FIRST STAGE AND RAILROAD		FRONT ST			×	
207 FIF	FIRST TRANSCONTINENTAL RAILROAD - WESTERN BASE OF SIERRA	3645	FULTON AVE			×	
208 VA	VAN VOORHIES HOUSE	922	D ST	1869	×	×	
209 CF	CRANSTON-GEARY RESIDENCE	2101	G ST	1909	×	×	
210 SA	SACRAMENTO RIVER DOCKS COMPLEX / BUILDINGS #4635-37	1601	GARDEN HWY	1939		×	
211 RIV	RIVER MANSION		GRAND ISLAND RD				×
212 AR	ARTHUR SWEET HOUSE	2215	GROVE AVE	1924		×	
213 JU	JULIUS WETZLAR HOUSE	1021	HST	1871	×	×	
	CHARLES LAIS HOUSE	1301	HST	1896	×	×	
215 0	GOVERNORS MANSION/GALLATIN HOUSE	1530	HST	1898	×	×	

THE WINTERS HOUSE		Names	ST# Street	year	year built NR	CR	CHL CPHI
THE WINTERS HOUSE THE WINTERS HOUSE JOHN IT. GREENE HOUSEMARIA NICHOLAS RESIDENCE 3200 H ST BIG 4 BUILDING TIST BIG 4 BUILDING BIG 4 BUILDING TIST AMERICAN RALINAY EXPRESS BUILDING/RALINAY EXPRESS AGENCY SOUTHERN PACIFIC RALIROAD COMPANY'S SACRAMENTO DEPOT AMERICAN RALINAY EXPRESS BUILDING/RALINAY EXPRESS AGENCY SACRAMENTO CITY LIBRARY U S POST OFFICE/COURTHOUSE AND FEDERAL BUILDING SACRAMENTO CITY LIBRARY U S POST OFFICE/COURTHOUSE AND FEDERAL BUILDING SACRAMENTO CITY LIBRARY SACRAMENTO CITY LIBRARY TO SACRAMENTO WINON MAGNOIL SALOON PIONEER HALL AND BAKERY BLDG CORD TO COMPANY BUILDING/SALOON TABLES BLDG SACRAMENTO WINON MAGNOIL BANK OF D. O. MILLS & CO., SECURITY PACIFIC CAPITOL NATIONAL BANK, CROCKER NATIONAL BANK COOLOT COMPANY BUILDING/COMSTOCK BUILDING SACRAMENTO MASONIC TEMPLE ANTONAL GOLD BANK OF PROCE CEMETERY COOLOT COMPANY BUILDING/COMSTOCK BUILDING SACRAMENTO MASONIC TEMPLE SACRAMENTO MASONIC TEMPLE CHEVRA KADDISHA, HOME OF PEACE CEMETERY OVERTON BUILDING TO ST THORE BILDGE SACRAMENTO MASONIC TEMPLE SACRAMENTO BUILDING SACRAM	216	_		1878		×	
JOHN T. GREENE HOUSE/MARIA NICHOLAS RESIDENCE 111 IST BIG 4 BUILDING BIG 5 BUILDING BIG 5 BUILDING BIG 6 BUILDING BIG 6 BUILDING BIG 7 BUILDING BIG 8 BUILDING BIG 8 BUILDING BIG 9 BU	217	THE WINTERS HOUSE	2324 H ST	1890		×	
BIG 4 BUILDING	218	JOHN T. GREENE HOUSE/MARIA NICHOLAS R		191		×	
BIG A BUILDING	218				×	×	×
MICHEY SPICE MILL MICHANICS EXCHANGE 120 IST SOUTHERN PACIFIC RAILROAD COMPANY'S SACRAMENTO DEPOT AMERICAN RAILWAY EXPRESS AGENCY 431 IST AMERICAN RAILWAY EXPRESS BUILDING/RAILWAY EXPRESS AGENCY 431 IST AMERICAN RAILWAY EXPRESS BUILDING/RAILWAY EXPRESS AGENCY 431 IST AMERICAN RAILWAY EXPRESS BUILDING/RAILWAY EXPRESS AGENCY 431 IST ASCRAMENTO CITY LIBRARD 187 1	220				×	×	
MECHANICS EXCHANGE	221	l			×	×	
SOUTHERN PACIFIC RAILROAD COMPANY'S SACRAMEINTO DEPOT 401 IST AMERICAN RAILWAY EXPRESS BULDING/RAILWAY EXPRESS AGENCY 431 IST AMERICAN RAILWAY EXPRESS BULDING/RAILWAY EXPRESS AGENCY 431 IST SACRAMENTO CITY LIBRARY 187 187 I STREET BRIDGE / BRIDGE #24C-6 165 JST BRANNAN BLDG 1 106 JST BENANAN BLDG 1 177 JST BENANAN BLDG 1 177 JST BENANAN BLDG 1 171 JST BENANAN BLDG 1 171 JST BENANAN BAKERY BLDG 123 JST BENANAN BAKERY BLDG 123 JST LORDS RESTAURANT 125 JST LORDS RESTAURANT 127 JST HAINES BLDG 128 JST GREGORY BLDG 128 JST LORDS RESTAURANT 128 JST LORDS RESTAURANT BULDING SALOON 128 JST CAPITOL NATIONAL BANK, CROCKER NATIONAL BANK COOLOT COMPANY BUILDING STS JST CHEVER KAD	222	l	_		×	×	
AMERICAN RAILWAY EXPRESS BUILDING/RAILWAY EXPRESS AGENCY AMERICAN RAILWAY EXPRESS BUILDING SACRAMENTO CITY LIBRARY I STREET BRIDGE #24C-6 BRANNAN BLDG 1 YERNON-BRANNAN HOUSE BENANNAN BLDG 1 SACRAMENTO UNION WERNON-BRANNAN HOUSE BENANNAN BLDG 1 SACRAMENTO UNION MAGNOLIA SALOON HONEER HALL AND BAKERY BLDG RESTAURANT LORDS RESTAURANT HAINES BLDG GREGORY BLDG SAZERAC BUILDING AND BLUE WING SALOON TARACLERES HOTEL NATIONAL GOLD BANK OF D. O. MILLS & CO., SECURITY PACIFIC CAPITOL NATIONAL BANK CAPITOL NATIONAL BANK CAPITOL NATIONAL BANK CAPITOL NATIONAL BANK COCOLOT COMPANY BUILDING CAPITOL NATIONAL BANK COCUT COMPANY BUILDING SACRAMENTO MASONIC TEMPLE PUBLIC MARKET CHEVRA KADDISHA, HOME OF PEACE CEMETERY JEBOOM STREET BRIDGE/BRIDGE #24C-22 RIBBOOM STREET BRIDGE/BRIDGE #24C-22 RAIR KST CHENBERS & COMPANY DRESS CHENBERS & COMPANY DRESS CHENBERS & COMPANY DRESS THE HOUSE CALIFORNIA DYESS THE HOUSE CALIFORNIA DY HOUSE CALIFORNIA DY HOUSE CALIFORNIA DY HOUSE CALIFORNIA DY HOUSE CALIFORNIA DYESS THE HOUSE CALIFORNIA DY HOUSE CALIFORNIA DY HOUSE	223		_	192		×	
US POST OFFICE/COURTHOUSE AND FEDERAL BUILDING 801 IST	224	AMERICAN RAILWAY EXPRESS BUILDING/RAI		1920	× 9	×	
SACRAMENTO CITY LIBRARY SACRAMENTO CITY LIBRARY IST I STREET BRIDGE / BRIDGE #24C-6 10 1ST I STREET BRIDGE / BRIDGE #24C-6 10 1ST VERNON-BEANINAN HOUSE 112 JST BENNETT'S MASONIC HALL 117 JST SACRAMENTO UNION 121 JST MAGNOLIA SALOON 123 JST MADONEER HALL AND BAKERY BLDG 123 JST LORDS RESTAURANT 125 JST HAINES BLDG 128 JST GREGORY BLDG 128 JST ASAZERAC BUILDING AND BLUE WING SALOON 128 JST ARAZERAC BUILDING AND BLUE WING SALOON 128 JST ANTIONAL GOLD BANK OF D. O. MILLS & CO., SECURITY PACIFIC 631 JST CODIOT COMPANY BUILDING 801 JST CODIOT COMPANY BUILDING 900 JST CHEVRA KADDISHA, HOME OF PEACE CEMETERY 3230 JST CHEVRA KADDISHA, HOME OF PEACE CEMETERY 3230 JST CHEVRA KADDISHA, HOME OF PEACE CEMETERY 126 KST	225			193;		×	
STREET BRIDGE / BRIDGE #24C-6 BRANNAN BLDG 1 BRANNAN BLDG 1 BRANNAN HOUSE BERANNAN HOUSE BERANNAN HOUSE BENNETT'S MASONIC HALL BENNETT'S MASONIC TEMPLE BENDETT'S MASONIC TEMPLE BENDET SACRAMENTO UNION AGNOLLA SALOON 123	226			191		×	
BRANNAN BLDG 1 106 J ST VERNON-BRANNAN HOUSE 112 J ST BENNETT'S MASONIC HALL 17 J ST SACRAMENTO UNION 121 J ST MAGNOLIA SALOON 123 J ST PIONEER HALL AND BAKERY BLDG 124 J ST LORDS RESTAURANT 125 J ST HAINES BLDG 128 J ST GREGORY BLDG 128 J ST AZENACK BUILDING AND BLUE WING SALOON 131 J ST RAZEACE BUILDING AND BLUE WING SALOON 428 J ST NATIONAL GOLD BANK OF D. O. MILLS & CO., SECURITY PACIFIC 631 J ST NATIONAL GOLD BANK OF D. O. MILLS & CO., SECURITY PACIFIC 631 J ST CAPITOL NATIONAL BANK COOLOT COMPANY BUILDING 812 J ST RUHSTALLER BUILDING 1320 J ST CHEVRA KADDISHA, HOME OF PEACE CEMETERY 3230 J ST CHEVRA KADDISHA, HOME OF PEACE CEMETERY 3230 J ST J ST CHEVRA KADDISHA, HOME OF PEACE CEMETERY 3230 J ST OVERTON BUILDING 126	227		IST	191		×	
VERNON-BRANNAN HOUSE 112 JST BENNETT'S MASONIC HALL 17 JST BENNETT'S MASONIC HALL 12 JST BENNETT'S MASONIC HALL 12 JST MAGNAL SALDON 124 JST PIONEER HALL AND BAKERY BLDG 124 JST LORDS RESTAURANT 127 JST HAINES BLDG 128 JST GREGORY BLDG 12 JST GREGORY BLDG 12 JST SAZERAC BUILDING AND BLUE WING SALOON 13 JST CAPITOL NATIONAL BANK, CROCKER NATIONAL BANK 700 JST CAPITOL NATIONAL BANK, CROCKER NATIONAL BANK 10 JST CAPITOL NATIONAL BANK, CROCKER NATIONAL BANK 10 JST CADIOT COMPANY BUILDING/COMSTOCK BUILDING 812 JST SACRAMENTO MASONIC TEMPLE 1131 JST CHEVRAMENTO MASONIC TEMPLE 1230 JST CHEVRAMENTO WASONIC TEMPLE JST JST PUBLIC MARKET 12 JST CHEVRAMELE HOUSE - CALIFORNIA OVERLAND PONY EXPRESS	228				×	X	
BENNETT'S MASONIC HALL 117 JST SACRAMENTO UNION 121 JST MAGNOLIA SALOON 123 JST PIONEER HALL AND BAKERY BLDG 124 JST PIONEER HALL AND BAKERY BLDG 125 JST PAINES BLDG 128 JST AREGORY BLDG 128 JST SAZERAC BUILDING AND BLUE WING SALOON 131 JST TRAVELERS HOTEL 428 JST NATIONAL GOLD BANK OF D. O. MILLS & CO., SECURITY PACIFIC 631 JST CAPITOL NATIONAL BANK 700 JST COOLOT COMPANY BUILDING 812 JST COOLOT COMPANY BUILDING 900 JST SACRAMENTO MASONIC TEMPLE 900 JST PUBLIC MARKET 1230 JST CHEVRA KADDISHA, HOME OF PEACE CEMETERY 3230 JST OVERTON BUILDING 126 K ST FIVE MILE HOUSE - CALIFORNIA OVERLAND PONY EXPRESS ROUTE JST JIBBOOM STREET BRIDGE #24C-22 JST K ST SH KRESS & COMPANY DRESS A KRESS & COMPANY DRESS A KRESS & COMPANY DRESS	229				×	×	×
SACRAMENTO UNION 121 JST MAGNOLIA SALOON 123 JST PIONERER HALL AND BAKERY BLDG 124 JST LORDS RESTAURANT 125 JST HAINES BLDG 127 JST GREGORY BLDG 128 JST SAZERAC BUILDING AND BLUE WING SALOON 131 JST TRAVELERS HOTEL 428 JST NATIONAL BANK CROCKER NATIONAL BANK 201 JST CAPITOL NATIONAL BANK CROCKER NATIONAL BANK 700 JST COCLOT COMPANY BUILDING 812 JST SACRAMENTER 900 JST CHEVRA KADDISHA, HOME OF PEACE CEMETERY 1330 JST SACRAMENTER 1230 JST CHEVRA KADDISHA, HOME OF PEACE CEMETERY 3230 JST OVERTON BUILDING 128 JST FIVE MILE HOUSE - CALIFORNIA OVERLAND PONY EXPRESS ROUTE JED SMITH DR JIBBOOM ST REET BRIDGE/BRIDGE/BRIDGE/BRIDGE/BRIDGING/SUN BUILDING/SUN	230				×	×	
MAGNOLIA SALOON 123 JST PIONEER HALL AND BAKERY BLDG 124 JST LORDS RESTAURANT 125 JST HAINES BLDG 127 JST GREGORY BLDG 128 JST SAZERAC BUILDING AND BLUE WING SALOON 131 JST TRAVELERS HOTEL 428 JST NATIONAL BANK OF D. O. MILLS & CO., SECURITY PACIFIC 631 JST CAPITOL NATIONAL BANK CROCKER NATIONAL BANK 700 JST CAPITOL NATIONAL BANK CROCKER NATIONAL BANK 812 JST CADITOLAL ROLLDING 812 JST COOLOT COMPANY BUILDING 900 JST SACRAMENTO MASONIC TEMPLE 1330 JST PUBLIC MARKET 1230 JST CHEVRA KADDISHA, HOME OF PEACE CEMETERY 3230 JST OVERTON BUILDING 1230 JST PENDERGAST STORE 126 K ST OCHSNER BUILDING/SUN BUILDING 717 K ST SH KRESS & COMPANY DRESS 128 K ST	231			185	×	×	×
124 JST	232				×	×	
LORDS RESTAURANT 125 J ST HAINES BLDG 127 J ST GREGORY BLDG 128 J ST SAZERAC BUILDING AND BLUE WING SALOON 131 J ST TRAVELERS HOTEL 428 J ST NATIONAL GOLD BANK OF D. O. MILLS & CO., SECURITY PACIFIC 631 J ST CAPITOL NATIONAL BANK 700 J ST COLOT COMPANY BUILDING 812 J ST COLOT COMPANY BUILDING 900 J ST COLOT COMPANY BUILDING 1131 J ST COLOT COMPANY BUILDING 1131 J ST CHEVRA KADDISHA, HOME OF PEACE CEMETERY 3230 J ST OVERTON BUILDING 1230 J ST GIEVER ANDISHA, HOME OF PEACE CEMETERY 3230 J ST OVERTON BUILDING 126 K ST SHENDERGAST STORE COLSTONE 126 COLSTONE 126 K ST COLSTONE 1277 K ST	233			185		X	
GREGORY BLDG 127 JST GREGORY BLDG SAZERAC BUILDING AND BLUE WING SALOON 131 JST TRAVELERS HOTEL 428 JST NATIONAL GOLD BANK OF D. O. MILLS & CO., SECURITY PACIFIC 631 JST CAPITOL NATIONAL BANK, CROCKER NATIONAL BANK 812 JST COOLOT COMPANY BUILDING 812 JST RUHSTALLER BUILDING 800 JST SACRAMENTO MASONIC TEMPLE 900 JST PUBLIC MARKET 1230 JST CHEVRA KADDISHA, HOME OF PEACE CEMETERY 3230 JST OVERTON BUILDING JST JST FIVE MILE HOUSE - CALIFORNIA OVERLAND PONY EXPRESS ROUTE JST JIBBOOM STREET BRIDGE/ BRIDGE #24C-22 JBBOOM ST PENDERGAST STORE JST OCHSINER BUILDING/SUN BUILDING 717 K ST SH KRESS & COMPANY DRESS ROWERSS & COMPANY DRESS RAST	234				×	×	
GREGORY BLDG 128 JST SAZERAC BUILDING AND BLUE WING SALOON 131 JST TRAVELERS HOTEL 428 JST NATIONAL GOLD BANK OF D. O. MILLS & CO., SECURITY PACIFIC 631 JST CAPITOL NATIONAL BANK, CROCKER NATIONAL BANK 700 JST COOLOT COMPANY BUILDING/COMSTOCK BUILDING 812 JST RUHSTALLER BUILDING 900 JST SACRAMENTO MASONIC TEMPLE 1131 JST PUBLIC MARKET 1230 JST CHEVRA KADDISHA, HOME OF PEACE CEMETERY 3230 JST OVERTON BUILDING JST JST FIVE MILE HOUSE - CALIFORNIA OVERLAND PONY EXPRESS ROUTE JED SMITH DR JIBBOOM STREET BRIDGE/BRIDGE #24C-22 JBBOOM ST PENDERGAST STORE 126 K ST OCHSNER BUILDING/SUN BUILDING 717 K ST SH KRESS & COMPANY DRESS R KRESS & COMPANY DRESS R KRESS & COMPANY DRESS	235				×	×	
SAZERAC BUILDING AND BLUE WING SALOON 131 J ST TRAVELERS HOTEL 428 J ST NATIONAL GOLD BANK OF D. O. MILLS & CO., SECURITY PACIFIC 631 J ST CAPITOL NATIONAL BANK, CROCKER NATIONAL BANK 700 J ST COCLOT COMPANY BUILDING 812 J ST COCLOT COMPANY BUILDING 900 J ST RUHSTALLER BUILDING 1131 J ST PUBLIC MARKET 1230 J ST CHEVRA KADDISHA, HOME OF PEACE CEMETERY 3230 J ST OVERTON BUILDING J ST J ST FIVE MILE HOUSE - CALIFORNIA OVERLAND PONY EXPRESS ROUTE J ST JIBBOOM ST J ST PENDERGAST STORE J ST OCHSINER BUILDING/SUN BUILDING 717 K ST SH KRESS & COMPANY DRESS R KRESS & COMPANY DRESS R KRESS & COMPANY DRESS	236				×	×	
TRAVELERS HOTEL 428 JST NATIONAL GOLD BANK OF D. O. MILLS & CO., SECURITY PACIFIC 631 JST CAPITOL NATIONAL BANK 700 JST COOLOT COMPANY BUILDING/COMSTOCK BUILDING 812 JST RUHSTALLER BUILDING 900 JST SACRAMENTO MASONIC TEMPLE 1131 JST PUBLIC MARKET 1230 JST CHEVRA KADDISHA, HOME OF PEACE CEMETERY 3230 JST OVERTON BUILDING JST JST FIVE MILE HOUSE - CALIFORNIA OVERLAND PONY EXPRESS ROUTE JED SMITH DR JIBBOOM ST JED SMITH DR PENDERGAST STORE LIZE K ST OCHSINER BUILDING/SUN BUILDING 717 K ST SH KRESS & COMPANY DRESS RABESS & COMPANY DRESS	237				×	×	
NATIONAL GOLD BANK OF D. O. MILLS & CO., SECURITY PACIFIC 631 J ST CAPITOL NATIONAL BANK, CROCKER NATIONAL BANK 700 J ST COOLOT COMPANY BUILDING/COMSTOCK BUILDING 812 J ST RUHSTALLER BUILDING 900 J ST SACRAMENTO MASONIC TEMPLE 1131 J ST PUBLIC MARKET 1230 J ST CHEVRA KADDISHA, HOME OF PEACE CEMETERY 3230 J ST OVERTON BUILDING J ST J ST FIVE MILE HOUSE - CALIFORNIA OVERLAND PONY EXPRESS ROUTE J ST JIBBOOM STREET BRIDGE/ BRIDGE #24C-22 J ST PENDERGAST STORE 126 K ST OCHSNER BUILDING/SUN BUILDING 717 K ST S. H. KRESS, COMPANY DRESS RABESS, COMPANY DRESS	238	TRAVELERS HOTEL		191,	4 X	X	
CAPITOL NATIONAL BANK, CROCKER NATIONAL BANK COOLOT COMPANY BUILDING/COMSTOCK BUILDING RUHSTALLER BUILDING SACRAMENTO MASONIC TEMPLE PUBLIC MARKET CHEVRA KADDISHA, HOME OF PEACE CEMETERY OVERTON BUILDING FIVE MILE HOUSE - CALIFORNIA OVERLAND PONY EXPRESS ROUTE JIBBOOM STREET BRIDGE/ BRIDGE #24C-22 PENDERGAST STORE OCHSNER BUILDING/SUN BUILDING S. H. KRESS, & COMPANY DRESS R18 K ST	239	NATIONAL GOLD BANK OF D. O. MILLS & CO.,		191	2	X	
COOLOT COMPANY BUILDING/COMSTOCK BUILDING RUHSTALLER BUILDING SACRAMENTO MASONIC TEMPLE PUBLIC MARKET CHEVRA KADDISHA, HOME OF PEACE CEMETERY OVERTON BUILDING FIVE MILE HOUSE - CALIFORNIA OVERLAND PONY EXPRESS ROUTE JIBBOOM STREET BRIDGE/ BRIDGE #24C-22 PENDERGAST STORE OCHSNER BUILDING/SUN BUILDING S. H. KRESS, COMPANY DRESS RAB KST RAB KS	240	CAPITOL NATIONAL BANK, CROCKER NATION		191	2	X	
RUHSTALLER BUILDING 900 J ST SACRAMENTO MASONIC TEMPLE 1131 J ST PUBLIC MARKET 1230 J ST CHEVRA KADDISHA, HOME OF PEACE CEMETERY 3230 J ST OVERTON BUILDING J ST FIVE MILE HOUSE - CALIFORNIA OVERLAND PONY EXPRESS ROUTE JED SMITH DR JIBBOOM STREET BRIDGE #24C-22 JIBBOOM ST PENDERGAST STORE 126 K ST OCHSNER BUILDING/SUN BUILDING 717 K ST S. H. KRESS & COMPANY DRESS R K RESS R K ST	241		٦	185		×	
SACRAMENTO MASONIC TEMPLE 1131 JST PUBLIC MARKET 1230 JST CHEVRA KADDISHA, HOME OF PEACE CEMETERY 3230 JST OVERTON BUILDING JST FIVE MILE HOUSE - CALIFORNIA OVERLAND PONY EXPRESS ROUTE JED SMITH DR JIBBOOM STREET BRIDGE/BRIDGE #24C-22 JIBBOOM ST PENDERGAST STORE 126 K ST OCHSNER BUILDING/SUN BUILDING 717 K ST S. H. KRESS & COMPANY DRESS 848 K ST	242		J	189	X 8	×	
CHEVRA KADDISHA, HOME OF PEACE CEMETERY CHEVRA KADDISHA, HOME OF PEACE CEMETERY OVERTON BUILDING FIVE MILE HOUSE - CALIFORNIA OVERLAND PONY EXPRESS ROUTE JIBBOOM STREET BRIDGE #24C-22 PENDERGAST STORE OCHSNER BUILDING/SUN BUILDING S. H. KRESS, COMPANY DRESS	243		٦	191	X 8	×	
CHEVRA KADDISHA, HOME OF PEACE CEMETERY OVERTON BUILDING FIVE MILE HOUSE - CALIFORNIA OVERLAND PONY EXPRESS ROUTE JIBBOOM STREET BRIDGE #24C-22 PENDERGAST STORE OCHSNER BUILDING/SUN BUILDING S. H. KRESS, COMPANY DRESS	244			192;	3	×	
OVERTON BUILDING FIVE MILE HOUSE - CALIFORNIA OVERLAND PONY EXPRESS ROUTE JIBBOOM STREET BRIDGE #24C-22 PENDERGAST STORE OCHSNER BUILDING/SUN BUILDING S. H. KRESS & COMPANY DRESS	245	CHEVRA KADDISHA, HOME OF PEACE CEMET		1850	С		X
FIVE MILE HOUSE - CALIFORNIA OVERLAND PONY EXPRESS ROUTE JED SMITH DR JIBBOOM ST JIBBOOM ST PENDERGAST STORE OCHSNER BUILDING/SUN BUILDING S. H. KRESS, COMPANY DRESS	246		JST				×
JIBBOOM STREET BRIDGE/ BRIDGE #24C-22JIBBOOM STPENDERGAST STORE126K STOCHSNER BUILDING/SUN BUILDING717K STS. H. KRESS & COMPANY DRESS	247	FIVE MILE HOUSE - CALIFORNIA OVERLAND PONY	JED SMITH	DR			×
PENDERGAST STORE OCHSNER BUILDING/SUN BUILDING S. H. KRESS & COMPANY DRESS	248		JIBBOOM S		1	×	
OCHSNER BUILDING/SUN BUILDING S H KRESS & COMPANY DRESS	248		メ		×	×	
N H KRESS & COMPANY DRESS	250		ㅗ	190,	4	×	
G (1) (1) (1) (1) (1) (1) (1) (1) (1) (1)	251	S. H. KRESS & COMPANY, DRESS	818 K ST	1931	1	×	

HALE BROTHERS & COMPANY / RIVER CITY BANK 826 K ST 1881 HAND GOMERY WARD CO., DEPARTMENT OF REHABILITATION 1024 K ST 1910 HOTEL REGIS 1024 K ST 1910 X HOTEL REGIS 1031 K ST 1940 X STATE INDIANN MUSEUM 2718 K ST 1940 X FASTER NADAL 2718 K ST 1940 X SUTTER'S FORT. 1887 K ST 1870 X SUTTER'S FORT. 1871 1870 X ASTATE INSCRIPTOR 1 ST 1870 X CARRY, J. C., HOUSE DELINER 2 ST MONTGOMERY WY 1922 X STATIONDELATIROD HOUSE STANFORD-LATIROD HOUSE 1720 N ST 1837 X BUSINESS & PROFESSIONAL BULIDING, CONSININER AFFAIRS BLDG 1720 N ST 1837 </th <th></th> <th>Names</th> <th>#LS</th> <th>Street</th> <th>vear built</th> <th>NR</th> <th>CR (</th> <th>CHI</th> <th>CPHI</th>		Names	#LS	Street	vear built	NR	CR (CHI	CPHI
MONITGOMERY WARD CO., DEPARTMENT OF REHABILITATION 1024 KST 1910 XIMONITGOMERY WARD CO., DEPARTMENT OF REHABILITATION 1024 KST 1910 XIMONITGOMERY WARD CO., DEPARTMENT OF REHABILITATION 1031 KST 1910 XIMONITERS FORT 1920 XIMONITERS FORT 1920 XIMONITERS FORT 1920 XIMONITERS FORT 1871 XIMONITERS FORT 1871 XIMONITERS FORT 1872 XIMONITERS FORT 1872 XIMONITERS FORT 1872 XIMONITERS FORT 1872 XIMONITERS FORT 1873 XIMONITERS FORT 1874 XIMONITERS FORT 1874 XIMONITERS FORT 1874 XIMONITERS REPRESSIVANE BULLDING, CONSUMER AFFAIRS BLDG 1720 XIMONITERS REPRESSIVANE BULLDING, CONSUMER AFFAIRS BLDG 1720 XIMONITGOMERY WY 1922 XIMONITERS & PROFESSIVANE BULLDING, CONSUMER AFFAIRS BLDG 1720 XIMONITGOMERY WY 1925 XIMONITGOMERY WY XIMONITGOMERY WY XIMONITGOMERY WY XIMONITGOMERY WY XIMONITGOMERY WY XIMONITG	252	BROTHERS & COMPANY / RIVER CITY B	2	KST					
MOTHER REGIS	253	MONTGOMERY WARD CO., DEPARTMENT OF		KST	1936		×		
MOMP & YOERK BUILDING, RANSOHOFFS 1931 K ST 1940	254	l		KST	1911		×		
EASTER INDIAN MUSEUM 2718 K ST 1940 EASTERN STAR HALL 2718 K ST 1925 X EMPIRE HOUSE SUTTER'S FORT, NEW HELVETIA 1871 1830 X SUTTER'S FORT, NEW HELVETIA 1871 1830 X CAPITAL PARK L ST 1870 X STATE INSECTARY L ST 1800 X THEODORE JUDHA SCHOOL L ST 1808 X THEODORE JUDHA SCHOOL L ST 1808 X THEODORE JUDHA SCHOOL UNIT #1 2761 MONTGOMERY WY 1922 X CARLY, J. C., GARAGE 800 N ST AND X CARLY, J. C., GARAGE 800 N ST 1857 X CARLY, J. C., GARAGE 800 N ST 1830 X CARLY, J. C., GARAGE 800 N ST 1837 X CARLY, J. C., GARAGE 800 N ST 1830 X CARLY, J. C., GARAGE 800 N ST 4830 X CAR	255			KST	1910		×		
EMPIRE HOUSE CAPITAL PARK	256			K ST	1940		×	×	
EMPIRE HOUSE K ST K ST K ST X X SULTERS FORT; NEW HELVETIA 1 L ST 1870 X X CAPITAL PARK 1 L ST 1870 X X STATE INSECTARY 1 L ST 1870 X X STATE NACHOCE JUDAH SCHOOL 1 L ST 1870 X X THEODORE JUDAH SCHOOL UNIT #1 2 THEODORE JUDAH SCHOOL UNIT #1 2 THEODORE JUDAH SCHOOL UNIT #1 3919 MCKINLEY BLVD 1937 X X CARLY, J. C., GARAGE 2 L ANDER CARAGE 2 TM MONTGOMERY WIND SCANDINGRAPH WIND SCALL TRANS BUILDING 1720 N ST 1839 X X STANFORD-LATHROP HOUSE: STANFORD HOUSE 800 N ST 1839 X X BUSINESS & PROFESSIONAL BUILDING, CALL TRANS BUILDING 1720 N ST 1839 X X BUSINESS & PROFESSIONAL BUILDING, CALL TRANS BUILDING 1720 N ST 1839 X X MOTOR VEHICLE BUILDING, CALL TRANS BUILDING 1720 N ST 1830 X X MESTAMINSTER PRESBYTERIAN CHURCH 1300 N ST 1842 X X BEIGENGEMER ART GALLERY <t< td=""><td>257</td><td></td><td></td><td>KST</td><td>1925</td><td></td><td>×</td><td></td><td>×</td></t<>	257			KST	1925		×		×
CAPITERS FORT: NEW HELVETIA 2701 L ST 1839 X CAPITAL PARK CAPITAL PARK 1	258			KST			×		
CAPITAL PARK CAPITAL PARK STATE INSECTARY 1 ST 1908 X STATE INSECTARY 1 ST 1908 X THE COLOMA ROAD-SUTTER'S FORT 23919 MCKINLEY BLVD 1938 X THE COLOMA ROAD-SUTHER'S FORT 3919 MCKINLEY BLVD 1937 X THE COLOMA ROAD-SUDAH SCHOOL UNIT #I 3919 MCKINLEY BLVD 1937 X THE CODRE JUDAH SCHOOL UNIT #I 3919 MCKINLEY BLVD 1937 X CARLY, J. C., GARAGE 2761 MONTOGOMERY WY 1922 X CARLY, J. C., GARAGE 3100 N ST 1857 X BUBLIC WORKS OFFICE BUILDING, CALTRANS BUILDING 120 N ST 1936 X WESTMINSTER PRESBYTERIAN CHURCH 120 N ST 1932 X MOTOR VEHICLE BUILDING, DEPARTMENT OF FOOD & AGRICULTURE 120 N ST 1932 X MEILBRON HOUSE SACRAMENTO & SSEMBLY CENTER-TEMPORARY DETENTION CAMPS 120 O ST 1850 X MISPOWINAN VILLAGE SITE GEORGE HACK HOUSE	259		2701	LST	1839		×	×	
STATE INSECTARY L ST 1908 X THE COLOMA ROADS-SUTTERS FORT 1 L ST 1 L ST 1 L ST THE COLOMA ROADS-SUTTERS FORT 3919 MCKINLEY BLVD 1937 X THE CODORE JUDAH SCHOOL UNIT #1 3919 MCKINLEY BLVD 1937 X THE CODORE JUDAH SCHOOL UNIT #1 2761 MONTGOMERY WY 1922 X CARLY, J. C., GARAGE 2761 MONTGOMERY WY 1922 X STARFORD-LATHROP HOUSE: 800 N ST 1837 X BUSINESS & PROFESSIONAL BUILDING, CONSUMER AFFAIRS BLDG 1020 N ST 1837 X MOTOR VEHICLE BUILDING, CALTRANS BUILDING 1120 N ST 1937 X MOTOR VEHICLE BUILDING, CALTRANS BUILDING 1120 N ST 1937 X MOTOR VEHICLE BUILDING, CALTRANS BUILDING 1720 N ST 1937 X MOTOR VEHICLE BUILDING, CALTRANS BUILDING 1720 N ST 1881 X MEIBRON HOUSE BRIGHTON SSEMBLY CENTERTEMPORARY DETENTION CAMPS 1720 O ST 1880 <	260			L ST	1870		×		
THE COLOMA ROADSUTTER'S FORT L ST L ST THE COLOMA ROADSUTTER'S FORT 3819 MCKINLLEY BLVD 1938 X THEODORE UDDAH SCHOOL THEODORE UDDAH SCHOOL 1837 X THEODORE UDDAE CHOOL THEODRE UDDAH SCHOOL 1837 X CARLY, J. C., HOUSE / DELINCH RESIDENCE 2761 MONTGOMERY WY 1922 X CARLY, J. C., GARAGE 200 N ST 1857 X BUSINESS & PROFESSIONAL BUILDING, CONSUMER AFFAIRS BLDG 1020 N ST 1937 X BUSINESS & PROFESSIONAL BUILDING, CALTRANS BUILDING N ST 1937 X 1937 X MOTOR VEHICLE BUILDING, DEPARTMENT OF FOOD & AGRICULTURE 1300 N ST 1937 X MOTOR VEHICLE BUILDING, DEPARTMENT OF FOOD & AGRICULTURE 1300 N ST 1937 X MOTOR VEHICLE BUILDING, DEPARTMENT OF FOOD & AGRICULTURE 1300 N ST 1881 X B CROCKER ART GALLERY 1800 N ST 1881 X SACRAMENT ARMHOUSE ST PALMAVE 1992 X	261	STATE INSECTARY		LST	1908		×		
THEODORE JUDAH SCHOOL X THEODORE JUDAH SCHOOL 3919 MCKINLEY BLVD 1937 X THEODORE JUDAH SCHOOL UNIT #1 3919 MCKINLEY BLVD 1937 X CARLY, J. C., GARAGE 2761 MONTGOMERY WY 1922 X CARLY, J. C., GARAGE 2761 MONTGOMERY WY 1922 X STANFORD-LATHROP HOUSE; STANFORD HOUSE 800 N ST 1857 X BUSINESS & PROFESSIONAL BUILDING, CALTRANS BUILDING 120 N ST 1939 N PUBLIC WORKS OFFICE BUILDING, DEPARTMENT OF FOOD & AGRICULTURE 120 N ST 1937 N MOTOR VEHICLE BUILDING, DEPARTMENT OF FOOD & AGRICULTURE 120 N ST 1937 N MOTOR VEHICLE BUILDING, DEPARTMENT OF FOOD & AGRICULTURE 120 N ST 1937 N MESTAMINSTER PRESBYTERIAN CHURCH 120 N ST 1853 X HELLBROW HOUSE 1850 N ST 1881 X SACRAMENTO SSEMBLY CENTERTEMPORARY DETENTION CAMPS 1720 O ST 1890 N BRIGHTON SUBSTATION 1720 O ST 1890 N BRIGHTON SUBSTATION 1870 NST 1860 NST GEORGE HACK HOUSE ST 1860 NST ST ELIZABETH'S CHURCH 1201 SST 1909 NST <	262			LST				×	
THEODORE JUDAH SCHOOL UNIT #1 X CARLY, J. C., HOUSE / DELINCH RESIDENCE 2761 MONTGOMERY WY 1922 X X CARLY, J. C., HOUSE / DELINCH RESIDENCE 2761 MONTGOMERY WY 1922 X X STANFORD-LATHROP HOUSE: STANFORD HOUSE 800 N ST 1857 X X BUSINESS & PROFESSIONAL BUILDING, CONSUMER AFFAIRS BLDG 1020 N ST 1837 X BUSINESS & PROFESSIONAL BUILDING, CONSUMER AFFAIRS BLDG 1020 N ST 1837 X MOTOR VEHICLE BUILDING, DEPARTMENT OF FOOD & AGRICULTURE 1220 N ST 1837 X WESTMINSTER PRESSEYTERIAN CHURCH 100 N ST 1837 X WESTMINSTER PRESSEYTERIAN CHURCH 100 N ST 1837 X B CROCKER ART GALLERY 1881 X X <th< td=""><td>263</td><td></td><td>3919</td><td>MC KINLEY BLVD</td><td>1938</td><td></td><td>×</td><td></td><td></td></th<>	263		3919	MC KINLEY BLVD	1938		×		
CARLY, J. C., HOUSE / DELINCH RESIDENCE CARLY, J. C., HOUSE / DELINCH RESIDENCE X CARLY, J. C., GARAGE CARLY, J. C., GARAGE X STANFORD-LATHROP HOUSE; STANFORD HOUSE 370 N ST 1857 X STANFORD-LATHROP HOUSE; STANFORD HOUSE 1020 N ST 1939 STANFORD-LATHROP HOUSE; STANFORD HOUSE 1020 N ST 1937 BUSINESS & PROFESSIONAL BUILDING, CALTRANS BUILDING 1120 N ST 1937 WESTMINSTER PRESSBYTERIAN CHURCH 120 N ST 1937 WESTMINSTER PRESSBYTERIAN CHURCH 120 N ST 1937 WESTMINSTER PRESSBALL CALLERY 1936 X HEILBRON HOUSE 100 N ST 1937 SACRAMENTO ASSEMBLY CENTERTEMPORARY DETENTION CAMPS 1744 POCKET RD 1937 BRIGHTON SUBSTATION 1870 1870 1870 BRIGHTON SUBSTATION 1870 1870 1870 SCEORGE HACK HOUSE STELIZABETH'S CHURCH 1870 1870 SCHABELLIASY CHURCH 1201 SST 1870 SULIZABETH'S CHURCH 1201 SST 1870 A.W. CLIFTON HOUSE, COMPITON MANSION <td>264</td> <td></td> <td>3919</td> <td>MC KINLEY BLVD</td> <td>1937</td> <td></td> <td>×</td> <td></td> <td></td>	264		3919	MC KINLEY BLVD	1937		×		
CARLY, J. C., GARAGE ZTG1 MONTGOMERY WY 1922 X STANFORD-LATHROP HOUSE: STANFORD HOUSE 800 N ST 1857 X BUSINESSS & PROFESSIONAL BUILDING, CONSUMER AFFAIRS BLDG 1020 N ST 1939 1939 PUBLICE WORKS OFFICE BUILDING, DEPARTMENT OF FOOD & AGRICULTURE 1220 N ST 1937 X MOTOR VEHICLE BUILDING, DEPARTMENT OF FOOD & AGRICULTURE 1220 N ST 1937 X MOTOR VEHICLE BUILDING, DEPARTMENT OF FOOD & AGRICULTURE 1200 N ST 1937 X MOTOR VEHICLE BUILDING, DEPARTMENT OF FOOD & AGRICULTURE 1200 N ST 1937 X MESTAMINSTER PRESBYTERIAN CHURCH 1000 N ST 1881 X ACRAMENTO ASSEBILAY CENTERTEMPORARY DETENTION CAMPS 1720 AST 1895 BRIGHTON SUBSTATION 1000 1892 1879 1895 NISIPOWINAN VILLAGE SITE 6EORGE HACK HOUSE STELIZABETH'S CHURCH 1895 1879 HUDSON-CIPPA-WOLF RANCH COLD ELK GROVE HOTEL SITE COLD ELK GROVE HOTEL SITE 1201 1890 1860	265		2761	MONTGOMERY WY	1922		×		
STANFORD-LATHROP HOUSE; STANFORD HOUSE STANFORD-LATHROP HOUSE; STANFORD HOUSE STANFORD-LATHROP HOUSE STANFORD-LATHROP HOUSE STANFORD-LATHROP HOUSE BUSINESS & PROFESSIONAL BUILDING, CALIFRANS BUILDING 1220 N ST 1939 N ST MUSINESS & PROFESSIONAL BUILDING, CALIFRANS BUILDING 1210 N ST 1937 X WESTMINSTER PRESBYTERIAN CHURCH 1300 N ST 1927 X HEILBRON HOUSE 216 O ST 1863 X ACRAMENTO ASSEMBLY CENTERTEMPORARY DETENTION CAMPS 8144 POCKET RD 1902 X SACRAMENTO ASSEMBLY CENTERTEMPORARY DETENTION CAMPS 8144 POCKET RD 1895 X BRIGHTON SUBSTATION AST CALIFRADE 1720 Q ST 1895 X MISIPOWINAN VILLAGE SITE GEORGE HACK HOUSE 8125 RICHARDS BLVD 1895 X STELIZABETH'IS CHURCH COLD SINTERVILLE 1879 SST 1890 X A. W. CIFITON HOUSE, COMPTON MANSION STACKTON BLVD 1940 X A. W. CIFITON HOUSE, COMPTON MANSION STACKTON BLVD 1940 X </td <td>266</td> <td></td> <td>2761</td> <td>MONTGOMERY WY</td> <td>1922</td> <td></td> <td>×</td> <td></td> <td></td>	266		2761	MONTGOMERY WY	1922		×		
BUSINESS & PROFESSIONAL BUILDING, CONSUMER AFFAIRS BLDG 1020 N ST 1939 PUBLIC WORKS OFFICE BUILDING, CALTRANS BUILDING 1120 N ST 1937 MOTOR VEHICLE BUILDING, DEPARTMENT OF FOOD & AGRICULTURE 1220 N ST 1937 MOTOR VEHICLE BUILDING, DEPARTMENT OF FOOD & AGRICULTURE 1300 N ST 1937 MEDRAMINISTER PRESBYTERIAN CHURCH 216 O ST 1863 X HEILBRON HOUSE 8144 POCKET RD 1870 1870 BRIGHTON SUBSTATION 1720 O ST 1895 1870 BRIGHTON SUBSTATION 1720 O ST 1890 1870 BRIGHTON SUBSTATION 1720 O ST 1895 1890 BRIGHTON SUBSTATION 1720 O ST 1890 1890 BRIGHTON SUBSTATION ST RICHARDS BLVD 1890 1870 ST ELIZABETH'S CHURCH ST ST 1809 1850 ST ELIZABETH'S CHURCH ST ST ST 1909 OLD ELK GROVE HOTEL SITE ST ST ST	267	STANFORD-LATHROP HOUSE; STANFORD HOUSE	800	N ST	1857		×	×	
PUBLIC WORKS OFFICE BUILDING, CALTRANS BUILDING 1120 N ST 1937 MOTOR VEHICLE BUILDING, DEPARTMENT OF FOOD & AGRICULTURE 1220 N ST 1336 X WESTMINSTER PRESBYTERIAN CHURCH 1300 N ST 1827 X HEILBRON HOUSE 216 O ST 1883 X SACRAMENTO ASSEMBLY CENTERTEMPORARY DETENTION CAMPS 8144 POCKET RD 1870 1870 BRIGHTON SUBSTATION BRIGHTON SUBSTATION 1895 1870 1895 1870 BRIGHTON SUBSTATION BRIGHTON SUBSTATION 1720 Q ST 1895 1890 1870 1895 BRIGHTON SUBSTATION STELIZABETH'S CHURCH 1870 280 1870 280 1870 280 280 1870 280<	268		1020	N ST	1939		×		
MOTOR VEHICLE BUILDING, DEPARTMENT OF FOOD & AGRICULTURE 1220 N ST 1936 X WESTMINSTER PRESBYTERIAN CHURCH 1300 N ST 1927 X E B CROCKER ART GALLERY 216 O ST 1853 X HEILBRON HOUSE 704 O ST 1881 X SACRAMENTO ASSEMBLY CENTER-TEMPORARY DETENTION CAMPS 8144 POCKET RD 1870 1870 BRIGHTON SUBSTATION BRIGHTON SUBSTATION 1720 Q ST 1895 1870 BRIGHTON SUBSTATION BRIGHTON SUBSTATION 1720 Q ST 1895 1870 NISIPOWINAN VILLAGE SITE GEORGE HACK HOUSE ST ELIZABETH'S CHURCH 1870 1870 1870 ST ELIZABETH'S CHURCH HUDSON-CIPPA-WOLF RANCH ST ELIZABETH'S CHURCH 1870 1860 1860 HUDSON-CIPPA-WOLF RANCH ST ELIZABETH'S CHURCH 1870 1870 1870 1870 COLONIAL THEATRE AW. CLIFTON HOUSE, COMPTON MANSION 2400 STOCKTON BLVD 1840 CAMP UNION, SUTTERVILLE SUTTERVILLE SUTTERVILLE <t< td=""><td>269</td><td></td><td>1120</td><td>N ST</td><td>1937</td><td></td><td>×</td><td></td><td></td></t<>	269		1120	N ST	1937		×		
WESTMINSTER PRESBYTERIAN CHURCH 1300 N ST 1927 X E B CROCKER ART GALLERY 216 O ST 1853 X HEILBRON HOUSE 704 O ST 1881 X SACRAMENTO ASSEMBLY CENTERTEMPORARY DETENTION CAMPS 8144 POCKET RD 1942 1942 CURRAN FARMHOUSE 8144 POCKET RD 1870 1870 1870 BRIGHTON SUBSTATION 1720 Q ST 1895 1870 1870 BRIGHTON SUBSTATION 1720 Q ST 1895 1870 1870 BRIGHTON VILLAGE SITE SCEONGE HACK HOUSE ST 1809 1860 1870 ST ST STANDER HOUSE ST ST ST 1809 1860 1860 BUBD MCREILIBEY FRUIT AND VEGETABLE CANNERY 1724 STOCKTON BLVD 1940 1940 A. W. CLIFTON HOUSE, COMPTON MANSION 2522 STOCKTON BLVD 1940 1940 SUTTERVILLE SUTTERVILLE STATTERVILLE 1844 1844 1844	270	MOTOR VEHICLE BUILDING, DEPARTMENT OF		N ST	1936		×		
E B CROCKER ART GALLERY 216 O ST 1853 X HEILBRON HOUSE 704 O ST 1881 X SACRAMENTO ASSEMBLY CENTERTEMPORARY DETENTION CAMPS 8144 PALM AVE 1942 1870 CURRAN FARMHOUSE 8144 POCKET RD 1870 1870 1870 BRICHTON SUBSTATION 2901 POWER INN RD 1908 1870 1870 BRICHTON SUBSTATION 1720 Q ST 1895 1870 1870 BRICHTON SUBSTATION 1825 RICHARDS BLVD 1895 1870 1870 BRICHTON SUBSTATION 1825 RICHARDS BLVD 1870 1860 1860 CEORGE HACK HOUSE ST ST 1895 1860 1860 ST ELIZABETH'S CHURCH OLD ELK GROVE HOTEL SITE ST 1860 1860 OLD ELK GROVE HOTEL SITE COLONIAL THEATRE ST ST 1909 A.W. CLIFTON HOUSE, COMPTON MANSION 3522 STOCKTON BLVD 1940 A.W. CLIFTON HOUSE, COMPTON MANSION ST ST<	271	WESTMINSTER PRESBYTERIAN CHURCH	1300	N ST	1927		X		
RIBBON HOUSE 704 OST 1881 X SACRAMENTO ASSEMBLY CENTERTEMPORARY DETENTION CAMPS PALM AVE 1942 1942 CURRAN FARMHOUSE 8144 POCKET RD 1870 1870 BRIGHTON SUBSTATION 1720 QST 1895 1895 NISIPOWINAN VILLAGE SITE RICHARDS BLVD 1879 1879 1879 GEORGE HACK HOUSE ST ELIZABETH'S CHURCH 1879 1870 1870 ST ELIZABETH'S CHURCH SST 1860 1860 1860 OLD ELK GROVE HOTEL SITE SCOLONIAL THEATRE SR 99 1860 1860 OLD ELK GROVE HOTEL SITE SCOLONIAL THEATRE STOCKTON BLVD 1940 1940 A. W. CLIFTON HOUSE, COMPTON MANSION 3522 STOCKTON BLVD 1940 1940 SUTTERVILLE SUTTERVILLE RD 1844 1844 1844 1844	272	E B CROCKER ART GALLERY	216	O ST	1853		X	×	
SACRAMENTO ASSEMBLY CENTERTEMPORARY DETENTION CAMPS PALM AVE 1942 CURRAN FARMHOUSE 8144 POCKET RD 1870 BRIGHTON SUBSTATION 2901 POWER INN RD 1908 NISIPOWINAN VILLAGE SITE RICHARDS BLVD 1895 GEORGE HACK HOUSE RICHARDS BLVD 1879 ST ELIZABETH'S CHURCH 1201 ST 1909 HUDSON-CIPPA-WOLF RANCH SORENTO RD 1860 1860 OLD ELK GROVE HOTEL SITE SCOLONIAL THEATRE 1850 1850 LIBBY MCNEIL/LIBBY FRUIT AND VEGETABLE CANNERY 1724 STOCKTON BLVD 1940 A. W. CLIFTON HOUSE, COMPTON MANSION 3522 STOCKTON BLVD 1940 SUTTERVILLE SUTTERVILLE RD 1844 1844 CAMP UNION, SUTTERVILLE SUTTERVILLE RD 1844 1844	273	HEILBRON HOUSE	704	O ST	1881		X		
CURRAN FARMHOUSE 8144 POCKET RD 1870 BRIGHTON SUBSTATION 2901 POWER INN RD 1908 NISIPOWINAN VILLAGE SITE 1720 Q.ST 1895 RICHARDS BLVD 1879 1879 1879 ST ELIZABETH'S CHURCH 1201 S.T 1909 HUDSON-CIPPA-WOLF RANCH SORENTO RD 1860 1860 OLD ELK GROVE HOTEL SITE SR 99 1850 1850 LIBBY MCNEIL/LIBBY FRUIT AND VEGETABLE CANNERY 1724 STOCKTON BLVD 1940 A. W. CLIFTON HOUSE, COMPTON MANSION 4400 STOCKTON BLVD 1940 A. W. CLIFTON HOUSE, COMPTON MANSION 4400 STOCKTON BLVD 1940 SUTTERVILLE SUTTERVILLE RD SUTTERVILLE RD 1844	274	ARY		PALM AVE	1942		X	X	
BRIGHTON SUBSTATION 2901 POWER INN RD 1908 NISIPOWINAN VILLAGE SITE 1720 Q.ST 1895 GEORGE HACK HOUSE 8325 RIVER RD 1879 ST ELIZABETH'S CHURCH 1201 S.ST 1909 HUDSON-CIPPA-WOLF RANCH SORENTO RD 1860 OLD ELK GROVE HOTEL SITE SR 99 1850 LIBBY MCNEILLIBBY FRUIT AND VEGETABLE CANNERY 1724 STOCKTON BLVD 1912 A. W. CLIFTON HOUSE, COMPTON MANSION 3522 STOCKTON BLVD 1940 A. W. CLIFTON HOUSE, COMPTON MANSION 4400 STOCKTON BLVD 1922 SUTTERVILLE SUTTERVILLE RD 1844 1844	275	CURRAN FARMHOUSE	8144	POCKET RD	1870				×
NISIPOWINAN VILLAGE SITE 1720 Q ST 1895 GEORGE HACK HOUSE RICHARDS BLVD 1879 1879 ST ELIZABETH'S CHURCH 1201 S ST 1909 HUDSON-CIPPA-WOLF RANCH SORENTO RD 1860 1860 OLD ELK GROVE HOTEL SITE SR 99 1850 1850 LIBBY MCNEIL/LIBBY FRUIT AND VEGETABLE CANNERY 1724 STOCKTON BLVD 1912 X COLONIAL THEATRE 3522 STOCKTON BLVD 1940 A A. W. CLIFTON HOUSE, COMPTON MANSION 4400 STOCKTON BLVD 1844 SUTTERVILLE SUTTERVILLE RD 1844 B	276	BRIGHTON SUBSTATION	2901	ER INN	1908		×		
NISIPOWINAN VILLAGE SITE RICHARDS BLVD RICHARDS BLVD RICHARDS BLVD R879 R870	277		1720	QST	1895		X		
GEORGE HACK HOUSE 8325 RIVER RD 1879 ST ELIZABETH'S CHURCH 1201 SST 1909 HUDSON-CIPPA-WOLF RANCH SORENTO RD 1860 OLD ELK GROVE HOTEL SITE SR 99 1850 LIBBY MCNEIL/LIBBY FRUIT AND VEGETABLE CANNERY 1724 STOCKTON BLVD 1912 X COLONIAL THEATRE 3522 STOCKTON BLVD 1940 A. W. CLIFTON HOUSE, COMPTON MANSION 4400 STOCKTON BLVD 1922 SUTTERVILLE SUTTERVILLE RD 1844 CAMP UNION, SUTTERVILLE SUTTERVILLE RD 1844	278	NISIPOWINAN VILLAGE SITE		RICHARDS BLVD			×	×	
ST ELIZABETH'S CHURCH 1201 S ST 1909 HUDSON-CIPPA-WOLF RANCH SORENTO RD 1860 OLD ELK GROVE HOTEL SITE SR 99 1850 LIBBY MCNEIL/LIBBY FRUIT AND VEGETABLE CANNERY 1724 STOCKTON BLVD 1912 X COLONIAL THEATRE 3522 STOCKTON BLVD 1940 A A A A A A A A A A B	279	GEORGE HACK HOUSE	8325	RIVER RD	1879				×
HUDSON-CIPPA-WOLF RANCH SORENTO RD 1860 OLD ELK GROVE HOTEL SITE SR 99 1850 LIBBY MCNEIL/LIBBY FRUIT AND VEGETABLE CANNERY 1724 STOCKTON BLVD 1912 X COLONIAL THEATRE 3522 STOCKTON BLVD 1940 A. W. CLIFTON HOUSE, COMPTON MANSION 4400 STOCKTON BLVD 1922 SUTTERVILLE SUTTERVILLE RD 1844 CAMP UNION, SUTTERVILLE RD SUTTERVILLE RD	280	ST ELIZABETH'S CHURCH	1201	SST	1909				×
OLD ELK GROVE HOTEL SITE 1850 LIBBY MCNEIL/LIBBY FRUIT AND VEGETABLE CANNERY 1724 STOCKTON BLVD 1912 X COLONIAL THEATRE 3522 STOCKTON BLVD 1940 A N 1922 A N A N A N A N A <td< td=""><td>281</td><td>HUDSON-CIPPA-WOLF RANCH</td><td></td><td>SORENTO RD</td><td>1860</td><td></td><td>×</td><td></td><td></td></td<>	281	HUDSON-CIPPA-WOLF RANCH		SORENTO RD	1860		×		
LIBBY MCNEIL/LIBBY FRUIT AND VEGETABLE CANNERY COLONIAL THEATRE A. W. CLIFTON HOUSE, COMPTON MANSION SUTTERVILLE CAMP UNION, SUTTERVILLE LIBBY MCNEILL STOCKTON BLVD 1940 1922 1944 1944 1944	282			SR 99	1850				×
COLONIAL THEATRE 3522 STOCKTON BLVD 1940 A. W. CLIFTON HOUSE, COMPTON MANSION 4400 STOCKTON BLVD 1922 SUTTERVILLE SUTTERVILLE RD 1844 CAMP UNION, SUTTERVILLE SUTTERVILLE RD	283	LIBBY MCNEIL/LIBBY FRUIT AND VEGETABLE	1724	STOCKTON BLVD	1912		×		
A. W. CLIFTON HOUSE, COMPTON MANSION 4400 STOCKTON BLVD 1922 SUTTERVILLE CAMP UNION, SUTTERVILLE	284		3522	STOCKTON BLVD	1940		×		
SUTTERVILLE CAMP UNION, SUTTERVILLE SUTTERVILLE RD	285	A. W. CLIFTON HOUSE, COMPTON MANSION	4400	STOCKTON BLVD	1922		×		
CAMP UNION, SUTTERVILLE SUTTERVILLE	286	SUTTERVILLE		SUTTERVILLE RD	1844			×	
	287	CAMP UNION, SUTTERVILLE		SUTTERVILLE RD			\sim	V	

	Names	ST# St	Street	year built NR CR CHL CPHI	NR	CR C	1L CPF	F
288	288 GALARNEAUX, MARY HALEY, HOUSE	922 TST	ST	1890	×	×		
289	289 GOETHE HOUSE	3731 TST	ST	1924	×	×		
290	EDWIN WITTER RANCH/SAYLOR RANCH	3480 M	3480 WITTER WY	1920	×	×	×	
291	SACRAMENTO WEIR					×		
292	292 PUMPING PLANT #3-RECLAMATION DISTRICT 1000			1912		×		
293	PUMPING PLANT #2-RECLAMATION DISTRICT 1000			1912		×		
294	294 PUMPING PLANT #1-A-RECLAMATION DISTRICT 1000			1912		×		
295	295 PLEASANT GROVE CANAL-RECLAMATION DISTRICT 1000			1912		×		
296	CROSS CANAL-RECLAMATION DISTRICT 1000			1912		×		
297	297 CROSS CANAL LEVEE-RECLAMATION DISTRICT 1000			1912		×		
298	298 RIVER LEVEE-RECLAMATION DISTRICT 1000			1912		×		
299	EAST LEVEE-RECLAMATION DISTRICT 1000			1912		×		
300	NATOMAS MAIN DRAINAGE CANAL-RECLAMATION DISTRICT 1000			1912		×		
301	301 RECLAMATION DISTRICT 1000-AMERICAN RIVER WATERSHED			1912		×		
302	302 WALNUT GROVE BRANCH LINE OF SOUTHERN PACIFIC RR					×		





NHL #66000219 01/12/1965 SHL #0812-0000 12/30/1965



North Central Information Center

Historic Properties Directory for the City of Sacramento

September 2006

	CRIT
	AT NRS
	STAT-DAT
Page 20 09-18-06	PRG-REFERENCE-NUMBER STAT-DAT NRS CRIT
	OWN YR-C OHP-PROG
ro Count	YR-C
ACRAMENT	OWN
Data File for SA	. CITY.NAME C
of Properties in the Historic Property Data File for SACRAMENTO County.	NAMES
* * Directory of	
* *	ADDRESS.
OFFICE OF HISTORIC PRESERVATION	PROPERTY-NIMBER PRIMARY-# STREET, ADDRESS.

15	6Y 6Y	¥9	6Y	6 Y	01	2D2 A	2D2 A	2D2 A	2D2 A	2D2 A		2D2 A	N	61	ρχ (6Y	2D2 A			P K			K9				7 P			1D	3 1D A						35 5		3.5					1 2D3
05/06/71	12/21/93	12/21/93	12/21/93	01/16/90	09/21/94	09/21/94	09/21/94	09/21/94	09/21/94	09/21/94	09/21/94	09/21/94	09/21/94	09/21/94	09/21/94	09/21/94	09/21/94	09/21/94	00/00/00	06/20/00	03/01/04	03/01/04	03/01/04	10/28/77	01/01/16	09/11/87	12/07/92		11/09/87	01/01/81	04/03/73	01/01/84	10/08/85	01/01/84	10/08/85	07/26/84	01/05//6	07/26/84	01/05/76	01/01/84	01/01/84	01/01/84	01/01/84	05/06/91
NPS-71000179-0000 5813-0972-0000	DOE-34-93-0051-0000	DOE-34-93-0050-0000	ICC931025A	COE900102A	COESOUIUZA	COE900711G	COE900711G	COE900711G	COE900711G	COE900711G	COE900711G	COE900711G	COE900711G	COE900711G	COE900711G	COE900711G	COE900711G	COE900711G	EPA000614C	EPA000614C	FHWAU50425H	COE040203A	COE040203A		5813-0738-0000	ICC861212A	HUD921106E	HTM950810C	HUD871015D	5813-0954-0001	NPS-73000427-0001	5813-0028-0000 5813-0971-0008	537.9-34-0003	5813-0971-0009	537.9-34-0007	NPS-84000929-0010	5813-0029-0000	537.9-34-0002 NPS-84000929-0011	5813-0030-0000	5813-0971-0015	5813-0971-0012	5813-0971-0016	5813-0971-0013	537.9-34-0011
HIST.RES.	HIST.RES.	HIST.RES.	PROJ.REVW.	PROJ.REVW.	PROJ. REVW.	PROJ. REVW.	PROJ. REVW.	PROJ.REVW.	PROJ. REVW.	PROJ.REVW.	PROJ.REVW.	PROJ.REVW.	PROJ.REVW.	PROJ.REVW.	PROJ.REVW.	PROJ.REVW.	PROJ.REVW.	PROJ.REVW.	PROJ.REVW.	PROJ.REVW.	PROJ.REVW.	PROJ. REVW.			HIST.SURV.			PROT REVW	PROJ. REVW.	HIST.SURV.		HIST SURV.	_		TAX.CERT.			HIST.RES.	HIST. SURV.		HIST. SURV.			TAX.CERT.
	1898	1929			•	1912	1912	1912	1912	1912	1912	1912	1912	1964	1983	1965	1912	1974		•	1906	1933	1910				1932	1940		1869	1	1910	1905	1905	1905	1883		1873		1911	1906	1910	1902	1901
Δ.	U	n	1	n	Þ														Д	<u></u>	ביינ	n co	ρ.	Þ		Ω	Þ	D ₄	Ω	S	1	ο Δ	, Δ	. Δ.	Δı	Ω		>		Δ	Дı	ď	ጥ	Ъ
SACRAMENTO	SACRAMENTO	SACRAMENTO		SACRAMENTO	SACRAMENTO	SACRAMENTO	SACRAMENTO	SACRAMENTO	SACRAMENTO	SACRAMENTO	SACRAMENTO	SACRAMENTO	SACRAMENTO	SACRAMENTO	SACRAMENTO	SACRAMENTO	SACRAMENTO	SACRAMENTO	SACRAMENTO	SACRAMENTO	SACRAMENTO	SACRAMENTO	SACRAMENTO	SACRAMENTO		SACRAMENTO	SACRAMENTO	SACRAMENTO	SACRAMENTO	SACRAMENTO		SACRAMENTO	SACRAMENTO	SACRAMENTO	SACRAMENTO	SACRAMENTO	OHRESTAND	SACKAMENIO		SACRAMENTO	SACRAMENTO	SACRAMENTO	SACRAMENTO	SACRAMENTO
4-SAC-39 / WOODLAKE SITE	OPEN DECK-WOOD, MP 113.73	A STITE OF TOWN TOWN TOWN	BALLMAI DECK-WOOD NE 100.50	1	BLDG S41 - SHARPE ARMY DEPOT	NATOMAS MAIN DRAINAGE CANAL-RECLAM		PUMPING PLANT #2-RECLAMATION DISIR		CROSS CANAL-RECLAMMATION DISTRICT 1	CROSS CANAL LEVEE-RECLAMATION DIST	EAST LEVEE-RECLAMATION DISTRICT 10	PUMPING PLANT #3-RECLAMATION DISTR		PUMPING PLANT #8-RECLAMATION DISTR	PUMPING PLANT #5-RECLAMATION DISTR	RECLAMATION DISTRICT 1000-AMERICAN		LAND PARK	CITY OF SAC, LAND PARK SEWER RELIE	WESTERN PACIFIC RAILROAD SEGMENT	BKIDE #24C0341 BRIDG #154334		SACRAMENTO WEIR		SPTD ABANDONM OF PLACERV BR			RESIDENTIAL REHABILITATION	CALIFORNIA STATE CAPITOL			STNAMTAGOG ASOA G.1		LA ROSE APARTMENTS									CALVIN E CROCKER HOUSE
																								0		0	10TH	3425 10TH AVE	4426 10TH AVE	10TH		421 10TH ST	TOTAL	10TH	506 10TH ST	508 10TH ST	1041	512 101H ST		519 10TH ST	520 10TH ST	10TH	524 10TH ST	530 10TH ST

AC

	CRIT	
	NRS	
	STAT-DAT	
Page 21 09-18-06	. PRG-REFERENCE-NUMBER	
: SACRAMENTO County.	CITY.NAME OWN YR-C OHP-PROG PRG-REFERENCE-NUMBER STAT-DAT NRS CRIT	
Property Data File for	CITY.NAME	
* Directory of Properties in the Historic Property Data File for SACRAMENTO County.	:	
Directory of P	ADDRESS NAMES	
*	ADDRES	
'ATION	STREET.	
OFFICE OF HISTORIC PRESERVAT	MARY-#	
ISTORIC	3R PRII	
E OF HI	TY-NUMBE	
OFFIC	PROPERTY-NUMBER PRIMARY-# STREET.ADDRESS	

E OF HISTORIC PRESERVATION Y-NUMBER PRIMARY-# STREET	RVATION * * * * STREET.ADDRESS.	Directory of Properties in the Historic Property Data File for SACRAMENTO County.	Data File for SAC CITY.NAME	RAMENT OWN	Count YR-C	P-PROG	Page 21 09-18-06	STAT-DAT	NRS	CRIT
						HIST.SURV.	5813-0031-0000		7R	
048760	601 10TH ST		SACRAMENTO	U	1905	HIST.RES.	NPS-84000929-0020	07/26/84	1D 3S	AC
	į		CAMENTO	E	1890	HIST.RES.	NPS-84000929-0017	07/26/84	10	AC
048757	604 10TH ST			•		HIST. SURV.	5813-0033-0000	01/02/76	38	
080713	607 10TH ST		SACRAMENTO	Д	1905	HIST.SURV.	5813-0971-0021	07/26/84	3 5	ر
048758		KUCHLER ROW	SACRAMENTO	Þ	1872	HIST.RES.	NPS-84000929-0018 NDS-8200234-0000	06/25/82	j	2
						TAX.CERT.	537.9-34-0026	06/17/82	2D3	
						HIST.SURV.	5813-0034-0000	01/02/16	38	
048759	612 10TH ST	WHEELER HOUSES / KUCHLER ROW	SACRAMENTO	n	1872	HIST.RES.	NPS-84000929-0019	07/26/84	2 :	AC *
						HIST.RES.	NPS-82002234-0000 015982CA840247	06/25/82	15 2D3	A ر
						HIST. SURV.	5813-0035-0000	01/05/76	38	
048695	TS HT01 126	REDMAN'S WIGWAM, PLAZA BUILDING	SACRAMENTO	Δ,	1906	HIST. SURV.	5813-0956-0018		7N	
048364	10TH	CALIFORNIA STATE CAPITOL COMPLEX	SACRAMENTO	ഗ	1860	HIST.SURV.	5813-0732-0000	01/01/73		
			OTNEWROOM	Δ	c	PROT REVW.	HUD890609I	07/06/89	7.5 6.Y	
048594	1010 10TH ST	MRS. DOKA WEKNEK-HAIKDRESSEK, 10FF	SACKAPIENTO	4	,	HIST.SURV.	5813-0895-0000		582	
0 FO	TO 1 101	AMERICAN TRUST COMPANY, WELLS FARG	SACRAMENTO	Д	0	HIST.SURV.	5813-0896-0000		7N	
048595	10TH	HART BROTHERS CAFETERIA, FABRIC CE	SACRAMENTO	Д	0	HIST.SURV.	5813-0897-0000		582	
048597	10TH	RECESS ROOM	SACRAMENTO	Д	0	HIST.SURV.	5813-0898-0000		552	
048598		SACRAMENTO GLASS & CROCKERY COMPAN	SACRAMENTO	Д	0	HIST.SURV.	5813-0899-0000	00,00,00	725	
135667	10TH	FEDERATION OF CALIFORNIA TEACHERS/	SACRAMENTO			HIST.SURV.	5813-1296-0000	02/06/02	۲, ۲	
048599	10TH	BLUE ANCHOR BUILDING/CALIFORNIA FR	SACRAMENTO	ഗ	Ö	HIST.RES.	NPS-83001224-0000	02/03/83	SIS	
						HIST.SURV.	5813-0900-0000	02/03/83	U 1	
048600	10TH	KET	SACRAMENTO	ር የ	0 (HIST. SURV.	5813-0901-0000		7 0 L	
048601	10TH	THOMAS RYAN-GROCERIES & SALOON, OL	SACKAMENTO	ъ.;) ()	HISI.SURV.	3813-0902-0000		2 0	
047716	10TH		SACRAMENTO)	1905	HIST. SURV.	5813-0035-0000		7.R	
047717	TOTH		CACCAMENTO) <u> </u>	1897	HIST SIRV	5813-0038-0000		7R	
047718	TST TOTAL ST		SACRAMENTO	· =	1895	HIST. SURV.	5813-0039-0000		7R	
047720	10TH		SACRAMENTO	Þ	1903	HIST.SURV.	5813-0040-0000		7R	
047721	10TH		SACRAMENTO	D	1887	HIST.SURV.	5813-0041-0000		7R	
047722	10TH		SACRAMENTO	Þ	1889	HIST.SURV.	5813-0042-0000		7.R	
047723	10TH		SACRAMENTO	Þ	1888	HIST.SURV.	5813-0043-0000		7R	
067079	11TH		SACRAMENTO	D		PROJ.REVW.	HUD900109B	02/02/90	К9	
047724	11TH		SACRAMENTO	D	1893	HIST.SURV.	5813-0044-0000		7R	
047725	11TH		SACRAMENTO	D	1893	HIST.SURV.	5813-0045-0000		7R	
047726	11TH		SACRAMENTO	Ω	1893	HIST.SURV.	5813-0046-0000		7R	į,
048720	315 11TH ST		SACRAMENTO	D	1888	PROJ.REVW.	HUDO41208G	02/16/05	3 5	A
						HISI.KES.	NFS-84000933-0014	76/17/04	ם ני) I
048719	317 11TH ST		CACRAMENTO	Ε	1892	PROT REVW	3813-0041-0000 HTMD041208G	02/16/05	10	AC
71.010	11111)	1	HIST. RES.	NPS-84000933-0013	04/19/84	101	AC
						HIST.SURV.	5813-0048-0000	01/05/76	38	
077085	323 11TH ST		SACRAMENTO	Д	0	HIST.SURV.	5813-0969-0018	04/19/84	Х9	
048711	401 11TH ST		SACRAMENTO	Д	1910	PROJ.REVW.	HUD951127Z	96/08/60	2D2	
						HIST.SURV.	5813-0969-0005	01/01/86	10	
048710	405 11TH ST		SACRAMENTO	Ω	1896	HIST.RES.	NPS-84000933-0004	04/19/92	10	AC
						HIST.SURV.	5813-0049-0000	01/05/76	38	,
048709	409 11TH ST		SACRAMENTO	D	1896	HIST.RES.	NPS-84000933-0003	04/19/84	12	AC
048708	411 11 CT		CHNOMEGOES	E	1006	HIST SURV.	5813-0050-0000 MDB-84000833-0002	01/02/10	ט ר	ر
000	U111		SACKAMENIO	>	1070	HIST.SURV.	NFK-84000333-0002 5813-0051-0000	01/05/76	38) }
048707	415 11TH ST		SACRAMENTO	U	1896	HIST.RES.	NPS-84000933-0001	04/19/84	110	AC

	CRIT
	NRS
	STAT-DAT
OFFICE OF HISTURIC PRESERVATION * * * Directory of Properties in the Historic Property Data File for SACRAMENTO County. Page 22 09-18-06	UMBER PRIMARY-# STREET.ADDRESS NAMES CITY.NAME CITY.NAME OWN YR-C OHP-PROG PRG-REFERENCE-NUMBER STAT-DAT NRS CRIT
OFFICE OF HISTORIC PRESERVATION * * *	PROPERTY-NUMBER PRIMARY-# STREET.ADDRESS

E OF HISTORIC PRESERVATION Y-NUMBER PRIMARY-# STREE	* * * F.ADDRESS.	Directory of Properties in the Historic Property Data File for SACRAMENTO County	Data File for SACR CITY.NAME	AMENTO OWN	O County YR-C (P-PROG	Page 22 09-18-06 :. PRG-REFERENCE-NUMBER	STAT-DAT	NRS	CRIT
						HIST.SURV.	5813-0052-0000	01/05/76	38	
077079	11TH		SACRAMENTO	<u>م</u> =	0 1	HIST.SURV.	5813-0969-0015 NPS-8000929-0044			AC
048783	511 11TH ST		SACKAMENTO			HIST.SURV.	5813-0053-0000	97	38	
048782	515 11TH ST		SACRAMENTO	n	1893	HIST.RES.	NPS-84000929-0043			AC
			CHNOMEGOR	E	1900	HIST.SURV.	5813-0054-0000 NPS-84000929-0042	01/05/76		AC
048781	517 11TH ST		SACRATIENTO			HIST.SURV.	5813-0055-0000			
1,000	TS H#11 009		SACRAMENTO		1913	HIST.SURV.	5813-0971-0032		10	
048774	11TH		SACRAMENTO	Д		HIST.SURV.	5813-0971-0035			(
048772	11TH		SACRAMENTO		1903	HIST.RES.	NPS-84000929-0033		1D	AC
				÷	000	HIST.SURV.	5813-0056-0000 NPS-84000929-0034	01/05/75		AC
048773	614 11TH ST		SACKAMENTO			HIST. SURV.	5813-0057-0000			
			SACRAMENTO	Þ	1870	HIST.SURV.	5813-0058-0000		7R	
04//2/	915 11TH ST		SACRAMENTO	n	1878	HIST.SURV.	5813-0059-0000		7R	
048602	11TH	SACRAMENTO BPOE TEMPLE / ELKS CLUB	SACRAMENTO			TAX.CERT.	537.9-34-0067	11/27/00	2 S Z	
						NAT.REG.	34-0065		: U.	
			Office and a second	£	, 101	HISI SURV.	5813-1297-0000	02/06/02	582	
135668	11TH	E OF BUSINESS	SACKAMENTO	ų ρ	1887	HIST SHRV	5813-0955-0005		3D	
048671	11TH		SACRAMENTO	μ <u></u> Δ	1913	HIST SIRV	5813-0955-0007		3D	
048673	11TH	HOWE APARTMENTS, EL CORTEZ AFARIME	SACRAMENTO	, μ	1923	HIST.SURV.	5813-1298-0000	02/06/02	582	
135669	11TH		SACRAMENTO	, Д.	1939	HIST. SURV.	5813-0955-0008		3D	
048674		SACBAMENTO MEDICAL DENTAL BILLIDING	SACRAMENTO	Д	1928	HIST.SURV.	5813-0955-0009		3D	
048675	112/ 1111 51		SACRAMENTO	Д	0	HIST.SURV.	5813-0904-0000		582	
048603	יייייי		SACRAMENTO	C)	1907	HIST.SURV.	5813-0905-0000		582	
048604	TROI TILH ST)		HIST. SURV.	5813-0961-0000		N/	
0000	1820 11TH ST		SACRAMENTO	D	1890	HIST.SURV.	5813-0060-0000		7R	
047730	11TH		SACRAMENTO	n	1903	HIST.SURV.	5813-0061-0000		7R	
047731	11TH		SACRAMENTO	D	1890	HIST.SURV.	5813-0062-0000		7R	
047732	11TH		SACRAMENTO	D	1900	HIST.SURV.	5813-0063-0000		7R	
047733	11TH		SACRAMENTO	D	1895	HIST.SURV.	5813-0064-0000		7R	
047734	11TH		SACRAMENTO	Þ	1890	HIST.SURV.	5813-0065-0000		7R	
047735	11TH		SACRAMENTO	D	1901	HIST.SURV.	5813-0066-0000		7R	
047736	1930 11TH ST		SACRAMENTO	Þ	1898	HIST.SURV.	5813-0067-0000		7R	
047737	11TH		SACRAMENTO	Ω	1900	HIST.SURV.	5813-0068-0000		7R	
047738			SACRAMENTO	D	1900	HIST.SURV.	5813-0069-0000		7R	
047739	2006 11TH ST		SACRAMENTO	n	1900	HIST.SURV.	5813-0070-0000		7R	
047740	2010 11TH ST		SACRAMENTO	D	1900	HIST.SURV.	5813-0071-0000		7R	
047741	2013 11TH ST		SACRAMENTO	D	1902	HIST.SURV.	5813-0072-0000		7R	
047742	2212 11TH ST		SACRAMENTO	Ω	1887	HIST.SURV.	5813-0073-0000		7R	
047743	2215 11TH ST		SACRAMENTO	D	1890	HIST.SURV.	5813-0074-0000		7R	
156842	3464 12TH AVE	3464 1/2 12TH AVE	SACRAMENTO	Д	1920	PROJ.REVW.	HUD051123E	12/02/05	Χ9	
156841			SACRAMENTO	ф	1920	PROJ.REVW.	HUD051123D	12/02/05	К9	
077882	4107 12TH AVE		SACRAMENTO	D	1927	PROJ.REVW.	HUD920921G	10/27/92	Х9	
126057	4260 12TH AVE		SACRAMENTO	D	1925	HIST.RES.	DOE-34-00-0003-0000	03/31/00	Х9	
						PROJ.REVW.	HUD000320G	03/31/00	49	
067078	12TH		SACRAMENTO	D		PROJ.REVW.	HUD900109A	02/02/90	λ9	
048605	12TH	S RATTAN SHOP	SACRAMENTO	Д	0	HIST.SURV.	5813-0906-0000		582	
048606	12TH	HENRY BENNETT BLACKSMITH, CALIF. E	SACRAMENTO	Д	0	HIST.SURV.	5813-0907-0000		582	
048607	12TH	CENTRAL CALIFORNIA ELECTRIC CO., C	SACRAMENTO	д	0	HIST.SURV.	5813-0908-0000		38	
103305	12TH	1	SACRAMENTO	,	1902	PROJ. REVW.	HUD960801D	96/60/60	6Y	
048608	528 12TH ST	FRED MASON-SHIRT STORE & FACTORY-F	SACRAMENTO	۲,	1895	TAX.CERT.	537.9-34-0062	01/03/99	252	
						HIST.SURV.	5813-0971-0041	01/01/84	1D 532	
						The troover	0000-000-0100) 3 1	

	NRS
	STAT-DAT
Page 23 09-18-06	PROG PRG-REFERENCE-NUMBER
* * * Directory of Properties in the Historic Property Data File for SACRAMENTO County.	NAMES
OFFICE OF HISTORIC PRESERVATION * *	PROPERTY-NUMBER PRIMARY-# STREET.ADDRESS

E OF HISTORIC PRESERVATION V-NIMBER PRIMARY-# STREET	* * * ADDRESS.	f Properties in the	Historic Property Data File for SACRAMENTO County.	AMENTC OWN	Count YR-C	cy. Page OHP-PROG I	e 23 09-18-06 PRG-REFERENCE-NUMBER	STAT-DAT NRS	S CRIT	
								ţ		
047744	619 12TH ST		SACRAMENTO	Ω	1897	HIST.SURV.	3-0075-	X (. 9	
048609	12TH	HENRY SPRING-AUTO SALES	SACRAMENTO	Д	0	HIST.SURV.	5813-0910-0000	252	7 9	
048611	12TH	JIM DENNYS	SACRAMENTO	Д	0	HIST.SURV.	5813-0912-0000		7 (
135670	12TH	AMERIN RESTERAUNT/ HOTEL CONGRESS	SACRAMENTO	Д	1925	HIST.SURV.	5813-1299-0000		7	
135671	12TH	SCHWAB TIRE COMPANY	SACRAMENTO	д	1920	HIST.SURV.	5813-1300-0000			
135672	12TH	AMREICAN LUNG ASSOCIATION BUILDING	SACRAMENTO	Д	1942	HIST.SURV.	5813-1301-0000		22 9	
048612	12TH	HOTEL RIDGEWAY/ HOTEL DEL PASO	SACRAMENTO	Д	1912	HIST. SURV.	5813-1302-0000	02/06/02 552	2 2	
				((HIST.SURV.	5813-0913-0000	525	1 2	
048492	1005 12TH ST	CORUM BUILDING	SACRAMENTO	Д	1925	HIST.SUKV.	5813-1303-0000		2 (2	
		OWEILD MEETER / OF F	OTHER	Д	1924	HIST SHRV.	5813-1304-0000	02/06/02 582	. 22	
048613	1011 12TH ST	W.P. FULLER & CO./ JERRY SHAMS SHO	SACKAMENIO	L,	T 767	HIST. SURV.	5813-0914-0000			
	חס שתכן טכטן	TRITE TSITE	SACRAMENTO	ЬÞ	1915	HIST.SURV.	5813-1305-0000	02/06/02 7R		
1356/3	1244	WEINSTOCK LUBIN & CO., WEINSTOCK'	SACRAMENTO	Д	0	HIST.SURV.	5813-0915-0000	38	**	
048614	1274	r-i	SACRAMENTO	Д	1924	HIST.SURV.	5813-0955-0010	30	_	
047745	12TH		SACRAMENTO	Ω	1897	HIST.SURV.	5813-0076-0000	7R	~ .	
047746	12TH		SACRAMENTO	Þ	1897	HIST.SURV.	5813-0077-0000	7.R		
047740	12TH		SACRAMENTO	D	0	HIST.SURV.	5813-0078-0000	7R	~	
747740	12TH		SACRAMENTO	Þ	1897	HIST.SURV.	5813-0079-0000	7R	~	
047749	12TH		SACRAMENTO	n	1860	HIST.SURV.	5813-0080-0000		~ .	
067014	13TH		SACRAMENTO	D		PROJ.REVW.	HUD891122B			
06566	13TH	REHABILITATION	SACRAMENTO	D		PROJ.REVW.	HUD890118A			
070373	13TH		SACRAMENTO	D	0	PROJ.REVW.	HUD910425H	05/17/91 6Y		
047750	13TH		SACRAMENTO	n	1875	HIST.SURV.	5813-0081-0000	7.R	~	
047751	13TH		SACRAMENTO	D	1880	HIST.SURV.	5813-0082-0000	7R 	~	
047752	13TH		SACRAMENTO	D	1890	HIST.SURV.	5813-0083-0000	7.R	~ .	
047753	409 13TH ST		SACRAMENTO	n	1885	HIST.SURV.	5813-0084-0000	7R	~!	
047754	411 13TH ST		SACRAMENTO	D	1894	HIST.SURV.	5813-0085-0000	7R	α.	
047755	423 13TH ST		SACRAMENTO	n	1913	HIST.SURV.	5813-0086-0000	7R	or!	
047756	13TH		SACRAMENTO	Ω	1893	HIST.SURV.	5813-0087-0000	7R	с.	
047757	507 13TH ST		SACRAMENTO	n	1893	HIST.SURV.	5813-0088-0000	7R	or: 1	
047758	13TH		SACRAMENTO	Þ	1887	HIST.SURV.	5813-0089-0000	7R	nd i	
047759	13TH		SACRAMENTO	D :	1885	HIST. SURV.	5813-0090-0000	, ,	Y. (
047760	13TH		SACRAMENTO	Þ	1896	HIST. SURV.	5813-0091-0000		Y (
047761	13TH		SACRAMENTO	D	1883	HIST.SURV.	5813-0092-0000	/R	r.	
047762	13TH		SACRAMENTO	Þ	1883	HIST.SURV.	5813-0093-0000		2 (
047763	13TH		SACRAMENTO	Þ	1907	HIST. SURV.	5813-0094-0000	7	7.K	
047764	13TH		SACRAMENTO	nsc 	1875	HIST. SURV.	5813-0095-0000		X t	
047765	13TH		SACRAMENTO	Þ:	1897	HIST.SURV.	5813-0097-0000	- 1	צ (
047766	13TH		SACRAMENTO	D :	1905	HIST. SURV.	5813-0098-0000	· r	지 t	
047767	13TH		SACRAMENTO	D ;	1883	HIST.SURV.	5813-0099-0000	- 1	χ t	
047768	13TH		SACRAMENIO	> ;	1001	HIST.SURV.	3813-0100-0000	- [4,7	
047769	13TH		SACRAMENTO	>	1870	HISI.SURV.	5813-0101-0000		77	
047770	13TH		SACKAMENTO	> ;	1883	HIST.SUKV.	5813-010Z-0000	- [2 (
047771	13TH		SACRAMENTO	Þ	1887	HIST.SURV.	5813-0103-0000	, (X (
048444	13TH		SACRAMENTO	ı 1	1890	HIST. SURV.	5813-0741-0000		X ;	
067570	13TH		SACKAMENTO	o ;	TRAR	PROJ.KEVW.	HUDSOU/IUA	0 0	o K	
068071	4524 14TH AVE		SACKAMENTO	o ;		PROJ.KEVW.	HUDBBIZUZA		24	
000000	1417		SACRAMENIO	> ;	ď	PROJ. KEVW.	HODBBOATSM	0 0	-ı ;	
06/408	4942 14TH AVE		SACRAMENTO	> ;	1 0 7 0	PROJ.KEVW.	HUD900522B		o Y	
04///2			SACKAMENTO	>	1001	HIST SURV.	5813-0104-0000 5913-0105-0000	- [7 / K	
277770	1414		SACKAMENTO	> :	1001	HIST SURV.	5813-0103-0000	- [4 D	
04//4	1418		SACKAMENIO	> E	1003	HIST.SURV.	5813-0108-0000	, ,	4 D	
047690	141n		SACRAMENTO	o =	ן ה מר	HIST SURV	5813-0001-0108	,	7.R	
047776	14TH		SACRAMENTO	ם כ	1893	HIST SURV.	5813-0001-0108		7.R	
)	i)				:	

	CRIT
	NRS
	STAT-DAT
County. Page 24 09-18-06	R-C OHP-PROG PRG-REFERENCE-NUMBER
RESERVATION * * * Directory of Properties in	ROPERTY-NUMBER PRIMARY-# STREET.ADDRESS NAMES CITY.NAME CITY.NAME OWN YR-C OHP-PROG PRG-REFERENCE-NUMBER STAT-DAT NRS CRIT
OFFICE OF HISTORIC PE	PROPERTY-NUMB.

	,		CACRAMENTO	11	95 HIST.SURV	V. 5813-0110-0000		24	
047777	14.TH		SACRAMENTO		1883 HIST SURV		7	7R	
047703	524 14TH ST		SACRAMENTO				1-	7R	
04//8	14111		SACRAMENTO			W. HUD880816A	10/04/88 6	Х9	
003387	14TH		SACRAMENTO		1880 HIST.SURV	V. 5813-0113-0000		7R	
047780	14TH		SACRAMENTO					7R	
047781	14TH		SACRAMENTO					7R	
047782	14TH		SACRAMENTO						,
047783		MERRIUM APARTMENTS	SACRAMENTO	U 19	1913 HIST.RES.		09/13/90	TS AC	ء ر
					NAT.REG.	34-0014 V 5813-0117-0000			j
					1890 HIST SHRV		. [-	7R	
047784	14TH		SACRAMENTO	18 18				7R	
047785	1/14 141H SI 5951 15TH AVE		SACRAMENTO					49	
•							12/18/01 6	- K	
047786	316 15TH ST		SACRAMENTO					7R	
047787	15TH		SACRAMENTO					X (
047788	414 15TH ST		SACRAMENTO					X E	
047789			SACRAMENTO				. [/K 7D	
047790	15TH		SACRAMENTO			V. 5813-0124-0000		4, 4	
047791	15TH		SACKAMENTO	0 1	1000 HICH CHEV		. (-	7R	
047792	15TH		SACKAMENTO					7.8	
047793	15TH		SACRAMENTO					78	
047794	15TH		SACRAMENTO					4 6	
047795	15TH		SACRAMENTO) F	1896 HIST.SURV.			77	
047796	15TH		SACKAMENTO					5 6	
047797	15TH		SACKAMENTO) F	189/ HIST SURV.			A, C	
047798	612 15TH ST		SACRAMENTO				•	7.R	
047900			SACRAMENTO		HISTH			7.R	
04,000	15TH	ST PAIN'S EPISCOPAI, CHIRCH	SACRAMENTO				.,	38	
048616	15TH	A. C. WESTERGARD AUTO REPAIR, PROF	SACRAMENTO	p 1	1927 HIST.SURV.	.V. 5813-0917-0000	-	582	
135545		THE LOMBARD	SACRAMENTO		1939 HIST.SURV	V. 5813-1226-0000		7N	
135540		PARK MANSION	SACRAMENTO	S 1.				7N	
135538		AUSLENDER APARTMENTS	SACRAMENTO				. 05/06/05	7N	
135539		WRIGHT MANOR/ DAUGHTER MANOR	SACRAMENTO					582	
047801	15TH		SACRAMENTO				•	7R	
048617	16TH	CLUTCH &	SACRAMENTO	P 13				582	
048618	16TH	16TH STREET GARAGE, 16TH STREET BO	SACRAMENTO				-,	582	
047802	16TH		SACRAMENTO					/R	
048619	16TH	GOLDEN GATE CLEANERS	SACRAMENTO					252	
048620		BURNETT & HARRIS	SACKAMENTO	מ :				2 X X	
047904	161/ 161H SI		SACKAMENTO		189/ HIST.SURV.	.V. 5813-U13/-U000		x 6	
04.700.5	TOTE		SACKAMENIO					۲ ;	
04/003			SACKAMENTO		HIST			۲ i	
⊣ (HIOT	CHLM IKON WOKKS SIIE	SACKAMENTO					۲ / ۲ روز	
04862	HIOT	⋖	SACKAMENTO						
135551	2201 16TH ST	MING PRINTING / CAPITOL UPHOLSTERY	SACRAMENTO		HIST.		02/06/02	5S2 A	
0000	1111		SACKAMENIO					¥/	
04.7007	SZU I/IH SI		SACRAMENTO					7R	
οι	HT/T		SACKAMENTO						
135525	17TH	VILLA MARQUISE	SACRAMENTO				02/06/02	582 C	_
	T/TH		SACRAMENTO					7R	
048623	17TH	SACRAMENTO YOUNG WOMEN'S CHRISTIAN	SACRAMENTO					38	
04/810	17TH		SACRAMENTO					7R	
047811	1415 17TH ST		SACRAMENTO	U I	1885 HIST.SURV.	V 5812_0145_0000		7R	

	CRI	
	NRS	
	STAT-DAT	
in the Historic Property Data File for SACRAMENTO County. Page 25 09-18-06		
* * * Directory of Properties in the Historic Property Data	NAMES CITY.	
OFFICE OF HIST C PRESERVATION * * * D	PROPERTY-NUMBER PRIMARY-# STREET.ADDRESS	

CRIT						υ																																																		
NRS	7R	7R	7R	7R	7R	582	49	Κ9	К9	6Y	67	, e	7 7	4 0	۲ , t	۲ ر د	4 6	4 6	7 7	, t	۲ ا ا	K I	/K	7R	582	6 ¥	ξ 9	Χ9	Х9	582	К9	К9	K 9	К9	7R	7R	Κ9	Х9	Υ9	502	7R	7R	7R	7R	7R	18	18	18	283							
STAT-DAT					02/06/02	02/06/02	01/28/96	01/28/96	01/28/96	01/28/96	01/28/96	01/28/96																					01/28/96	01/28/96	01/28/96	01/28/96		01/28/96	01/28/96	01/28/96	01/28/96			12/16/02	12/16/02	10/12/89							10/29/91	10/29/91	10/29/91	03/12/91
PRG-REFERENCE-NUMBER	5813-0146-0000	5813-0147-0000	5813-0148-0000	5813-0149-0000	5813-1225-0000	5813-1211-0000	DOE-34-96-0004-0000	FTA930422A	DOE-34-96-0002-0000	FTA930422A	DOE-34-96-0116-0000	FTA930422A	5813-0150-0000	5813-0151-0000	5813-0152-0000	5813-0153-0000	5813-0134-0000	5813-0133-0000	3813-0136-0000	5813-015/-0000	5813-0158-0000	5813-0159-0000	5813-0160-0000	5813-0161-0000	5813-0162-0000	5813-0163-0000	5813-0164-0000	5813-0165-0000	5813-0166-0000	5813-0167-0000	5813-0168-0000	5813-0925-0000	DOE-34-96-0005-0000	FTA930422A	DOE-34-96-0008-0000	FTA930422A	5813-0926-0000	DOE-34-96-0006-0000	FTA930422A	DOE-34-96-0007-0000	FTA930422A	5813-0169-0000	5813-0170-0000	DOE-34-02-0015-0000	HUD021206F	HUD890914D	5813-0927-0000	5813-0171-0000	5813-0172-0000	5813-0173-0000	5813-0174-0000	5813-0175-0000	NPS-91001537-0000	34-0017	5813-0928-0000	537.9-34-0010
cy. OHP-PROG	HIST SIRV	HIST. SURV.	HIST SURV.	HIST SIRV.	HIST SIRV	HIST, SURV.	HIST.RES.	PROJ.REVW.	HIST.RES.	PROJ. REVW.	HIST.RES.	PROJ.REVW.	HIST. SURV.	HIST. SUKV.	HIST.SURV.	HIST. SURV.	HIST.SURV.	HIST. SUKV.	HIST.SUKV.	HIST.SURV.	HIST.RES.	PROJ.REVW.	HIST.RES.	PROJ. REVW.	HIST.SURV.	HIST.RES.	PROJ.REVW.	HIST.RES.	PROJ.REVW.		HIST.SURV.	HIST.RES.	PROJ. REVW.	PROJ.REVW.	HIST.SURV.	HIST.SURV.	HIST.SURV.	HIST.SURV.	HIST. SURV.	HIST.SURV.	HIST.RES.	NAT.REG.	HIST.SURV.	TAX.CERT.												
YR-C 0	1877	1890	1890	1907	1930	1914	1915		1902		1938		1891	1881	1885	1898	1881	1903	1903	1905	1907	1890	1890	1890	1907	1903	1890	1890	1895	1880	1895	1880	1900		1926			1910		1901		1870	1902	1903			1918	0	1875	1904	1904	1904	1893			
SACKAMENTO OWN	F) =) =	· =	Ω	, д	, Д		Д		д		Þ ¦	D	Þ	þ!	>	> :	> ;	Þ	Þ	Þ	n	Ω	Ω	n	D	D	D	Þ	Þ	д	Д		Д			Д		Д		D	n	Д		D	Д	D	Ω	D	D	D	Σ			
Data File for SACK	OTNEMACO	SACRAMENTO	CANTINED	SACISATENTO	CANDAMENTO	SACKAMENTO	SACRAMENTO		SACRAMENTO		SACRAMENTO		SACRAMENTO	SACRAMENTO		SACRAMENTO			SACRAMENTO		SACRAMENTO		SACRAMENTO	SACRAMENTO	SACRAMENTO		SACRAMENTO	SACRAMENTO	SACRAMENTO	SACRAMENTO	SACRAMENTO	SACRAMENTO	SACRAMENTO	SACRAMENTO																						
Properties in the Historic Property NAMES						TOACA IIDMITA / SHARAMARAKA KIIIII KI	DA VILLA AFAKIMENIS/ BILMELL AFAKI																									GRAY'S GENERAL STORE			RIVER CITY LITHOGRAPHY												NORTHERN CALIFORNIA MILK PRODUCERS						FIREHOUSE NO.3/ENGINE COMPANY NO.3			
Directory of																																																								
VATION * * * * STREET.ADDRESS.		17TH	17TH	17TH	17TH	17TH	17TH	1713 17TH ST	חשרו 1171	111 / 1	2400 18TH AVE		18TH	509 18TH ST	615 18TH ST	617 18TH ST	621 18TH ST	712 18TH ST	714 18TH ST	818 18TH ST	820 18TH ST	18TH	1630 18TH ST	18TH		1707 18TH ST			1708 18TH ST		1710 18TH ST		18TH	2017 18TH ST	3517 19TH AVE		3615 19TH AVE	19TH	509 19TH ST	517 19TH ST	19TH	705 19TH ST	709 19TH ST	1215 19TH ST												
E OF HISTC PRESERVATION Y-NUMBER PRIMARY-# STREET		047812	047813	047814	047815	135544	135532	100175	000	7/1001	100382		047816	047817	047818	047819	047820	047821	047822	047823	047824	047825	047826	047827	047828	047829	047830	047831	047832	047833	047834	048624	100176		048625			100177		100178		047835	047836	135870		066886	048626	047837	047838	047839	047840	047841	048627			

CRIT		AC AC				
NRS	7R 7R 7R 77R 77R 77	2.52 2.52 2.52 2.52 6.Y 6.Y 6.Y	6Y 5S2 5S2 6Y 5S2 5S2 5S2 5S2	5.82 5.82 5.82 7.78 7.78 7.78 7.78	5552 778 778 66Y 778 778 67	6Y 6Y 6Y 6Y 6Y 6Y 6Y 6Y
STAT-DAT	11/27/00	01/28/96 01/28/96 01/28/96 01/28/96 01/28/96 12/16/02 12/16/02 01/28/96	03/14/91		01/28/96 01/28/96 01/28/96 01/28/96	01/28/96 01/28/96 01/28/96 01/28/96 01/28/96 01/28/96
Page 26 09-18-06 PRG-REFERENCE-NUMBER	5813-0176-0000 5813-0177-0000 5813-0178-0000 5813-0179-0000 5813-0180-0000 5813-0181-0000 5813-0182-0000	DOE-34-96-0143-0000 FTA951106A DOE-34-96-0010-0000 FTA930422A FCC050812P DOE-34-02-0014-0000 HUD021206G DOE-34-96-0030-0000 FTA930422A	HUD910206B 5813-1094-0000 5813-1095-0000 HUD910614Q 5813-1096-0000 5813-1097-0000 5813-1098-0000	5813-1100-0000 5813-1101-0000 5813-1102-0000 5813-0183-0000 5813-029-0000 5813-0185-0000 5813-0185-0000	5813-0931-0000 5813-0187-0000 5813-0189-0000 5813-0190-0000 DOE-34-96-0013-0000 FTA930422A 5813-0191-0000 5813-0191-0000 FTA930422A FTA930422A FTA930422A	FTA930422A DDB-34-96-0026-0000 FTA930422A DDE-34-96-0028-0000 FTA930422A DDE-34-96-0035-0000 FTA930422A DDE-34-96-0037-0000 FTA930422A
HP-PROG	HIST. SURV. HIST. SURV. HIST. SURV. HIST. SURV. HIST. SURV. HIST. SURV.	HIST. RES. PROJ. REVW. HIST. RES. PROJ. REVW. HIST. RES. PROJ. REVW. HIST. RES.	PROJ. REVW. HIST. SURV. PROJ. REVW. HIST. SURV. HIST. SURV. HIST. SURV.	HIST. SURV.		PROJ. REVW. HIST. RES. PROJ. REVW. HIST. RES. PROJ. REVW. HIST. RES. PROJ. REVW. HIST. RES.
Coun YR-C	1903 1897 1900 1895 1890 1890	1900 1946 1930 1917	1910 1901 1910 1896 1895 1900 1907	1913 1906 1910 1875 1890 1925 1918 1918	1921 1888 1910 1900 1883 1927 1898 1939	1939 1910 1945 1915
SACRAMENTO COUNLY		בי פיפי פי	рачрача	44455445		ביו ביו ביו
Data File for CITY.NAME	SACRAMENTO SACRAMENTO SACRAMENTO SACRAMENTO SACRAMENTO SACRAMENTO SACRAMENTO SACRAMENTO	SACRAMENTO SACRAMENTO SACRAMENTO SACRAMENTO	SACRAMENTO SACRAMENTO SACRAMENTO SACRAMENTO SACRAMENTO SACRAMENTO SACRAMENTO SACRAMENTO	SACRAMENTO SACRAMENTO SACRAMENTO SACRAMENTO SACRAMENTO SACRAMENTO SACRAMENTO SACRAMENTO SACRAMENTO	SACRAMENTO	SACRAMENTO SACRAMENTO SACRAMENTO SACRAMENTO
Directory of Properties in the Historic Property NAMES	TRAXLER HOUSE		ORR RESIDENCE ARMSTRONG AND BADER MORTUARY, CANF MEFFORD RESIDENCE GOETHE/FINE RESIDENCE, STUCKERT RE FOSTER HOUSE, STEINER HOUSE KNIGHT/MOTT HOUSE, AMUNDSON HOUSE		MILLER-SKELTON FUNERAL CHAPEL, MIL	
* * * T.ADDRESS	1219 19TH ST 1312 19TH ST 1316 19TH ST 1320 19TH ST 1510 19TH ST 1512 19TH ST 1514 19TH ST 1627 19TH ST	1809 19TH ST 2225 19TH ST 2406 19TH ST 1933 1ST AVE	3106 IST AVE 3138 IST AVE 3140 IST AVE 3534 IST AVE 3600 IST AVE 3720 IST AVE 3730 IST AVE	1ST A 1ST A 1ST A 20TH 20TH 20TH 20TH 20TH	1015 20TH ST 1320 20TH ST 1412 20TH ST 1417 20TH ST 1417 20TH ST 1818 20TH ST 1823 20TH ST 2556 20TH ST 2564 20TH ST	2572 20TH ST 2574 20TH ST 2620 20TH ST 2624 20TH ST
OFFICE OF HIS1C PRESERVATION PROPERTY-NUMBER PRIMARY-# STREE	047842 047843 047844 047845 047846 047846 126372	100180 155093 135869 100202	070068 048964 048965 072400 048966 048967 048969	048970 048971 048971 047849 047850 047851 047851	048630 047853 047855 047856 100183 047857 047857 100193	100198 100200 100208 100210

	NRS
	STAT-DAT
Page 27 09-18-06	G PRG-REFERENCE-NUMBER
PRICE OF HISTV.,IC PRESERVATION * * * Directory of Properties in the Historic Property Data File for SACRAMENTO County. Pag	OPERTY-NUMBER PRIMARY-# STREET.ADDRESS NAMES NAMES CITY.NAME OWN YR-C OHP-PROG. PRG-REFERENCE-NUMBER STAT-DAT NRS
OFFICE	PROPERTY-

CRIT

	X9 96/	7R	7R	7R	7R	7R	7R	7. K	7.K	7.R	X (7 / R	582		1/05 6Y	582	77	7R	7R 	7R ar	X ;	9/82 IS C	7.R	N/			8/36 61				01/28/95 6Y		01/28/96 6Y 05/05/06 6Y		7.8	7R	7R	7R	7R	7R							
	0000 01/28/96 01/28/96													0000 03/23/05	03/23													00/01/00	1770		0000		0000 01/28/96						07/0								
	DOE-34-96-0039-0000 FTA930422A	5813-0193-0000	5813-0194-0000	5813-0195-0000	5813-0196-0000	5813-0197-0000	5813-0198-0000	5813-0199-0000	5813-0200-0000	5813-0201-0000	5813-0202-0000	5813-0203-0000	5813-0204-0000	DOE-34-05-0003-0000	FCC050103D	5813-0933-0000	5813-0205-0000	5813-0208-0000	5813-0208-0000	5813-0209-0000	5813-0210-0000	5813-0211-0000	5813-0212-0000	5813-0213-0000	5813-0214-0000	5813-0215-0000	5813-0216-0000	NPS-82002232-0000	5813-0217-0000	5813-1040-9999	DOE-34-96-0083-	FTA930422A	DOE-34-96-0086-0000	FIA930422A DOE-34-96-0088-0000	FTA930422A	DOE-34-96-0090-0000	FTA930422A	DOE-34-96-0138-0000	F.TA930422A HTD060217C	5813-0218-0000	5813-0219-0000	5813-0220-0000	5813-0221-0000	5813-0222-0000	5813-0223-0000	5813-0224-0000	
	HIST.RES.	HIST. SURV.	HIST. SURV.	HIST. SURV.	HIST.SURV.	HIST.SURV.	HIST.SURV.	HIST.SURV.	HIST.SURV.	HIST.SURV.	HIST. SURV.	HIST.SURV.	HIST.SURV.		PROJ.REVW.		HIST.	HIST SURV.	HIST.	HIST.		HIST.SURV.	HIST.SURV.						HIST SURV					PROJ.REVW.		-			PROJ.REVW.							HIST.SURV.	
) 41	1918	1911	1907	1907	1913	1907	1907	1913	1907	1907	1907	1911	1887	1920		1889	1898	ופו	1907	1907	1900	1913	1899	1914	1911	1888	1902	1903		1865	1910		1910	1910		1915	,	1916	1918	1011	1913	1907	1907	1911	1907	1913	
:	Д	U	Þ	D	D	D	D	D	D	n	D	D :	D A	4 Д		ы	Þ)	o D	Þ	D	D	n	D	Ω	Ω	D :	D		Д	д		щ	Δ.	•	д	í	σ,	Д	4 E	- E	Þ	D	n	D	U	
	SACRAMENTO	CTUTEMENTO	SACRAMENTO	SACRAMENTO	SACRAMENTO	SACRAMENTO	SACRAMENTO	SACRAMENTO	SACRAMENTO	SACRAMENTO	SACRAMENTO	SACRAMENTO	SACRAMENTO	SACRAMENTO		SACRAMENTO	SACRAMENTO	SACRAMENTO	SACRAMENTO	SACRAMENTO	SACRAMENTO	SACRAMENTO	SACRAMENTO	SACRAMENTO	SACRAMENTO	SACRAMENTO	SACRAMENTO	SACRAMENTO		SACRAMENTO	SACRAMENTO		SACRAMENTO	SACRAMENTO		SACRAMENTO		SACRAMENTO	SACRAMENTO	SACISMENTO	SACRAMENTO	SACRAMENTO	SACRAMENTO	SACRAMENTO	SACRAMENTO	SACRAMENTO	
NAMES														CAKL SEINEK-MEAT MAKKEI, WEATHEKSI 21ST AND R SELF STORAGE		CALIFORNIA WINERY, TOP BRANDS, INC	-											EDWARD P HOWE, JR HOUSE		ST JOSEPH CEMETERY, ST JOSEPHS CEM																	
STREET ADDRESS	2626 20TH ST	6		413 2131 31 501 315T ST	2121	21ST	21ST	21ST	21ST	21ST	21ST	725 21ST ST	21ST	814 21ST ST	1	1801 21ST ST	1822 21ST ST	21ST	21ST	21ST	1922 2151 51	21ST	21ST	21ST		21ST	21ST	2215 21ST ST		2615 21ST ST	21ST		2782 21ST ST	2784 21ST ST	1	2794 21ST ST		2827 21ST ST	5253 22ND AVE	ONIZ C	20122	22ND	22ND	22ND	22ND	618 22ND ST	
TY-NUMBER PRIMARY-#	100212		047859	04/860	04/861	047863	047864	047865	047866	047867	047868	047869	047870	048631	6/0761	048632	047871	047872	047873	047874	047875	047877	047878	047879	047880	047881	047882	047883		048910	100278		100282	100284	r 0 0 0	100287		100333	162077	047884	047885	047886	047887	047888	047889	047890	

	: :-
	N X N
	-DAT
	STAT
	되
	NOMB
18-06	ENCE-
09-	EFERI
28	RG-R
Page 28 09-18-06	<u>:</u>
	PROG
. ¥:	OHP-
Count	R-C
OLN	X E
CRAME	O
r SA(:
le fo	围 :
a Fi]	Y.NA
/ Dat	CIT
* * * Directory of Properties in the Historic Property Data File for SACRAMENTO County.	
Pro	:
toric	:
His	:
n the	:
es ir	:
erti	VAMES
Prop	NAMES
y of	:
ector	:
Dir	:
*	ADDRESS
*	. ADDI
LION	REET
ERVAT	rs #
OFFICE OF HISTOLLC PRESERVATION	PROPERTY-NUMBER PRIMARY-# STREET.ADDRESS
ייידכ	PRIM
HIST	BER
OF	(-NUM
FFICE	PERT
O	PRO

CE OF HIST	CE OF HISTC PRESERVATION * * * TY-NUMBER PRIMARY-# STREET.ADDRESS	Directory of Properties in the	Historic Property Data File for SACRAMENTO County.	RAMENT	Count YR-C	y. Page OHP-PROG F	e 28 09-18-06 PRG-REFERENCE-NUMBER	STAT-DAT NRS	S CRIT	د د
			CHMEMACON	11	1913	HIST SIRV	5813-0228-0000	7R		
047894			SACRAMENTO) Þ	1912	HIST.SURV.	5813-0229-0000	7R		
047895	CZZND		SACRAMENTO	D	1916	HIST.SURV.	5813-0230-0000	7R		
047896	TS CINCO SILL		SACRAMENTO	D	1903	HIST.SURV.	5813-0231-0000	7R		
04/89/	ON22		SACRAMENTO	D	1901	HIST.SURV.	5813-0232-0000	7R		
047899	22ND		SACRAMENTO	D	1900	HIST.SURV.	5813-0233-0000	7R		
047900	1214 22ND ST		SACRAMENTO	Þ:	1899	HIST.SURV.	5813-0234-0000	지/ RC		
047901	1311 22ND ST		SACRAMENTO	> ;	1913	HIST.SURV.	5813-0235-0000	7R		
047902	22ND		SACRAMENTO	>	1907	HIST.SURV.	5813-0238-0000	7R	د م	
047903	22ND		SACRAMENTO	o =	1910	HIST. SURV.	5813-0742-0000	7R		
048445	22ND		SACRAMENTO	o =	1912	HIST.SURV.	5813-0238-0000	71		
047904			SACRAMENTO	ם	1900	HIST.SURV.	5813-0239-0000	71		
047905	T930 22ND ST		SACRAMENTO	D	1907	HIST.SURV.	5813-0240-0000	7R		
047908	20N22		SACRAMENTO	n	1907	HIST.SURV.	5813-0242-0000	71	~	
047909	22ND		SACRAMENTO	Ω	1907	HIST.SURV.	5813-0243-0000	7R	~ .	
047910	22ND		SACRAMENTO	D I	1911	HIST. SURV.	5813-0244-0000	17		
047911	22ND		SACRAMENTO	D :	1903	HIST. SURV.	5813-0245-0000			
047912	22ND		SACRAMENTO	> ;	1897	HIST.SURV.	5813-0246-0000	17		
047913	22ND		SACRAMENTO) F	1970	HIST.SURV.	5813-0247-0000	7	, .,	
047914	22ND		SACKAMENIO	o ‡	000	HIST SHEV	5813-0249-0000	17		
047915	22ND		SACRAMENTO	o =	1903	HIST SURV.	5813-0250-0000	17	. ~	
047916	22ND		SACKAMENTO	D =	1897	HIST. SURV.	5813-0251-0000	71	~	
047917	22ND		SACRAMENTO) =	1911	HIST. SURV.	5813-0252-0000	17	~	
047918	TS CINCE FICE		SACRAMENTO	Þ	1912	HIST.SURV.	5813-0253-0000	17	~	
04/919	Carc		SACRAMENTO	Δ.	1952	HIST.RES.	DOE-34-03-0001-0000	01/13/03 6	7	
136/88	23KD				l h	PROJ.REVW.	HUD030106C		~	
047920	301 23RD ST		SACRAMENTO	D	1915	HIST.SURV.	5813-0254-0000	7R	~	
065307	23RD	RESIDENCE	SACRAMENTO	D		PROJ.REVW.	HUD870729E	08/25/87 6Y	,	
047921	23RD		SACRAMENTO	n	1881	HIST.SURV.	5813-0255-0000	7R	~	
047922	621 23RD ST		SACRAMENTO	D	1885	HIST.SURV.	5813-0256-0000	7R	~	
047923	23RD		SACRAMENTO	D	1915	HIST.SURV.	5813-0257-0000	7R	~ .	
047924	23RD		SACRAMENTO	Þ	1903	HIST.SURV.	5813-0258-0000	7.R	~ ,	
047925	23RD		SACRAMENTO	Þ:	1907	HIST.SURV.	5813-0259-0000	7R	~ ~	
047926	23RD		SACRAMENTO	> :	1907	HIST. SURV.	5813-0260-0000	, [۲ را د	
047927	1314 23RD ST		SACRAMENTO)	1900	HIST.SURV.	5813-0261-0000	/R	<i>د</i> ۵	
04/920	23RD		SACRAMENTO	> =	1887	HIST SHRV	5813-0202-0000		. ~	
047930	23RD		SACRAMENTO) 	1889	HIST. SURV.	5813-0264-0000	7	7R	
047931	23RD		SACRAMENTO	Þ	1913	HIST. SURV.	5813-0265-0000	7	. ~	
047932	23RD		SACRAMENTO	Þ	1915	HIST.SURV.	5813-0266-0000	7	,	
047933	2014 23RD ST		SACRAMENTO	D	1911	HIST.SURV.	5813-0267-0000	7	7R	
047934	2015 23RD ST		SACRAMENTO	Þ	1915	HIST.SURV.	5813-0268-0000	7	٨.	
047935	23RD		SACRAMENTO	n	1911	HIST.SURV.	5813-0269-0000			
159731	23RD	SACRAMENTO CITY COLLEGE MUNICIPAL	SACRAMENTO	Σ	1937	PROJ.REVW.	FCC051216D		2D2 AC	
138695	3721 24TH AVE		SACRAMENTO	Д	1925	HIST.RES.	DOE-34-03-0004-0000		6 Y	
0.00	Ė			;	1	PROJ.REVW.	HUD030324H	04/04/03 6	6Y	
04/936	241H		SACKAMENTO	o :	LRYS	HIST. SURV.	5813-0270-0000	7.	7.K	
04/93/	SIS Z4TH ST		SACRAMENTO	D :	1897	HIST.SURV.	5813-0271-0000		7R 	
047940	111170		SACKAMENTO	> :	700	HIST.SURV.	3813-02/3-0000	- [rt n	
048633	24TH	SHOTHER SHEARS TATE OF	SACRAMENTO	э Д	1830	HIST SURV.	5813-02/4-0000	, r	۲ ر د د	
100364	24TH		SACRAMENTO	, Д	1935	HIST.RES.	DOE-34-96-0107-0000			
						PROJ.REVW.	FTA930422A	01/28/96 6	. 54	
100366	4030 24TH ST		SACRAMENTO	а	1932	HIST.RES.	DOE-34-96-0108-0000		Х9	

Page 29 09-18-06	PROG PRG-REFERENCE-NUMBER STAT-DAT NRS CRIT
OFFICE OF HIS1IC PRESERVATION * * * Directory of Properties in the Historic Property Data File for SACRAMENTO County.	PROPERTY-NUMBER PRIMARY-# STREET.ADDRESS NAMES NAMES CITY.NAME OWN YR-C OHP-PROG

																																					_												
Х9	6Y 64	6У	6Y	6Y	Х9	Χ9	7R	7R	7R	7R	7 R	7R	7R	6Y	7K	6Y	6 Y	К9	К9	Х9	Κ9	К9	582	7 R	7 R	38	7R	7R	7R	7R	7R	7R	7 K	۲ , t	4 6	N.	582	7.T	7R	7R	7R	582	582	582	6Y	, t	19 6X	6У	6Y
01/28/96	01/28/96	01/28/96	01/28/96	01/28/96	01/28/96	01/28/96								05/11/89	0	01/28/96	01/28/96	01/28/96	01/28/96	01/28/96	01/28/96	01/28/96	02/06/02														02/06/02	05/22/57							01/28/96	01/28/96	01/28/96	01/28/96	01/28/96 01/28/96
FTA930422A	DOE-34-96-0110-0000	DOE-34-96-0117-0000	FTA930422A	DOE-34-96-0118-0000 FTA930422A	DOE-34-96-0119-0000	FTA930422A	5813-0275-0000	5813-0276-0000	5813-0277-0000	5813-0278-0000	5813-0279-0000	5813-0280-0000	5813-0281-0000	HUD890417C	5813-0282-0000	DOE-34-96-0123-0000 FTA930422A	DOE-34-96-0121-0000	FTA930422A	DOE-34-96-0122-0000	FTA930422A	DOE-34-96-0120-0000	FTA930422A	5813-1209-0000	5813-0283-0000	5813-0284-0000	5813-0935-0000	5813-0285-0000	5813-0286-0000	5813-0287-0000	5813-0288-0000	5813-0289-0000	5813-0290-0000	5813-0291-0000	5813-0292-0000 E013-0393-0000	1813-0273-0000 5813-0094-0000	5813-0936-0000	5813-1212-0000	SHL-0591-0000	5813-0295-0000	5813-0296-0000	5813-0297-0000	5813-0937-0000	5813-0938-0000	5813-0939-0000	DOE-34-96-0128-0000	FTA930422A	FTA930422A	DOE-34-96-0130-0000	FTA930422A DOE-34-96-0131-0000
PROJ.REVW.	HIST.RES.	HIST.RES.	PROJ.REVW.	HIST.RES.	HIST.RES.	PROJ.REVW.	HIST.SURV.	HIST.SURV.	HIST. SURV.	HIST.SURV.	HIST.SURV.	HIST.SURV.	HIST.SURV.	PROJ.REVW.	HIST.SURV.	HIST.RES.	HIST.RES.	PROJ.REVW.	HIST.RES.	PROJ.REVW.	HIST.RES.	PROJ.REVW.	HIST.SURV.	HIST.SURV.	HIST.SURV.	HIST.SURV.	HIST.SURV.	HIST.SURV.	HIST.SURV.	HIST.SURV.	HIST.SURV.	HIST.SURV.	HIST.SURV.	HIST SURV.	HIST SURV	HIST SURV.	HIST.SURV.	HIST.RES.	HIST.SURV.	HIST.SURV.	HIST.SURV.	HIST.SURV.	HIST.SURV.	HIST.SURV.	HIST.RES.	HIST DES	PROJ.REVW.	HIST.RES.	PROJ.REVW. HIST.RES.
	1924	1946		1939	1938		1905	1890	1893	1901	1893	1908	1908		1913	1935	1929				1928		1928	1903	1906	1908	1911	1910	1910	1910	1910	1913	1910	1911	1916	1937	1916		1917	1910	1913	1926	1906	1849	1915	1 925	1	1935	1925
	Д	Д		щ	Д		Þ	Þ	Þ	Þ	n	Þ	D	D	D	Д	ሲ				ሷ		Д	Þ	Þ	Д	D	Þ	D	D	D	D :	o :	> =	o =	οд	Д	Σ	n	D	n	д	Д	Σ	д	Ω	4	Д	Д
	SACRAMENTO	SACRAMENTO		SACRAMENTO	SACRAMENTO		SACRAMENTO	SACRAMENTO	SACRAMENTO	SACRAMENTO	SACRAMENTO		SACRAMENTO		SACRAMENTO		SACRAMENTO	SACRAMENTO	SACRAMENTO	SACRAMENTO	SACRAMENTO	SACRAMENTO	SACRAMENTO	SACRAMENTO	SACRAMENTO	SACRAMENTO	SACRAMENTO	SACKAMENTO	SACRAMENTO	SACRAMENTO	SACRAMENTO	SACRAMENTO	SACRAMENTO	SACRAMENTO	SACRAMENTO	SACRAMENTO	SACRAMENTO	SACRAMENTO	SACRAMENTO	CHURAMENTO		SACRAMENTO	SACRAMENTO						
																							HILLCOURT APARTMENTS			ST FRANCES CHURCH, FRIARY, AND SCH										Y.L.I. ASSOCIATION	BOUDIER PROPERTY	SUTTER'S LANDING					L. LUTENEGGER GROCERY STORY	WINN PARK					
	4090 24TH ST	4421 24TH ST		4631 24TH ST	TO 1717	111 2 7	814 25TH ST	25TH	25TH	25TH	25TH	25TH	25TH	25TH	2014 25TH ST	5281 25TH ST	STATE SOUR	1	2550 26TH AVE		2551 26TH AVE		918 26TH ST	1017 26TH ST	1019 26TH ST	26TH	26TH	26TH	26TH	26TH	26TH	27TH	1012 27TH ST	27TH	27TH	27TH	27TH	28TH ST	511 28TH ST	901 28TH ST	28TH	28TH	28TH	28TH	5860 28TH ST	5880 28TH ST		5890 28TH ST	5904 28TH ST
	100369	100389		100392	70001	#CCOOT	047941	047942	047943	047944	047945	047946	047947	065805	047948	100408	00,000	000	100407		100395		135530	047949	047950	048634	047951	047952	047953	047954	047955	047956	04/95/	047938	047960	048635	135533	090448	047961	047962	047963	048636	048637	048638	100426	100428		100429	100430

U

U

	. PRG-REFERENCE-NUMBER STAT-DAT NRS CRIT
	r NR0
	AT-DAT
	R ST
	NUMBE
18-06	ENCE-
-60	-REFEF
ge 30	PRG
Δ	OWN YR-C OHP-PROG
ty.	OHP-I
Coun	YR-C
MENTO	OWN
SACR	:
e for	臣
ne Historic Property Data File for SACRAMENTO County.	CITY.NAME
ty Da	. CI
Proper	0
oric	:
Hist	:
in th	:
ties	:
Directory of Properties in the His	NAMES
y of	:
rector	:
Di	ADDRESSNP
* * * Directory	ADDRES
NOI	REET.
SERVAT	-# ST
CHIC PRESE	OPERTY-NUMBER PRIMARY-# STREET.ADDRESS
T.:~1,S1	3R PR
OF HI	-NUMBI
OFFICE OF HIS'103.1C)PERTY
J	PRC

Y-NUMBER	PRIMARY-#	STREET. ADDRESS	NAMES	CITY.NAME	OWN	YR-C	OHP-PROG	PRG-REFERENCE-NUMBER	STAT-DAT	NRS CRI	\vdash
							PROJ.REVW.	FTA930422A	01/28/96	Х9	
100431		5920 28TH ST		SACRAMENTO	Δı	1935	HIST.RES.	DOE-34-96-0132-0000	01/28/96	K9	
		į		CENEMED	Ω	1915	PROJ.REVW. HIST.RES.	FTA930422A DOE-34-96-0133-0000	01/28/96	6Y	
100432		5930 28TH ST		SACIONIENTO	4	1	PROJ.REVW.	FTA930422A	01/28/96	К9	
100232		1935 2ND AVE		SACRAMENTO	Д	1912	HIST.RES.	DOE-34-96-0057-0000	01/28/96	6Y 6Y	
100035		1938 OND AVE		SACRAMENTO	Д	1910	FROJ.REVW. HIST.RES.	F1A30422A DOE-34-96-0059-0000	01/28/96	6Y	
0					ı	•	PROJ.REVW.	FTA930422A	01/28/96	6Y 507	
048973			N/RICHARD H	SACRAMENTO	ው ነ	1900	HIST.SURV.	5813-1103-0000		707	
048974		2ND	S RESIDENCE,	SACRAMENTO	ם, נ	1915	HIST.SURV.	5813-1104-0000		20.00	
048975		2ND	DALY HOME, CHRISTENSEN HOME	SACRAMENTO	ביי ב	ו מעטו	HISI.SURV.	5813-1105-0000		582	
048976		2ND	MCMAHON BUILDING, LARIOS PROPERTY	SACKAMENTO	γ , ‡	1925	DECT PEYM	Jaij-IIOG-0000	04/23/86	2S2 C	
069865		2ND		SACKAMENTO	5 F	1001	TET CIEV	5813-1107-0000	0 1 1 1 1 0 0 0 0 0 0 0 0 0 0 0 0 0 0 0		
048977		2ND	CULVER HOUSE, OAK PARK DAY NURSERY	SACKAMENTO	r D	1061	HIST SHRV	3813-1108-0000		582	
048978		SND	FICAL RESIDENCE, KILLION RESIDENCE	SACRAMENTO	цΩ	1896	HIST SHRV.	5813-1109-0000		582	
048979			HINTER RESIDENCE, BILLINGS NEST	SACRAMENTO	, Д,	1905	HIST.SURV.	5813-1110-0000		582	
048980		3968 ZND AVE	DEHABILITATION RESI	SACRAMENTO	ם ב		PROJ.REVW.	HUD891024E	11/22/89	Х9	
066902		ON C		SACRAMENTO	Þ	0	HIST.RES.	NHL-66000219-0058	10/16/66	1D	
048429			FREV RIDG	SACRAMENTO	Þ		HIST.RES.	NHL-66000219-0060	10/16/66	1D	
048431			FRATT BLDG	SACRAMENTO	D	0	HIST.RES.	NHL-66000219-0061	10/16/66	1D	
040432			SKAGGS BUILDING #2	SACRAMENTO	Þ	0	HIST.RES.	NHL-66000219-0048	10/16/66	110	
04847				SACRAMENTO	Ω	0	HIST.RES.	NHL-66000219-0059	10/16/66	1D	
014040			SKAGGS BUILDING #1	SACRAMENTO	Ω	0	HIST.RES.	NHL-66000219-0047	10/16/66	1D	
048418			BANK EXCHANGE BLDG	SACRAMENTO	n	0	HIST.RES.	NHL-66000219-0027	10/16/66	1D	
090464				SACRAMENTO	တ	1853	HIST.RES.	O000-6090-THS	05/22/57	7.	
										i	
090457		2ND ST	WESTERN HOTEL	SACRAMENTO	ഗ	1875	HIST.RES.	SHL-0601-0000	05/22/57	7L	
048405		106 2ND ST	WHAT CHEER HOUSE	SACRAMENTO	Д		HIST.RES.	NHL-66000219-0034	10/16/66	10	
					:	,	HIST.RES.	SHL-0597-0000	05/22/57	7.	
048406		2ND	KING, BARROLL & CO	SACRAMENTO	Þ:	0 (HIST.RES.	NHL-66000219-0035	10/16/66	J :	
048395		SND	HOWARD HOUSE	SACRAMENTO	> ;	၁ (HIST.RES.	NHL-66000219-0024	10/16/66	1 5	
048407		2ND	NATIONAL HOTEL	SACRAMENTO	> ;)	HIST.RES.	NHL-66000219-0036	10/16/66	3 5	
048408		2ND	WINKLE BAKERY	SACRAMENTO	Þ	0	HIST.RES.	NHL-66000219-0037	10/16/66	J :	
048426		116 2ND ST	EBNER'S HOTEL	SACRAMENTO	74		HIST. KES.	NHL-66000ZIY-0055	10/16/66 05/33/53	11	
6				CHILLIAN TO TO	t	C	HIST.KES.	SHL-UBUZ-UUUU	03/27/31	J .	
048396		119 ZND ST	LADY ADAMS BLDG	SACKAMENTO	ъ,	7681	HIST.KES.	NHL-66000219-0025	10/16/66	1.	
702070		TS CINC 1C1	Solid Sidday	OTMENTO	E	c	HIST PES	NHI66000219-0026	10/16/66	9 5	
067270		5 K	552 2ND STREET	SACRAMENTO) =)	PROJ. REVW.	HID900326J	04/11/90		
048384		2ND	FOSTER SALOON	SACRAMENTO	Þ	0	HIST.RES.	NHL-66000219-0013	10/16/66	1D	
048383		2ND	SCHROTH BLDG	SACRAMENTO	D	õ	HIST.RES.	NHL-66000219-0012	10/16/66	1D	
048382		2ND	HALL, LUHRS & COMPANY	SACRAMENTO	Þ	0	TAX.CERT.	537.9-34-0019	07/08/83	2D3	
							HIST.RES.	NHL-66000219-0011	10/16/66	1D	
048381				SACRAMENTO	Þ	0	HIST.RES.	NHL-66000219-0010	10/16/66	1D	
048380		2ND	BAKER - HAMILTON BLDG	SACRAMENTO	Þ	0	HIST.RES.	NHL-66000219-0009	10/16/66	10	
048379		2ND	OUR HOUSE SALOON	SACRAMENTO	D	0	HIST.RES.	NHL-66000219-0008	10/16/66	1D	
048437		ZND		SACRAMENTO	Þ	0	HIST.RES.	NHL-66000219-0066	10/16/66	10	
048402		1006 2ND ST	PONY EXPRESS TERMINAL/B F HASTINGS	SACRAMENTO	Σ	1852	FED. FND. PR	629.0-72-HPF-34-01	01/01/72	7.	
							FED. FND. PR	629.0-71-HPF-34-01	1//10/10	7.	
							HIST RES.	NPS-66000219-0031	10/15/66	1 L	
							HIST.RES.	SHL-0606-0000	05/22/57	7T	
048401		1008 2ND ST	ARCADE HOTEL	SACRAMENTO	Þ	0	HIST. RES.	NHL-66000219-0030	10/16/66	10	
048436		2ND	SMITH BLDG	SACRAMENTO	Þ	0	HIST.RES.	NHL-66000219-0065	10/16/66	10	
					,				:		

	STAT-D
Page 31 09-18-06	G PRG-REFERENCE-NUMBER
ata File for SACRAMENTO County.	IITY.NAME OWN YR-C OHP-PRC
of Properties in the Historic Property Data File for SACRAMENTO County.	NAMES CITY.NAME OWN YR-C OHP-PROG PRG-REFERENCE-NUMBER STAT-D
* Directory of	STREET. ADDRESS
OFFICE OF HISTLANCE PRESERVATION * *	PROPERTY-NUMBER PRIMARY-# STREET.ADDR

CE OF HISTOMAC PRESE FY-NUMBER PRIMARY-#	CE OF HISTOLLG PRESERVATION * * * Directory of IY-NUMBER PRIMARY-# STREET.ADDRESS	Directory of Properties in the Historic Property NAMES	Data File for CITY.NAME	SACRAMENTO OWN Y	YR-C	County. Page TR-C OHP-PROG F	PRG-REFERENCE-NUMBER	STAT-DAT	NRS CR	CRIT
048400	1012 2ND ST	ADAMS EXPRESS BLDG	SACRAMENTO	Д	1853	HIST.RES.	NHL-66000219-0029	10/16/66	1D	
				:		HIST.RES.	SHL-0607-0000	05/22/57	71.	
048435	1015 2ND ST	PIONEER TELEGRAPH STATION	SACRAMENTO	Þ		HIST.RES. HIST PFS	NHL-66000219-0064 SHI:-0366-0000	10/16/66	1D 71,	
090463	1018 2ND ST	SITE OF ORLEANS HOTEL	SACRAMENTO	Σ	1852	HIST.RES.	SHL-0608-0000	05/22/57	7.T	
048440	2ND	CARPENTER BLDG	SACRAMENTO	D	0	HIST.RES.	NHL-66000219-0069	10/16/66	1D	
048439	2ND	ST CHARLES STORE	SACRAMENTO	D		HIST.RES.	NHL-66000219-0068	10/16/66	10	
073839	1026 2ND ST	UNION HOTEL	SACRAMENTO	ц	1855	TAX. (NPS)	000478CA780011	10/11/78	22 t	
048438	TS CINC 7501	MORSE RIDG	SACRAMENTO	ħ	0	HIST.RES. TAX.(NPS)	NHL-66000219-0028 021882CA	10/16/66	1D 2D	
04040	ZNZ)		HIST.RES.	NHL-66000219-0067	10/16/66	110	
073840	1030 2NC ST	BANK EXCHANGE BIIIIDING	SACRAMENTO	Д	1855	TAX. (NPS)	000578CA780012	10/11/78	2D	
048423		DEMOCRATIC STATE JOURNAL	SACRAMENTO	Þ		HIST.RES.	NHL-66000219-0052	10/16/66	1D	
048422	2ND	RIVETT-FULLER BLDG	SACRAMENTO	D		HIST.RES.	NHL-66000219-0051	10/16/66	1D	
048421	2ND	GOODELLS CARPENTER SHOP	SACRAMENTO	D	0	HIST.RES.	NHL-66000219-0050	10/16/66	1D	
048441	2ND	ш.	SACRAMENTO	Þ	0	HIST.RES.	NHL-66000219-0070	10/16/66	1D	
048420	2ND	SACRAMENTO ENGINE COMPANY #3	SACRAMENTO	D	0	HIST.RES.	NHL-66000219-0049	10/16/66	1D	
048417	1124 2ND ST	PACIFIC STABLES	SACRAMENTO	n		HIST.RES.	NHL-66000219-0046	10/16/66	10	
048416	1128 2ND ST	CLARENDON HOTEL	SACRAMENTO	D	0	HIST.RES.	NHL-66000219-0045	10/16/66	1D	
048575	1801 2ND ST	THOMPSON-DIGGS COMPANY	SACRAMENTO	д	1912	HIST.RES.	DOE-34-02-0021-0000	12/24/02	282	
						PROJ.REVW.	FCC020724I	12/24/02	2S2	
				:		HIST.SURV.	5813-0876-0000		282	
047907			SACRAMENTO	D 1		HIST.SURV.	5813-0241-0000	007	¥ ;	
100418	2701 32ND AVE		SACRAMENTO	Д	1945	HIST.RES.	DOE-34-96-0125-0000	01/28/96	6 Y	
			OHIVELY R CO R O	£	0	PROJ.REVW.	FTA930422A	01/28/96	6Y	
100421	Z/IU 3ZND AVE		SACKAMENTO	74		HISI KES.	DOE-34-96-0126-0000	06/00/10	- i	
	di c	mingration Increased	Official	ŗ	,	PROJ.KEVW.	FTA930422A	05/87/10	אס ע הנ	
049003	2549 32ND ST	CONCEPTION CON	SACKAMENTO	זי נ	1930	HIST.SURV.	5813-1132-0002		של הנ	
049002	32ND	SACKAMENTO CHOKCH OF THE IMMACOLAT	SACKAMENTO	די כ	1915	HIST SUKV.	5813-1132-0001		שני תנ	
049004	JAN CE	CHITECH OF THE	SACRAMENTO	ц Д	1920	HIST.SORV.	5813-1132-0004		שׁ בּ	
127045	מאגנ השגג	CHURCH OF THE	SACRAMENIO	γ	1930	HISI SUKV.	DOB: 34 - 00 - 0007 - 0000	00/00/30	מה א	
0,000	2320		SACKAMENIO	հ	1730	HISI.KES.	1111100001=0001=0000	00/60/00	ı c	
124974	2332 33RD ST	S312 31RD ST	CHURAMENTO	Δ	1914	PROJ.REVW. HIST RES	HUDUU602E DOF-34-00-0002-0000	00/60/00	6 Y 6 S	
	}	2	Secretain	4	# 1 / 1	DECT PEVW	HIDOORORO	00/60/10	10	
079737	3101 33RD ST		SACRAMENTO	11	1928	PROJ. REVW	HID9301118	00/60/10	70	
)	1	PROJ. REVW.	HUD930111A	01/11/93	7.7	
100424	2734 34TH AVE		SACRAMENTO	Д	1922	HIST.RES.	DOE-34-96-0127-0000	01/28/96		
						PROJ. REVW.	FTA930422A	01/28/96	Х9	
065133	34TH		SACRAMENTO	D		PROJ. REVW.	HUD870406G	04/09/87	Х 9	
067495	34TH		SACRAMENTO	д	1920	PROJ.REVW.	HUD900618K	07/18/90	6Y	
048855	34TH		SACRAMENTO	Д	1913	HIST.SURV.	5813-0990-0020		5D2	
048856	34TH		SACRAMENTO	Д	1913	HIST.SURV.	5813-0990-0021		5D2	
048864	34TH		SACRAMENTO	Д	1913	HIST.SURV.	5813-0990-0029		5D2	
048863			SACRAMENTO	д	1913	HIST.SURV.	5813-0990-0028		5D2	
048862	34TH		SACRAMENTO	д	1913	HIST.SURV.	5813-0990-0027		5D2	
048801			SACRAMENTO	Д		HIST.SURV.	5813-0990-0026		5D2	
048843	Z835 35IH SI	FIGGLY WIGGLY GROCERIES	SACRAMENTO	Д		HIST.SURV.	5813-0990-0011		5D2	
048842	35TH	W I FOSTER BUILDING, LYONS HARDWAR	SACRAMENTO	ሷ ፤		HIST.SURV.	5813-0990-0008		38	
048841	35TH		SACKAMENTO	ביי ב		HIST. SURV.	5813-0990-0007		5D2	
048840	35TH	SWIGHTING STEHTTEN	SACRAMENIO	זי נ		HIST.SURV.	5813-0990-0006		N.	
048839	35TH	SACRAMENTO EAGLES HALL	SACKAMENTO	ב, ב	1261	HIST.SURV.	5813-0990-0005		38	
048838	35TH		SACRAMENTO	цΩ		HIST.SURV.	5813-0390-0004		בעל נהן	
130861	35TH		SACRAMENTO	цО		HIST RES	3813-U39U-UUU3 DOE-34-02-0004-0000	60/06/60	2U2 6V	
) T. 1771 T. 1	4		PROJ.REVW.	DOE-34-02-0004-0000 HTD020304C	03/20/02	67	
) # o f o wo d o ii	03/40/04	0	

	S
	NR
	-DAT
	R STAT-DAT NRS
	BER
9(NON-3
-18-	RENCI
60	-REFE
Page 32 09-18-06	. PRG-REFERENCE-NUMBER
Pac	00.
	IP-PR
unty	Ö Ö
TO CC	YR-
PAMEN	OWN
SACI	:
e for	: :
a Fil	Y.NAM
/ Date	CIT
in the Historic Property Data File for SACRAMENTO County.	
c Pro	:
stori	:
e His	
in th	:
ies	:
opert	MES.
of Pr	. NA
Directory of Prope	:
Directory of Propert	:
*	ADDRESS N
*	ADDRE
NO	STREET. ADDRES
RVAT	STR
PRESE	#
OFFICE OF HISTORIC PRESERVATION	PRIMARY
FFICE OF HISTORIC	BER
E OF	Y-NUM
)FFIC.	ROPERTY-NUMBER
J	PR(

E OF HISTORIC PRESERVATION Y-NUMBER PRIMARY-# STREE	VATION * * * * STREET.ADDRESS.	Directory of Properties in the Historic Property Data File for SACRAMENTO County.	<pre>roperty Data File fc CITY.NAME</pre>	r sacrament	TO Coun YR-C	oty. Page OHP-PROG P	e 32 09-18-06 PRG-REFERENCE-NUMBER	STAT-DAT	NRS (CRIT
			כייייייייייייייייייייייייייייייייייייי	Ė		WYNG TOOG	HTTP880811TF	88/80/60	Х9	
066848	36TH		SACKAMENTO	ο Δ	1927	PROT REVW	HID940114G		К9	
087637	36.TH		CHURINICAL	Д	1921	PRO.T. REVW.	HTD950118B		K9	
094590			SACRAMENTO	, Δ	1915	HIST.RES.	DOE-34-96-0134-0000		6Y	
100435	2/90 38TH AVE			,		PROJ. REVW.	FTA930422A		К9	
109656	3171 38TH AVE		SACRAMENTO	Д	1930	PROJ.REVW.	HUD970624D	07/08/97	49	
048981		OAK PARK GARAGE, ARCTIC	REFRIGERAT SACRAMENTO	Д	1917	HIST.SURV.	5813-1111-0000		582	
048982		LEWIS RESIDENCE, FURTADO RE	RESIDENCE SACRAMENTO	ሷ	1909	HIST.SURV.	5813-1112-0000		SS .	
048983				Д	1885	HIST.SURV.	5813-1113-0000		7	
048984	3RD	BUILDING, WOODRUFF	BUILDING SACRAMENTO	Ъ	1915	PROJ.REVW.	HUD870326F	04/23/87		Ü
						HIST.SURV.	5813-1114-0000			r
065155	3450 3RD AVE		SACRAMENTO	n		PROJ. REVW.	HUD870326G			ر.
080529	3716 3RD AVE		SACRAMENTO	D	1928	PROJ.REVW.	HUD930209E		7 K	
067494	4338 3RD AVE			Д.	1925	PROJ.REVW.	HUD900618J		, i	
090387	3RD ST	CALIFORNIA'S FIRST PASSENGER RAILR		Д	1855	HIST.RES.	SHL-0526-0000	03/0//55	7 F	
090467	3RD	PIONEER MUTUAL VOLUNTEER FIREHOUSE	ES	Д, (1854	HIST.RES.	SHL-UBIZ-UUUU	05/22/5/	1 1	
090466	3RD	ORIGINAL SACRAMENTO BEE BUILDING		ם מ	1001	HISI.RES.	SAL-0811-0000	1 / 1 / 1 / 1 / 1 / 1 / 1 / 1 / 1 / 1 /	, K	
047689			SACKAMENIO	4 ‡	1001	DDO: DEVM	HITDRAGGIAB	10/12/89		
066884	40TH		SACRAMENTO) <u>;</u>	100	PROG. REVM.	HIDSOOSOF		, X	
069145	40TH		SACKAMENTO	5 4	1930	PROU . REVM .	HIDOSOGO ON		· 4	
155810	40TH		SACRAMENTO	A :	1920	PROOTENW.	HUDOJOJOSO		· >	
070067	40TH	;	6	> 4	1920	THE CHAIN	HUD910208A	10/11/00	7.R	
048800	42ND	KYLES TEMPLE A M E ZION CHURCH,	5	Σ ₄ ;	1910	HISI.SURV.	IIII O O O O O	10/00/40	. >	
070374	2758 43RD ST		SACRAMENTO	Þ	1771	PROJ. KEVW.	HUDSIO620A	05/17/91	, A	
		!		:		PROG. REVM.	HODSIO423E	10/11/01	, , , ,	
066894	44TH	SING AND	REDEVELOPME SACRAMENTO	>		PROG. KEVW.	HUDBSUSTSB	60/67/07	٠,	
065664	44TH	REHABILITATION	SACRAMENTO	D :			HUD890119B	02/11/89	6 Y	
069194	45TH		SACRAMENTO	D I	1930		HUD901004D	10/30/90	o k	
065878	4509 49TH ST		SACRAMENTO	D		PROJ.REVW.	HUD890511A	68/80/90	, F	
100338	2101 4TH AVE		SACRAMENTO	Δ.	1918	HIST.RES.	DOE-34-96-0097-0000	01/28/96	6Y	
					,		FTA930422A	01/28/96	6Y	
135867	3143 4TH AVE		SACRAMENTO	д	1902		DOE-34-02-0013-0000	12/16/02	Т9	
						PROJ.REVW.	HUD021206I	12/16/02	6Y	
067060	4TH			D			HUD891227A	01/16/90	6У	
048985	3414 4TH AVE	FIRE STATION NO.6/OAK PARK FIRE	FIRE ST SACRAMENTO	Σ	1915		NPS-91000484-0000		18	
						HIST.SURV.	5813-1115-0000	04/25/91	18	
						NAT.REG.	34-0015	04/25/91	T.S.	
							537.9-34-0001	01/13/89	283	
048854	4TH		SACRAMENTO	щ	1913		5813-0990-0019		5D2	
048853	4TH		SACRAMENTO	д	1914		5813-0990-0018		5D2	
048850	4TH		SACRAMENTO	Д	1908		5813-0990-0015		5D2	
048849	4TH		SACRAMENTO	Q.	1908		5813-0990-0014		5D2	
758877	3439 4TH AVE		SACRAMENTO	O ₄	1913		HUD920624C	08/04/92	6Y	
				1			5813-0990-0017		502	
048851	4 TH		SACRAMENTO	Д	1905		5813-0990-0016		N/	
048844	4.TH	ELIABETH APARTMENTS	SACRAMENTO	Δ,	1908		5813-0990-0009		5D2	
049036	4 TH		SACRAMENTO	д	1910		5813-1163-0000			
4390	4322 41H AVE	DONLAP'S DINING ROOM	SACKAMENTO	Δ,	1907		NPS-92000308-0000	04/02/92	ı S	AB
						HIST.SURV.	5813-1166-0000	04/02/92		AB
237000		TO THE O		1		NAT.REG.	34-0022	04/02/92	18	
0.40403	4 T H	SITE OF CHINA SLOUGH		Д :		HIST.RES.	SHL-0594-0000	05/22/57	7.L	
046370	4.T.H	CALLFORNIA FRUIT BUILDING,	CITIZEN SACRAMENTO	Д	0	HIST.SURV.	5813-0877-0000		3.5	
047691	1911 ATH CT	UNK, CAPE VERDE GRILLE	SACRAMENTO	<u>α</u> ;	0 ,		5813-0878-0000		582	
047692	414		SACRAMENTO	: כ	1907		5813-0002-0000		7R	
047693	4 TH		SACKAMENTO)	1903		5813-0003-0000		7. E	
1	7		OHCHALIENTO	ס	107	HIST.SUKV.	5813-0004-0000		저/	

	NR				
	STAT-DAT				
Page 33 09-18-06	S				
County. Pa	R-C OHP-PROG.				
) OLN	EZ NI				
CRAME	ŏ.				
ties in the Historic Property Data File for SACRAMENTO County.	CITY.NAME				
toric Property					
es in the His					
of Properti	. NAMES				
Directory o					
* *	. ADDRESS				
RVATION	STREET.ADDRES				
LUKIC PRESE	PRIMARY-#				
OFFICE OF HISTORIC PRESERVATION	PROPERTY-NUMBER PRIMARY-				

S OF HISTORIC PRESERVATION	* * * *	of Properties in the	Historic Property Data File for SACRAMENTO County.	CRAMENTO OWN	County YR-C 0	y. Page 33 OHP-PROG PRG	33 09-18-06 PRG-REFERENCE-NUMBER	STAT-DAT NRS	CRIT
	SIKEEI.AUDKESS	:							
047694	1917 4TH ST		SACRAMENTO	Ω		HIST.SURV.	5813-0005-0000	7R	
047695	9 4TH		SACRAMENTO	D		HIST.SURV.	5813-0006-0000	7R	
047696	4TH		SACRAMENTO	D		HIST.SURV.	5813-0007-0000	7R	
047697	4TH		SACRAMENTO	Ω		HIST.SURV.	5813-0008-0000	7R	
047698	4 TH		SACRAMENTO	D		HIST.SURV.	5813-0009-0000	7R 	
047699	2024 4TH ST		SACRAMENTO	D		HIST.SURV.	5813-0010-0000	7R	
047700	4TH		SACRAMENTO	Ω		HIST.SURV.	5813-0011-0000	7R	
048859	3333 4TH ST		SACRAMENTO	Д		HIST.SURV.	5813-0990-0024	5D2	
048857	3342 4TH ST		SACRAMENTO	ф		HIST.SURV.	5813-0990-0022	502	
048858	3345 4TH ST		SACRAMENTO	Д		HIST.SURV.	5813-0990-0023	5D2	
048797	4TH	DUPLEX DINING ROOM, GEORGE DUPLEX	SACRAMENTO	д	1915 H	HIST.SURV.	5813-0982-0000		
067125	3601 53RD ST		SACRAMENTO	D	д	PROJ.REVW.	HUD900205E		
066601	4218 54TH ST		SACRAMENTO	Þ	д	PROJ.REVW.	HUD880408B		
009990	4024 55TH ST		SACRAMENTO	D	д	PROJ.REVW.	HUD880408C		
067013	825 56TH ST		SACRAMENTO	Þ		PROJ.REVW.	HUD891120G	12/26/89 6Y	
048986	STH AVE	JOYLAND, MCCLATCHY PARK	SACRAMENTO	Σ		HIST.SURV.	5813-1116-9999	N/	
048866	5TH AVE	OAK PARK REDEVELOPMENT AREA	SACRAMENTO	Д	1905 H	HIST.SURV.	5813-0990-9999	5D2	
048988	3280 5TH AVE	WELL BABY CLINIC, MCGEORGE SCHOOL	SACRAMENTO	Q,		HIST.SURV.	5813-1118-0000	N.	
048989	STH	KRAMER RESIDENCE, LEGAL AID CLINIC	SACRAMENTO	Д		HIST.SURV.	5813-1119-0000	582	
048860	3301 5TH AVE	OAK PARK BRANCH LIBRARY	SACRAMENTO	Σ	1929 H	HIST.SURV.	5813-0990-0025	5D2	
					H	HIST.SURV.	5813-1120-0000	38	
048836	3451 STH AVE		SACRAMENTO	Д		HIST.SURV.	5813-0990-0001	38	
048991	STH	JANEK AND SCURFIELD	SACRAMENTO	Д	1910 H	HIST.SURV.	5813-1121-0000	NL	
047701	STH		SACRAMENTO	D	1890 H	HIST.SURV.	5813-0012-0000	7R	
047702	STH		SACRAMENTO	n	1880 H	HIST.SURV.	5813-0013-0000	7R	
048578	STH		SACRAMENTO	Д	Н 0	HIST.SURV.	5813-0879-0000	582	
048798	STH	SACRAMENTO PRODUCE CO, LUCKY FRUIT	SACRAMENTO	Д	1932 H	HIST.SURV.	5813-0983-0000	7R	
048987	STH	HALBERT HA	SACRAMENTO	д	1916 H	HIST.SURV.	5813-1117-0000	582	
100351	E HH		SACRAMENTO	Д		HIST.RES.	DOE-34-96-0103-0000	01/28/96 6Y	
10001	0			ı		PROJ.REVW.	FTA930422A		
048992	3240 6TH AVE	PRYOR HOUSE, KWELT RESIDENCE	SACRAMENTO	Д	1895 H	HIST.SURV.	5813-1122-0000	NL	
077680	HT9		SACRAMENTO	. p		PROJ.REVW.	HUD920827B	09/29/92 6Y	
048579	H L	OTHER STORY OF THE	CTNEMARIO	р		HIST BES	DOE-34-99-0004-0000		
1					•	PRO,T. REVW.	FTA970129A		
					4 22	HIST.SURV.	5813-0880-0000		
					111	HIST.RES.	SHL-0633-0002	06/16/70 7L	
048580	813 6TH ST	SACRAMENTO HALL OF JUSTICE/SACRAME	SACRAMENTO	Σ	1915 H	HIST.RES.	DOE-34-99-0005-0000		
					ш	PROJ.REVW.	FTA970129A	07/26/99 252	
					Н	TAX.CERT.	537.9-34-0064		
					щ	HIST.RES.	NPS-99001179-0000	09/24/99 1S	Ü
					2	NAT.REG.	34-0057	01/16/99 38	U
					114	HIST.SURV.	5813-0881-0000		
090468	915 6TH ST	SITE OF CONGREGATIONAL CHURCH	SACRAMENTO	Д	1849 H	HIST.RES.	SHL-0613-0000	05/22/57 7L	
047704	1901 6TH ST		SACRAMENTO	D	1880 H	HIST.SURV.	5813-0014-0000	7R	
048581	1915 6TH ST	PARIS FRENCH BAKERY, SACRAMENTO TO	SACRAMENTO	Д		HIST.SURV.	5813-0882-0000	582	
047705	2104 6TH ST		SACRAMENTO	n	1885 H	HIST.SURV.	5813-0015-0000	7R	
048993	3233 7TH AVE	KROUGH HOUSE	SACRAMENTO	Д		HIST.SURV.	5813-1123-0000	582	
091796	3928 7TH AVE		SACRAMENTO	Д		PROJ.REVW.	HUD940826A	10/14/94 6Y	
066304	4408 7TH AVE	RESIDENTIAL REHABILITATION	SACRAMENTO	n	ц	PROJ. REVW.	HUD871015C	11/09/87 GY	
089507	7TH ST	SITE OF FIRST AND SECOND STATE CAP	SACRAMENTO	U	ш,	HIST.RES.	SHL-0869-0000		
090602	7TH ST	FIRST JEWISH SYNAGOGUE OWNED BY A	SACRAMENTO	Σ	1852 H	HIST.RES.	SHL-0654-0000	07/28/58 7L	
047707	7TH		SACRAMENTO	n		HIST.SURV.	5813-0017-0000	7R	
047706	7TH			Þ		HIST.SURV.	5813-0016-0000	7R	
087649	715 7TH ST	SACRAMENTO AFRICAN METHODIST EPISC	SACRAMENTO	Σ	1850 H	HIST.RES.	SHL-1013-0000		
					o)	ST.HS.LDMK	34-0033	05/19/94 7L	
					Ľ	HIST.SURV.	5813-0984-0000	7R	

CRIT	טט		AC AC	U		AC
NRS	38 582 282 282 282 38 18	3.8 6.7 6.7 6.7 6.7 7.8 6.7 6.7 6.7	7R 11D 3.8S 2.D3 11D 11D	11S 33S 64Y 66Y 66Y 66Y	6Y 6Y 6Y 7R 7R 6Y 6Y 6Y 6Y	6Y 6Y 3D 3D 3D 3D 3D
STAT-DAT	07/26/99 07/26/99 02/16/96 02/16/96	02/06/02 07/26/99 07/26/99 07/26/99 07/26/89 09/11/89 05/17/95	07/26/84 01/05/76 10/20/86 07/26/84 01/05/76	04/20/82 01/21/82 11/05/75 07/26/99 07/26/99 07/26/99	07/26/99 02/06/02 07/26/99 07/26/99 02/06/02 07/26/99 07/26/99	01/28/90 03/14/91 06/02/92 01/26/84 01/05/76
Je 34 09-18-06 PRG-REFERENCE-NUMBER	5813-0884-0000 5813-0885-0000 DDE-34-99-0008-0000 FTA970129A 5813-0886-0000 NPS-96000108-0000 34-0043	5813-0887-0000 5813-1292-0000 DOE-34-99-0009-0000 FTA970129A DOE-34-99-0010-0000 FTA970129A 5813-0888-0000 5813-0889-0000 HUD890627A HUD890814B DSA-34-SPS-3142 DSA-34-SPS-3143	5813-0018-0000 NPS-84000936-0003 5813-0019-0000 537.9-34-0006 NPS-840000936-0010 S813-0020-0000	CABZO118 NPS-8200236-0000 5813-0021-0000 5813-0022-0000 DOE-34-99-0012-0000 FTA970129A 5813-0890-0000 DOE-34-99-0014-0000 FTA970129A	FTA970129A 5813-1293-0000 DOE-34-99-0016-0000 FTA970129A 5813-0891-0000 5813-1294-0000 DOE-34-99-0017-0000 FTA970129A 5813-0892-0000 DOE-34-96-0104 FTA93042-2	HUD910206C HUD910206C HUD920512A 5813-0956-9999 NPS-84000929-0001 5813-0056-0012 5813-0956-0013
lty. Page OHP-PROG I	HIST. SURV. HIST. RES. PROJ. REVW. HIST. SURV. HIST. RES. NAT. REG.	HIST. SURV. HIST. RES. PROJ. REVW. HIST. RES. PROJ. REVW. HIST. SURV. HIST. SURV. PROJ. REVW. PROJ. REVW. HIST. RES.	HIST.SURV. HIST.RES. HIST.SURV. TAX.CERT. HIST.RES. HIST.RES.	HIST. (RPS) HIST. RES. HIST. SURV. HIST. SURV. HIST. SURV. HIST. SURV. HIST. RES. PROJ. REVW.	PROJ. REVW. HIST. SURV. HIST. RES. PROJ. REVW. HIST. SURV. HIST. SURV. PROJ. REVW. PROJ. REVW. HIST. REVW.	PROJ. REVW. PROJ. REVW. HIST. SURV. HIST. SURV. HIST. SURV. HIST. SURV.
SACRAMENTO County	0 0 1868 1921	1929 1930 1934 0 0	1902 1881 1896 1894	1872 1941 0 1923	1887 1937 1928 1930 0	1916 1922 1849 1911 1880 1878
AMENT OWN	0 4 4	עממהה ה הה	n n	אם מם פ	д <u>д</u> р дд	
Data File for CITY.NAME	SACRAMENTO SACRAMENTO SACRAMENTO SACRAMENTO	SACRAMENTO SACRAMENTO SACRAMENTO SACRAMENTO SACRAMENTO SACRAMENTO SACRAMENTO SACRAMENTO SACRAMENTO	SACRAMENTO SACRAMENTO SACRAMENTO SACRAMENTO	SACRAMENTO SACRAMENTO SACRAMENTO SACRAMENTO	SACRAMENTO SACRAMENTO SACRAMENTO SACRAMENTO SACRAMENTO	SACRAMENTO SACRAMENTO SACRAMENTO SACRAMENTO SACRAMENTO SACRAMENTO
Directory of Properties in the Historic Property	SAC COUNTY JAIL JOHN ARNOLD & COMPANY - GROCERY, S PIONEER HALL MERCHANTS NATIONAL BANK OF SACRAME	JOE SUN ANNEX FLAGSTONE HOTEL CLACK BUILDING / SEVENTH STREET BE HOTEL CLAYTON, HOTEL MARSHALL GRACE DAY CENTER FIRE STATION #5	MESICK HOUSE	EDDIE CUEVAS BAIL BONDS SACRAMENTO TITLE & INSURANCE CO, W CHINA CLIPPER RESTAURANT LAWRENCE LEW BUILDING	LUCAS TAMALE PARLOR OPTOMETRIST OFFICE/ TEXAS MEXICAN JOHN SHORT BUILDING / ARTHUR MURRA ROYAL TYPEWRITER COMPANY AMERICAN CASH APARTMENTS, BEL-VUE	9TH STREET PLAZA PARK HISTORIC DIS ST LOUIS SALOON JONES & INGRAM-BLACKSMITHS, HFC FI THE PEOPLES ACCEPTANCE BUILDING, S
* * * F.ADDRESS	814 7TH ST 923 7TH ST 1009 7TH ST 1015 7TH ST	1109 7TH ST 1111 7TH ST 1113 7TH ST 1909 7TH ST 3979 8TH AVE 4050 8TH AVE	406 8TH ST 510 8TH ST 515 8TH ST 517 8TH ST	518 8TH ST 809 8TH ST 919 8TH ST 1009 8TH ST	1109 8TH ST 1110 8TH ST 1111 8TH ST 1115 8TH ST 1117 8TH ST 2338 9TH AVE	3278 9TH AVE 4588 9TH AVE 9TH ST 515 9TH ST 1009 9TH ST 1015 9TH ST
OFFICE OF HISTOKIC PRESERVATION PROPERTY-NUMBER PRIMARY-# STREE	048583 048584 048585 048586	135664 123327 123328 048587 048588 065982 066118	047708 048724 048731 048732	047709 123330 048589 123332	048590 135665 123336 048591 100352	070069 077056 048696 048689 048690

OFFICE OF HIPROPERTY-NUMBI

	* 4 4	the Historic	Data File for SACRAMENTO County.	AMENTO	P- PROG	Page 35 09-18-06	STAT-DAT NRS	SCRIT
I'Y-NUMBER PRIMAKY-#	SIREELADDRESS	NAMES						
048692	1019 9TH ST	SACRAMENTO 100F TEMPLE	SACRAMENTO			. 5813	30	
048693	1107 9TH ST	FORUM BUILDING	SACRAMENTO	Ъ 1	HIST.		3D	
048694	9TH	SILLER BUILDING, CAPITAL PARK HOTE	SACRAMENTO		112		3D	
048592	1220 9TH ST	SUTTER CLUB	SACRAMENTO	Ъ 0			38	
048593	2014 9TH ST	SACRAMENTO FIRE DEPARTMENT HOUSE #	SACRAMENTO				582	01
047710	2016 9TH ST		SACRAMENTO		1897 HIST.SURV		7R	
047711	9TH		SACRAMENTO	U 1			7R	
047712	9TH		SACRAMENTO		1895 HIST.SURV		7R	
047713	9TH		SACRAMENTO		1913 HIST.SURV	7. 5813-0027-0000		
047713	AU A		SACRAMENTO		PROJ.REVW	7. HUD890201A		
063631	1014	SACRAMENTO COUNTY-FIRE/CRASH BLDG	SACRAMENTO		1967 HIST.RES.	DSA-34-SPS-3141	05/04/95 6J	
0.00143	AINFORT	COUNTY - ELECTRICAL	SACRAMENTO		1961 HIST.RES.	DSA-34-SPS-3140	05/24/95 6J	
791960	AINFORT	בייים אביי	SACRAMENTO				05/22/57 7L	
090450	ALHAMBKA	NEW DELVELLA CEREICAL	CACRAMENTO	. =				
047964	ALHAMBKA	EDITORITY TO THE TOWNERS TITLETON	CACIONATIO				NL	
048639	ALHAMBKA	LUBRUUSE	SACIONALIS				582	01
048640	ALHAMBRA	PARK GAS	SACRAMENTO				5075	
048641	ALHAMBRA		SACKAMENTO	ъ t			100 F	
048642	ALHAMBRA	BOYD & COFFING-AUTOS, VANDENBERG M	SACKAMENTO				YA CO/80/11	,
135177	2611 ALHAMBRA BLVD		SACKAMENTO		1930 HIST.RES. PROJ.REVW			
	Chita Reconstitute 0000		SACRAMENTO	Д	1950 HIST.RES.	DOE-34-02-0009-0000	11/08/02 6Y	
135184	2629 ALMAMBKA BLVD						11/08/02 6Y	
7000	TIN NEDIGEME TOPE	DESTDENTIAL REHABILITATION	SACRAMENTO	Ω	PROJ. REVW	W. HUD871015B	11/09/87 6Y	
006303		CTCH HOMES	SACRAMENTO		1940 HIST.RES.		12/21/94 6Y	
0.7407.2	ZZIO AMBAICAN AVE						12/21/94 6Y	
25530	2750 AMERICAN AVE	HOTTETT. TTARHER BUTSION	SACRAMENTO	Ω	PROJ. REVW	W. HUD880627P	07/26/88 6Y	
1000 L	A 700 AMEDICAN AVE	AC-90	SACRAMENTO	י ני	PROJ. REVW			
141622	OGO ABCADE BIXTO		SACRAMENTO		1953 HIST.RES.			
670171								
094077	30 ARDEN WY	BUCK PROPERTY	SACRAMENTO	,	1940 HIST.RES.		12/21/94 6Y	
					PROJ. REVW	W. FHWA941013A	12/21/94 6Y	
094078	58 ARDEN WY	LAWSON PROPERTY	SACRAMENTO	-	1940 HIST.RES.		12/21/94 6Y	
					PROJ.REVW	й. FHWA941013A	12/21/94 6Y	
074142	62 ARDEN WY	CLINO PROPERTY	SACRAMENTO	n.	1938 HIST.RES.	. DOE-34-94-0009-0000	94	
					PROJ.REVW	и. FHWA941013A	12/21/94 6Y	
					PROJ.REVW		91	
094080	109 ARDEN WY	SCOTT RESIDENCE	SACRAMENTO		1935 HIST.RES.			
							94	
094081	116 ARDEN WY	BRIGGS PROPERTY	SACRAMENTO		1921 HIST.RES.			
							94	
094082	117 ARDEN WY		SACRAMENTO		1925 HIST.RES.			
094083	124 ARDEN WY	STRONGMAN HOUSE	SACRAMENTO		1920 HIST.RES.			
						. FHWA941013A		
094084	125 ARDEN WY	CONGRAVE HOUSE	SACRAMENTO	_	1914 HIST.RES.			
200700	עונו ואידורות בכן		OHIGH REPORT OF THE PERSON NAMED AND PER	•	L		12/21/94 6Y	
000	ANDEN	INIELBARK / OUKIN FROFEKII	SACKAMENIO	•	1935 HISI.KES. PROT REVW	. DOE-34-94-0016-0000		
094086	151 ARDEN WY	MADDERA HOUSE	SACRAMENTO		1937 HIST.RES.			
094088	167 ARDEN WY	SCHRADER HOUSE	SACRAMENTO	D	1926 HIST.RES.			
00000	אין ואפומג פני	הסייסיי מדינריי ההסייאיוי		•			46	
600#60	1/5 AKDEN WI	Chauser, KENI HOUSE	SACKAMENTO	•	1935 HIST.RES.	. DOE-34-94-0020-0000	12/21/94 6Y	
094090	183 ARDEN WY	N. J. JENSEN HOUSE	SACRAMENTO	n	1922 HIST.RES.			

	A
	r NR.
	STAT-DAT
Page 36 09-18-06	PRG-REFERENCE-NUMBER
County. Pag	R-C OHP-PROG
TENTO	MIN Y
Data File for SACRAM	CITY.NAME C
cies in the Historic Property Data File for SACRAMENTO County.	
* Directory of Properties	ADDRESS NAMES.
* * * N	ET.ADDRESS.
OFFICE OF HIST C PRESERVATION	PROPERTY-NUMBER PRIMARY-# STREET.ADDRESS.

OF HIST LAC PRESERVATION :- NUMBER PRIMARY-# STREE	* * * T.ADDRESS	f Properties in the NAMES	Historic Property Data File for SACRAMENTO County.	OWN YF	P-PROG	Page 36 09-18-06 PRG-REFERENCE-NUMBER	STAT-DAT	NRS	CRIT
094095	263 ARDEN WY	REASE PROPERTY	SACRAMENTO	51	PROJ.REVW. 1935 HIST.RES.	FHWA941013A DOE-34-94-0025-0000 ELWA941013A	12/21/94 6 12/21/94 6	6Y 6Y 6Y	
094096	269 ARDEN WY	EDSON O. REASE PROPERTY	SACRAMENTO	13	1922 HIST.RES. PROJ.REWW.	IIIIIIIIIIIIIIIIIIIIIIIIIIIIIIIIIIIIII		6Y 6Y	
065220	273 ARDEN WY	R. A. SWEET PROPERTY	SACRAMENTO	U 15	1913 HIST.RES. PROJ.REVW.	DOE-34-94-0028-0000 FHWA941013A		6Y 6Y	
094098	279 ARDEN WY	A. W. SWEET PROPERTY	SACRAMENTO	13	PROJ.REVW. 1913 HIST.RES.	HUD870612M DOE-34-94-0029-0000 FHW89410138	06/24/87 (12/21/94 (12/21/94 (6Y 6Y 6Y	
094099	283 ARDEN WY	CHAPMAN PROPERTY	SACRAMENTO	1.5	1935 HIST.RES.	EHWAS41013A DOE-34-94-0030-0000 FHWAS41013A		6Y 6Y	
094100	285 ARDEN WY	ANDREW CARLOS PROPERTY	SACRAMENTO	13	1923 HIST.RES.	DOE-34-94-0031-0000		Z	
9000	ATTITION OF THE STATE OF THE ST	BITTIDING #423 / ELECTRONIC MAINTEN	SACRAMENTO		PROJ.KEVW. 1971 HIST.SURV.	FHWA341013A 5813-0989-0005		7.N	
154818					1947 PROJ.REVW.	USA030317K	03/26/03 (6Y 6Y	
153435	8905 BEDFORD AVE	SACRAMENTO HOUSTING AND REDEVELOPME	SACRAMENTO			FINAN 1027A HUD891122A		¥9	
076834					1927 PROJ.REVW.	HUD920407M		λ9	
096157		SACRAMENTO COUNTY-FIRE STATION EME		D 1	HIST.RES.	DSA-34-SPS-3145	05/24/95 (6J 6Y	
130665	2691 BELL ST		SACKAMENIO		1940 MISI.RES. PROJ.REVW.	HUD0109278		6Y	
048870	101 BERCUT DR	SACRAMENTO RIVER WATER TREATMENT P	SACRAMENTO	M	1921 HIST.SURV.	5813-1173-0000		38	D
						5813-1000-0000	00/	38	
133109	15 BICENTENNIAL CR		SACRAMENTO	ને પ્ર	1984 HIST.RES. PROT REVW	FHWA000731A		7. 6. 7.	
100343	2138 BIDWELL WY		SACRAMENTO	P 1	1940 HIST.RES.	DOE-34-96-0098-0000		E X	
						FTA930422A		K9	
048703	3312 BRADSHAW RD	BRIGHTON SCHOOL/EDWARD KELLY SCHOO	SACRAMENTO	D 1	1869 HIST.RES.	NPS-81000168-0000		S C	
					HIST.SURV.	5813-0991-0000	19/10/10	15 15	
116484	5746 BRADSHAW RD		SACRAMENTO	P 1	1920 HIST.RES.	DOE-34-97-0011-0000		Х9	
						COE970311A		Т	
154329	BRADSHAW		SACRAMENTO			COE040203A		6Y	
154330	5831 BRADSHAW RD		SACRAMENTO	ъ 1	1948 PROJ.REVW.	COE040203A	03/01/04	ν γ ν ο χ	
110402	5841 BRADSHAW KD		SACKAPENTO			COE970311A		то 0.Т	
154332	5861 BRADSHAW RD		SACRAMENTO	P 1	1939 PROJ.REVW.	COE040203A		6Y	
154331	6059 BRADSHAW RD		SACRAMENTO		1930 PROJ.REVW.	COE040203A	03/01/04	Х9	
048871	BRET HARTE	HOME, SARAGLOV	SACRAMENTO			5813-1001-0000		582	
048872	3654 BRET HARTE CT	MAISCH RESIDENCE AND CLINIC	SACRAMENTO	д 1	1912 HIST.SURV. 1928 HIST RES	5813-1002-0000 DOE-34-99-0035-0000	66/96/60	552	
	TAN MOTIPING OCC.		OT THE THE THE			FTA970129A		6Y	
048643	900 BROADWAY	SACRAMENTO CITY CEMETERY	SACRAMENTO	S 1	1850 HIST.SURV.	5813-0944-0000		38	
						SHL-0566-0000	02/25/57	7L	
048644 048645	1517 BROADWAY	Y STREET SERVICE STATION, MAURICE! TOWER THEATER	SACRAMENTO	<u>α</u> α	1927 HIST.SURV.	5813-0945-0000		555 7N	
048647		CASA GRANDE PRODUCTS	SACRAMENTO		HIST.	5813-0948-0000		582	
100184	1942 BROADWAY		SACRAMENTO		1935 HIST.RES.	DOE-34-96-0014-0000	01/28/96	К9	
i L						FTA930422A			
135549	2022 BROADWAY	WARD GOOD SCHILL SWORTH - WITH GIORAGE	SACRAMENTO	д, _С	1927 HIST.SURV.	5813-1232-0000	02/06/02	582	บ
135550		OORING/	SACRAMENTO			5813-1233-0000	02/06/02		U
048649		()	SACRAMENTO			5813-0950-0000	11 (1))
048873	3308 BROADWAY	PAINES DRUGSTORE, TRIANGLE LIQUOR	SACRAMENTO			5813-1003-0000		582	

CRIT		AC	AC AC AC AC	AC AC AC AC	A AC	4	
NRS	5552 115 115 115 115	5D2 5S2 5S2 5D2 6Y 6Y 2D2			2B 2B 7J 2D2 2D2 2D2 3S 5S2 5D2 7K	253 35 7N 552 1CL 552 6Y 6Y 7R	7R 7R 5S2 7J 5S2 5S2 7R 7R
STAT-DAT	01/01/82 01/21/82 01/21/82 01/01/82	04/26/90 01/28/96 01/28/96 02/16/05	02/16/05 02/16/05 02/16/05 02/16/05 02/16/05 02/16/05	02/16/05 02/16/05 02/16/05 02/16/05 02/16/05	02/16/05 02/16/05 04/28/06 02/16/05 02/16/05 02/26/96	08/25/83 01/01/81 10/01/85 09/10/96 12/31/01 12/31/01	02/04/03
Page 37 09-18-06 PRG-REFERENCE-NUMBER	5813-1004-0000 5813-1164-0000 NPS-82002238-0000 5813-0993-0000 5813-0965-0000	5813-0990-0013 5813-1005-0000 5813-1006-0000 5813-0990-0030 HUD900413A DOE-34-96-0015-0000 FTA930422A	HUD041208G DOE-34-05-0004-0005 HUD041208G DOE-34-05-0004-0004 HUD041208G DOE-34-05-0004-0003 HUD041208G	DOE-34-05-0004-0007 HUD041208G DOE-34-05-0004-0002 HUD041208G DOE-34-05-0004-0008 HUD041208G	DOE-34-05-0004-0001 HUD041208G 537.9-34-0117 DOE-34-05-0004-9999 HUD041208G 5813-0962-0000 5813-0963-0000 5813-0748-0000 HUD951127C NPS-84000939-0000	537.9-34-0022 5813-0749-0000 5813-0750-0000 5813-0751-0000 5813-0752-0000 HUD9607221 DOE-34-01-0003-0000 HUD0112101 5813-0559-0000 5813-0561-0000	5813-0562-0000 5813-0563-0000 5813-0842-0000 537.9-34-0110 5813-0843-0000 5813-0564-0000 5813-0565-0000 5813-0565-0000
HP-PROG	HIST.SURV. HIST.SURV. HIST.SURV. HIST.SURV.	HIST. SURV. HIST. SURV. HIST. SURV. PROJ. REVW. HIST. RES. PROJ. REVW.	HIST. RES. HIST. RES. HIST. RES. HIST. RES. HIST. RES.	HIST.RES. PROJ.REVW. HIST.RES. PROJ.REVW.	HIST. RES. PROJ. REVW. TAX. CERT. HIST. RES. PROJ. REVW. HIST. SURV. HIST. SURV. HIST. SURV. HIST. SURV.	TAX. CERT. HIST. SURV. HIST. SURV. HIST. SURV. PROJ. RES. PROJ. REVW. HIST. RES. PROJ. REVW. HIST. SURV.	HIST. SURV. HIST. SURV. TAX. CERT. HIST. SURV. HIST. SURV. HIST. SURV. HIST. SURV.
Coun YR-C	1915 1914 1914	1915 1912 1910 1905 1913	1908	1941	1908 1908 1919 1928	1914 1914 1928 1891 1891	1893 1873 0 0 1887 1896
SACRAMENTO County	D, D, D,	44455	ч сч сч	<u>а</u> а а	ם, ם, ם, ם, ם,	aa a a b	P C C P P C C
for SACI							
Data File f CITY.NAME	SACRAMENTO SACRAMENTO SACRAMENTO	SACRAMENTO SACRAMENTO SACRAMENTO SACRAMENTO SACRAMENTO	SACRAMENTO SACRAMENTO SACRAMENTO SACRAMENTO	SACRAMENTO SACRAMENTO SACRAMENTO	SACRAMENTO SACRAMENTO SACRAMENTO SACRAMENTO SACRAMENTO	SACRAMENTO SACRAMENTO SACRAMENTO SACRAMENTO SACRAMENTO SACRAMENTO	SACRAMENTO SACRAMENTO SACRAMENTO SACRAMENTO SACRAMENTO SACRAMENTO SACRAMENTO SACRAMENTO
of Properties in the Historic Property NAMES	ARATA BROTHERS/BOSTON SHOE REPAIR, CITIZENS BANK, CHRISTIAN FELLOWSHI SACRAMENTO BANK BUILDING	LEWIS BUILDING GOSTICK BROTHERS MEATS, SACRAMENTO WARNER RESIDENCE, BLECHSCHMIDT RES NEW HOPE BAPTIST CHURCH	SOUTH SILOS NORTH SILOS ELEVATOR	CENTRAL/SQUARE SILOS LOADING DOCK BOILER	FLOUR MILL WITH INCORPORATED BARLE GLOBE MILLS HISTORIC DISTRICT CALIFORNIA SUNSHINE COMPANY, OFFIC THE WHITE COMPANY - TRUCKS, THE SA CALPAK PLANT NO.11/DEL MONTE PLANT	CALIF. ALMOND GRW. EXCHANGE,MAIN O CALIFORNIA ALMOND GROWERS EXCHANGE DIAMOND G COFFEE, CALIFORNIA ALMON	RODDA'S DRUG STORE, SCOTTY'S APPLI ARNOLD BROTHERS AUTOMOBILES, SAC. BILL BARTLETT BODY & FENDER A & A AUTO BODY & PAINT WORK
ALC PRESERVATION * * * Directory of PRIMARY-# STREET.ADDRESS	3402 BROADWAY 3418 BROADWAY 3418 BROADWAY		E ES	TS O ST	C ST 1127 C ST 1201 C ST 1236 C ST 1721 C ST	C ST C ST C ST C ST C ST C ST CAMERON CAPITOL	1720 CAPITOL AVE 1730 CAPITOL AVE 1800 CAPITOL AVE 1801 CAPITOL AVE 1813 CAPITOL AVE 1813 CAPITOL AVE 1926 CAPITOL AVE
OFFICE OF HISTONIC PRESERVATION PROPERTY-NUMBER PRIMARY-# STREE'	048874 049037 048704	048848 048875 048876 048865 067319 100185	160393 160392 160391 160390	160394 160389 160395	160388 048701 048702 048451 048790	048453 048454 048455 103306 129269 048191	048194 048195 048541 048542 048543 048196 048197

	STAT-DAT NRS CRIT	
OFFICE OF HIS11C PRESERVATION * * * Directory of Properties in the Historic Property Data File for SACRAMENTO County. Page 38 09-18-06	PROPERTY-NUMBER PRIMARY-# STREET ADDRESS NAMES NAMES CITY.NAME OWN YR-C OHP-PROG. PRG-REFERENCE-NUMBER STAT-DAT NRS CRIT	

											υ		U														U		נ	ر																				
	582	7R	7R	7R	38	7R	7. H.	א ני	7 7	7R	582	7R	582	7R	7R	7R	7R	۲, ۳,	א ני	2D3	18	18	2S	18	18	582	11	30	֝֟֝֟֝֟֝֟֝֟֝֟֝֟֝֟֝֟֝֟֝֟֝֟֝֟֝֟֝֟֟֝֟֝֟֝֟֝	30	1CL	49	ξ 9	6Y	, K	y y	то 6.7	6Y	49	49	6Y	9 Y	¥9	6У	K9	6Y	6Y 6Y	£9	ΕΣ	6Y
TWO TWIC								10/10/00	10/3C/CO	70/97//0	02/06/02	•	02/06/02						03/13/63	06/03/83	06/24/82	01/01/82	10/28/77	01/01/82	05/24/84		05/24/84	01/01/81		05/24/84	11/03/77	01/28/96	01/28/96	01/28/96	01/28/96	12/21/94	05/04/95	08/21/00	08/21/00	12/21/94	12/21/94	12/21/94	12/21/94	12/21/94	12/21/94	12/21/94	12/21/94	12/21/94	12/21/94	12/21/94
FNG-NEFENENCE-NONE	5813-0846-0000	5813-0566-0000	5813-0567-0000	5813-0568-0000	5813-0847-0000	5813-0569-0000	5813-0570-0000	5813-0571-0000	035184CA	018082CA 5813-0573-0000	5813-1213-0000	5813-0574-0000	5813-1208-0000	5813-0575-0000	5813-0576-0000	5813-0578-0000	5813-0579-0000	5813-0580-0000	NPS-83001225-0000	537.9-34-0024	NPS-82004845-0000	5813-0838-0000		5813-0739-0000	NPS-84000944-9999	5813-0839-0000	NPS-84000944-0001	5813-0954-0004 cm 0872 0003	SHL-08/2-0002	NPS-84000344-0002 5813-0954-0005	SHL-0872-0001	DOE-34-96-0066-0000	FTA930422A	DOE-34-96-0067-0000	FTA930422A	DOE-34-94-0010-0000	FHWA941013A DSA-34-SPS-3045	DOE-34-00-0020-0000	FHWA000731A	DOE-34-94-0038-0000	FHWA941013A	DOE-34-94-0039-0000 FHWA941013A	DOE-34-94-0040-0000	FHWA941013A	DOE-34-94-0041-0000	FHWA941013A	DOE-34-94-0042-0000 FHWA941013A	DOE-34-94-0043-0000	FHWA941013A	DOE-34-94-0044-0000
OHF-FROG:	HIST.SURV.	HIST.SURV.	HIST.SURV.	HIST.SURV.	HIST.SURV.	HIST.SURV.	HIST.SURV.	HIST.SURV.	TAX. (NPS)	TAX. (NPS)	HIST SURV.	HIST.SURV.	HIST.SURV.	HIST.SURV.	HIST.SURV.	HIST.SURV.	HIST.SURV.	HIST.SURV.	HIST. RES.	TAX. CERT.	HIST.RES.	HIST.SURV.	PROJ.REVW.	HIST.SURV.	HIST.RES.	HIST.SURV.	HIST.RES.	HIST. SURV.	HISI.RES.	HIST. SURV.	HIST.RES.	HIST.RES.	PROJ.REVW.	HIST.RES.	PROJ.REVW.	DEOT BEY	HIST.RES.	HIST.RES.	PROJ.REVW.	HIST.RES.	PROJ.REVW.	PROJ. REVW.	HIST.RES.	PROJ.REVW.	HIST.RES.	PROJ. REVW.	HIST. KES.	HIST.RES.	PROJ.REVW.	HIST.RES.
IR-C	0	1889	1901	1902	0	1895	1907	1906	0	1894	1940	1898	1936	1880	1903	1904	1894	1898	1849		1934					0	1928		700	1925		1905		1910	2	1940	1972			1937	0.01	1 3 4 O	1935		1935		1935	1940		1936
OMIN	Д	D	D	D	Д	D	Þ	Þ	ը, ;	Þ	Δ	, D	ο Δ,	D	Þ	Þ	Ω	n	വം		Σ				S	Σ	ഗ		c	'n		Д		Д			О	ሲ												
CITIONAME	SACRAMENTO	SACRAMENTO	SACRAMENTO	SACRAMENTO	SACRAMENTO	SACRAMENTO	SACRAMENTO	SACRAMENTO	SACRAMENTO	SACRAMENTO	OTHER	SACRAMENTO	SACRAMENTO	SACRAMENTO	SACRAMENTO	SACRAMENTO	SACRAMENTO	SACRAMENTO	SACRAMENTO		SACRAMENTO				SACRAMENTO	SACRAMENTO	SACRAMENTO		Omerchical	SACKAMENTO		SACRAMENTO		SACRAMENTO	CHINETANECTORO	SACKAMENTO	SACRAMENTO	SACRAMENTO		SACRAMENTO	CHNEMACO	SACKAMENTO	SACRAMENTO		SACRAMENTO	OHIVENATIONS	SACKAMENIO	SACRAMENTO		SACRAMENTO
NAMES	W F GORMIEY & SONS FUNERAL HOME				SACRAMENTO FIRST CHURCH OF CHRIST				DIEPENBROCK HOUSE		מחינה אחינות אי מנוסח דדני	WILFORD APARIMENIS							OLD TAVERN / SACRAMENTO BREWERY, S		TOWER BRIDGE				CAPITOL EXTENSION DISTRICT/LIBRARY	BUILDING	CALIFORNIA STATE LIBRARY; LIBRARY		_	OFFICE BUILDING ONE						SACKAMENIO CORPORATION IAKUS	SACRAMENTO COUNTY-FIRE STATION #24			ANNIE NATHAN HOUSE	SANTE TO MATERIAL	MILLIAN U. MILLIANS DOOSE	PACKWOOD HOUSE		CAMPOS HOUSE	VERTICAL OCKNOSOO / ONIX SHOWS		LUCILLE LANGSHAW PROPERTY		POWELSON HOUSE
STREET.ADDRESS	2015 CADITOL AVE	7 CAPITOI.	CAPITOL	CAPITOL	CAPITOL	CAPITOL	2301 CAPITOL AVE	2305 CAPITOL AVE	2315 CAPITOL AVE	2320 CAPITOL AVE		CAPITOL	2417 CAPITOL AVE		CAPITOI.	CAPITOL	CAPITOL	CAPITOL	2801 CAPITOL AVE		CAPITOL MALL					100 CAPITOL MALL	914 CAPITOL MALL		TOBING LOO	915 CAPITOL MALL		1941 CASTRO WY		2006 CASTRO WY	HD 5441100 7000	ZZZS COLFAX ST	4942 COLLEGE OAK DR			345 COLUMBUS AVE	418 COLUMBIIS AVE		440 COLUMBUS AVE		450 COLUMBUS AVE	500 COLUMBIIS AVE		511 COLUMBUS AVE		SZI COLUMBUS AVE
RTY-NUMBER PRIMARY-#	0 7 0	048198	048199	048200	048546	048201	048202	048203	073910	048205	,	135534	048206	135529	04820,	048210	048211	048212	048547		048371	1			048795	048539	048656		: : : :	048657		100247		100251	0.00	034013	096173	133103		094047	094048		094049		094050	77040		094056		100460

	Ű
	NRS
	-DAT
	STAT
	3ER
9	- NUM
18-0	ENCE
-60	REFER
39	PRG-
Page 39 09-18-06	
	IP-PR(
unty.	C OH
	YR-
in the Historic Property Data File for SACRAMENTO County.	CITY.NAME OWN YR-C OHP-PROG PRG-REFERENCE-NUMBER STAT-DAT NRS CR
SACR	:
for	
File	. NAM
. Data	CII
perty	:
Pro	:
toric	:
e His	:
in th	:
ies	:
opert	MES
of Pr	NA
Orv	· :
irect	
Ω •	38
*	ADDRESS NAMES
NO	EET.A
TTAV	STREET
RESER	IMARY-#
	PRIMA
TTSTC.	NUMBER PF
G H L	-NUM
OPPICE OF HIST O PRESERVATION * * * Directory of Properties in t	PROPERTY-NUMBER PRIMARY-# STREET.ADDRESS
C	PRO

E OF HISTOLIC PRESERVATION V-NIMBER PRIMARY-# STREE	* * * T.ADDRESS	Directory of Properties in the Historic Property NAMES	storic Property Data File for SACRAMENTO County. CITY.NAME OWN YR-C OH	NTO Coun N YR-C	ohp-prog F	PRG-REFERENCE-NUMBER	STAT-DAT	NRS	CRIT
					PROJ.REVW.	FHWA941013A	12/21/94	КУ	
094058	530 COLUMBUS AVE	MATHIAS HOME	SACRAMENTO	1930	HIST.RES.	DOE-34-94-0045-0000	12/21/94	К	
				,	PROJ.REVW.	FHWA941013A	12/21/94		
094059	551 COLUMBUS AVE	BAEZ HOUSE	SACKAMENTO	1940	PROJ.REVW.	FHWA941013A	12/21/94	Ę¥	
	EQ COULTERE	PILLING 140 OFFICERS CLIB	SACRAMENTO		HIST.SURV.	5813-0989-0010		7N	
048813	CORREGIDOR SI		SACRAMENTO	1860	HIST.RES.	NPS-84000933-0000	04/19/84	15	
177.010					HIST.SURV.	5813-0969-9999	04/19/84	15	
048456	831 D ST	CONSUMERS ICE & COLD STORAGE COMPA	SACRAMENTO P	1935	HIST.SURV.	5813-0753-0000		222	
048457		& BUTTE	SACRAMENTO P	1913	HIST.SURV.	5813-0754-0000	1	21	Ţ
048718			SACRAMENTO U	1872	PROJ.REVW.	HUD041208G	02/16/05		AC.
0 + 0 + 0	1				HIST.RES.	NPS-84000933-0012	04/19/84		AC.
					HIST.SURV.	5813-0299-0000	01/06/76	38	AC
000	TS C 2011		SACRAMENTO U	1869	PROJ.REVW.	HUD041208G	02/16/05		AC
048/1/	3				HIST.RES.	NPS-84000933-0011	04/19/84		AC
					HIST.SURV.	5813-0300-0000	01/06/16		
0.00	TS 0 1111	ALKALL FLAT HOUSE	SACRAMENTO U	1877	PROJ.REVW.	HUD041208G	02/16/05		AC
040/10	3				TAX.CERT.	537.9-34-0042	11/16/94	m	
					HIST.RES.	NPS-84000933-0010	04/19/84		AC
					HIST.SURV.	5813-0301-0000	01/06/76	38	
	1	TIME INTO THEIR	SACRAMENTO	0	HIST.SURV.	5813-0969-0016	04/19/84	Х9	
077081	a	NATIONAL DELI	CTURAMENTO II	1893	HIST.RES.	NPS-84000933-0007	04/19/84	10	AC
048713	1120 D ST			1	HIST. SURV.	5813-0303-0000	01/06/16		AC
			CHINE TO A C	1 0 6 0		537 9-34-0030	07/12/95	~	В
086700	1123 D ST	MARIA HASTINGS RESIDENCE AKA 1119	SACKAMENIO	TOOT		MDS_84000933-0009	04/19/84		AC
					HISI.KES.	TOTA CARONATA COOL	37/30/10)
					•	5813-0302-0000	01/00/10	ים ר	
077083	1123 D ST	STRUCTURE ON MARIA HASTINGS PARCEL	SACRAMENTO M	1895	_	537.9-34-0041	12/01/94	٥/	
					HIST.SURV.	5813-0969-0017	04/19/84		
048714	1129 D ST		SACRAMENTO U	1895	PROJ.REVW.	HUD041208G	02/16/05	10	AC
1	1				HIST.RES.	NPS-84000933-0008	04/19/92	1D	AC
					HIST. SURV.	5813-0304-0000	01/06/16	38	
			SACRAMENTO 11	1880		5813-0305-0000		7R	
04/905	ל ל			1875		5813-0306-0000		7R	
04/966	٦ ۱			0 0		5813-0307-0000		7.8	
047967	a			1000				5	
047968	Ω			1873		5813-0308-0000		۲ . ا	
047969	Ω			1870		5813-0309-0000		۲ ۲	
047970			SACRAMENTO	1893		5813-0310-0000		7R	
047971	1331 D ST		SACRAMENTO U	1877		5813-0311-0000		7R	
048712	1404 D ST		SACRAMENTO U	1907		NPS-84000933-0006	04/19/84	1D	AC
					PROJ.REVW.	5813-0312-0000	01/08/16	38	
047972	1413 D ST		SACRAMENTO	1891	HIST.SURV.	5813-0313-0000		7R	
047973	1418 D ST		SACRAMENTO	1895	HIST.SURV.	5813-0314-0000		7R	
047974	Ω			1893		5813-0315-0000		7R	
047975	Ω			1905		5813-0316-0000		7R	
200000	1			1907		5813-0317-0000		78	
047970	ם כ			. 681		5813-0318-0000		7.R	
047978	a D			1880		5813-0319-0000		7R	
00 00 00 00 00 00 00 00 00 00 00 00 00	1	THE MOTOWING WAS A CHARLE		1001		0000-3320-613		200	
040400	ם נ	& MCNEE IINES,		1261				, t	
041919) t			T 000 T		3813-0320-0000		4 E	
04/980	2022 D SI		SACRAMENIO	1906		3813-U321-U000	00/11/00	¥ (
764700	10			> .		HUDSUDSZZA	06/41/00	10	
085267	DAWES ST	MILLS STATION	SACRAMENTO	1911		DOE-34-94-0058-0000	01/03/94	Д9	
						FTA931206A	01/03/94	Т	
100368	4050 DEEBLE ST		SACRAMENTO	1918		DOE-34-96-0109-0000	01/28/96	Т	
0000						FTA930422A	01/28/96	χο	
100372	4080 DEEBLE ST		SACRAMENTO	1920	HIST.RES.	DOE-34-96-0111-0000	01/28/96	6 Y	

Page 40 09-18-06	PRG-REFERENCE-NUMBER STAT-DAT
for SACRAMENTO County. P	OWN YR-C OHP-PROG.
۲.	NAMES CITY.NAME OWN YR-C OHP-PROG PRG-REFERENCE-NUMBER STAT-DAT
OFFICE OF HISTC1C PRESERVATION * * * Directory of Pr	PROPERTY-NUMBER PRIMARY-# STREET.ADDRESS

OF HISTOLLE PRESERVATION NUMBER PRIMARY-# STREE	* * * T.ADDRESS	Directory of Properties in the Historic Property	Data File for CITY.NAME	OWN	SACRAMENTO County.	ty. Page 40 OHP-PROG PRG-	: 40 09-18-06 PRG-REFERENCE-NUMBER	STAT-DAT N	NRS C	CRIT
						PROJ.REVW.	FTA930422A	01/28/96 GY	>+ >	
100374	4090 DEEBLE ST		SACRAMENTO	Δ,	1920 HIS PR(HIST.RES. PROJ.REVW.	DOE-34-96-0112-0000 FTA930422A		- H	
100379	4125 DEEBLE ST		SACRAMENTO	Д	1938 HI	HIST.RES.	DOE-34-96-0114-0000	01/28/96 6Y	79	
	H2 3 18320 6617		SACRAMENTO	Δ,	РК(1936 НІ!	PKOJ.KEVW. HIST.RES.	FTA930422A DOE-34-96-0115-0000		7. 6.Y	
10000	3		CHARLES			PROJ.REVW.	FTA930422A	01/28/96 6	6Y 6Y	
091109	DEL NORTE		SACKAMENTO	. ⊨	1935 PR(PROJ. REVW.	HUD920429A		6Y	
076957	922 DEL PASO BLVD		SACRAMENTO			PROJ.REVW.	HUD920601A	06/26/92 6	Х9	
048877	DEL PASO	SAVERCOOL AND MCDERMOTT, RENAISSAN	SACRAMENTO			HIST.SURV.	5813-1007-0000	ĬÑ :	582	
048878	DEL PASO	ORIGINAL AUTO WRECKING, ORIGINAL A	SACRAMENTO	щ		HIST.SURV.	0000		552	
077071	DEL PASO		SACRAMENTO		1935 PR(PROJ.REVW. HIST PES	HUD920514J DOE-34-94-0033-0000		6Y 6Y	
094102	1417 DEL PASO BLVD		SACKAMENIO			PROJ.REVW.		12/21/94 6	6Y	
048879	1430 DEL PASO BLVD	ICELAND	SACRAMENTO	Ъ		HIST.SURV.			N	
094103	DEL PASO	METCALF BUILIDNG	SACRAMENTO		1926 HI	HIST.RES.	DOE-34-94-0034-0000 EUMA 941013A	12/21/94 6	6Y 6V	
		į	OTHER	Д	1936 HT	FROU.REVW.	FRWA741013A DOE=34-94-0035-0000		¥9	
048880	1439 DEL PASO BLVD	SPORGEONS CLEANING AND DIE WORKS,	SACIONIENTO)	PROJ.REVW.	FHWA941013A	12/21/94 6	6У	
					_	HIST.SURV.	5813-1010-0000		582	
072723	1516 DEL PASO BLVD		SACRAMENTO			PROJ.REVW.	HUD910620F	07/22/91 6	, k	
072722	DEL PASO	SAC REHABILITATION	SACRAMENTO			PROJ.REVW.	HUD910620G		0 K	
077535	DEL PASO		SACRAMENTO		איז כנעו	PKOJ.KEVW.	HUDYZU/3UA		7 2	
069867	DEL PASO		SACRAMENTO	o :	77	PROJ. REVW.	HUDSSUSUINA		, t	
075003	DEL PASO		SACKAMENIO			00 . NEV H .	110000000000000000000000000000000000000		, ,	
048881	2014 DEL PASO BLVD	BERG BUILDING, INTERNATIONAL CAFE,	SACRAMENTO	ı, Է	1934 HI	HIST.SURV.	5813-1011-0000 HTD8605011.T.	9 98/20/90	25.2 6Y	
00000	1 1 1	adhraum Oord tad	SACRAMENTO		1428 HT	HIST SHAV	5813-1012-0000		582	
048882	DEL PASO	CEL FASO INFAIRE CRYSTAL LINCH. DRITZ CYCLERY	SACRAMENTO	, [°] Д,		HIST.SURV.	5813-1013-0000	ייי	582	
073178	DEL PASO		SACRAMENTO			PROJ.REVW.	HUD910912U		¥9	
066374	DEL PASO	COMMERCIAL REABILITATION	SACRAMENTO			PROJ.REVW.	HUD871117C		К9	
048884	DEL PASO	DENATOR DIGGS HOME, WOODSIDE HOSPI	SACRAMENTO		1912 HI	HIST.SURV.	5813-1014-0000	S	582	
048789	DISCOVERY PARK	JOE MOUND/4-SAC-31	SACRAMENTO	บ	HI	HIST.RES.	NPS-71000177-0000		18	
					HI	HIST.SURV.	5813-0973-0000		18	
103307	880 DIXIEANNE AVE		SACRAMENTO			PROJ.REVW.	HUD960722H	09/10/96 6	K9	
048885	DONNER WY	ORMSBEE HOUSE, MCGEORGE HOUSE	SACRAMENTO	д;		HIST.SURV.	5813-1015-0000	n d	01	
135509		DOS RIOS SCHOOL	SACRAMENTO			HIST.SURV.	5813-11//-U000		מא א	
152593	224 E 41ST ST		SACRAMENTO		1954 HI	HIST. KES.	DOE-36-05-0001-0000		ρĭ	
15/161	130E B NICHOLS AND		CAMEMACO		74 1940 DD	PROJ. REVW.	HUDUSUZIII	02/23/05 6	z z	
048740) [X	ALKALI FLAT WEST HISTORIC DISTRICT	SACRAMENTO	4 D		HIST.RES.	NPS-84000936-0000		18	
						HIST.SURV.	5813-0970-9999		18	
048787	E ST	ALKALI FLAT CENTRAL HISTORIC DISTR	SACRAMENTO	Д	1856 HI	HIST.RES.	NPS-84000929-0000		18	
					HI	HIST.SURV.	5813-0971-9999		18	
048791	701 E ST	ANTON WAGNER DUPLEX	SACRAMENTO	Q	1869 HI	HIST.RES.	NPS-80000836-0000	11/10/80 1	1.S	
047981	707 E ST		CAMENTO		1893 HT	HIST.SUKV.	5813-0975-0000 5813-0322-0000		1.5 7.0	
048723	ш	DALBY APARTMENTS	SACRAMENTO	0 10	-	TAX.CERT.	537.9-34-0005	09/20/84	~	Ü
					•	FAX. (NPS)	040284CA850373			AC
					HI	HIST.RES.	NPS-84000936-0002			Ü
	, 1					HIST.SURV.	5813-0323-0000			
048722	729 E ST		SACRAMENTO	D	1911 HI	HIST.RES.	NPS-84000936-0001	07/26/84 1	1D A	AC
048459	800 F ST	OHS (STITE) SELECTIONS - OTOLS (STITE)	CAMENTO			HISI SURV.	5813-0354-0000		ט מ	
048730			SACRAMENTO	n	1893 HI	HIST.RES.	NPS-84000936-0009	07/26/84		DA
										,

	NRS
	STAT-DAT
Page 41 09-18-06	. PRG-REFERENCE-NUMBER
roperties in the Historic Property Data File for SACRAMENTO County.	AMESCITY.NAMEOWN YR-C OHP-PROG PRG-REFERENCE-NUMBER STAT-DAT NRS OF TRANSPER STAT-DAT OF TRANSPER
* Directory of I	ESS
/ATION * *	STREET. ADDRESS
LUIC PRESERVA	PRIMARY-#
OFFICE OF HISTOMIC	PROPERTY-NUMBER

CE OF HISTO.	CE OF HISTOMIC PRESERVATION TY-NUMBER PRIMARY-# STREET	<pre>/ATION * * * Directory of STREET.ADDRESS</pre>	Directory of Properties in the Historic Property NAMES	Data File for SACRAMENTO County. CITY.NAME OWN YR-C OH	AMENTO OWN Y	County. R-C OHP-P	y. Page OHP-PROG P	: 41 09-18-06 PRG-REFERENCE-NUMBER	STAT-DAT N	NRS	CRIT
								5813-0325-0000	01/06/76 3		ر
048729	806 1	E ST		SACRAMENTO	¬ ⊃	1893 HIST.KES. PROJ.REVW		NFS-64000336-0006 5813-0326-0000		38	2
048728	808	E ST		SACRAMENTO	U 1	1893 HIST.RES.		NPS-84000936-0007			AC
0.00	G G	E-C		SACRAMENTO	0 D	HIST.SURV HIST.RES.		5813-0327-0000 NPS-84000936-0006			AC
777040								5813-0328-0000	01/06/76 3	38	D4 C
048742				SACRAMENTO	υ, D	1894 HIST.SURV		5813-0971-0003		1 11	
048743	906	E ST		SACRAMENTO				NPS-84000929-0004			AC
# * 0 # 0								5813-0329-0000	01/06/76 3	38	Ç
048745	916	E ST		SACRAMENTO	Þ	1870 HIST.RES. HIST.SURV	٠.	NFS-84000929-0005 5813-0330-0000			ļ
0	0			SACRAMENTO		1868 HIST.SURV		5813-0971-0006		10	
048745		E SI		SACRAMENTO				5813-0971-0007	01/01/84 1	1D	
048460		E ST	ANTON WAGENER - GROCER, TRU-VALUE	SACRAMENTO	ъ			5813-0757-0000	ט, נ	582 11	
047982		E ST		SACRAMENTO		1877 HIST.SURV		5813-0331-0000 NDS-84000929-0045	07/26/84		AC
048784	1100	E ST		SACKAMENTO				NES-0332-0000 5813-0332-0000		38	}
048785	1104	E ST		SACRAMENTO	U J	1910 HIST.RES.		NPS-84000929-0046			AC
				CHICLIANCE		HIST.SURV		5813-0333-0000 537 9-34-0023	01/06/76 3	38 203	
048786	1110	E ST		SACKAMENTO	- -			NPS-84000929-0047			AC
						HIST.	. >	5813-0334-0000			
047983	1212	ST		SACRAMENTO	D.			5813-0335-0000		7R	
047984				SACRAMENTO	Þ	1896 HIST.	HIST.SURV.	5813-0336-0000		7R	
047985				SACRAMENTO				5813-0337-0000		7R	
047986	1310	ы		SACRAMENTO				5813-0338-0000	•	7R	
047987	1315	ы		SACRAMENTO				5813-0339-0000	•	7.R	
047988	1317	Œ		SACRAMENTO				5813-0340-0000	•	X E	
047989	1416	(A)		SACKAMENTO) F	1980 HIST	HIST.SUKV.	5813-0341-0000	•	4 4	
047990	1425	E E		SACKAMENTO				5813-0343-0000	•	7. K	
04/991	1429	i [2		SACRAMENTO			HIST. SURV.	5813-0344-0000		7R	
047993	1904	4 E		SACRAMENTO			HIST.SURV.	5813-0345-0000		7R	
047994	1904	1 (1		SACRAMENTO			HIST. SURV.	5813-0346-0000		7R	
047995	1909	1 Ш		SACRAMENTO	Þ		HIST.SURV.	5813-0347-0000		7R	
047998	1912	ы		SACRAMENTO			HIST.SURV.	5813-0350-0000		7R	
047996	1915	E ST		SACRAMENTO			HIST.SURV.	5813-0348-0000		7R	
048461	1917	ы	UNK, TOOTSIES BARBER SHOP	SACRAMENTO			SURV.	5813-0758-0000	-	582	
047997	2015	ы		SACRAMENTO			HIST.SURV.	5813-0349-0000		7.E	
047999	2112	E ST		SACRAMENTO		1908 HIST.	HIST SURV.	5813-0351-0000 E913 03E2 0000		K P	
048000	2403	4 [SACRAMENTO			HIST SURV	3613-0332-0000 5813-0353-0000		1 K	
048002	2626	1 [2		SACRAMENTO			HIST SIRV	5813-0354-0000		7.8	
048003	3021	ы		SACRAMENTO			HIST.SURV.	5813-0355-0000		7R	
094092	2170	E	UNITED TRANSPORT LINE	SACRAMENTO			HIST.RES.	DOE-34-94-0023-0000	12/21/94	Х9	
							REVW.	FHWA941013A		Х9	
094091	2209	EDGEWATER RD	FOREMAN HOUSE	SACRAMENTO		1940 HIST	HIST.RES.	DOE-34-94-0022-0000		ξ 9	
		i					PROJ.REVW.	FHWA941013A		6Y	
162778	1301	EL CAMINO AVE EL MONTE AVE	EL CAMINO BAPTIST CHURCH HARVEY WOOD HOIISE	SACRAMENTO	വ	1958 PROJ	PROJ.REVW. HIST PES	FCC060626H DOF_34_94_0018-0000	07/15/06	6Y 6V	
)) (PROJ.REVW.			7.5 6.Y	
094093	1429	EL MONTE AVE	HACKEN PROPERTY	SACRAMENTO	D	1920 HIST	HIST.RES.	DOE-34-94-0024-0000		К	
	,						PROJ.REVW.	FHWA941013A	12/21/94	ęх	
094097	1524	EL MONTE AVE	REASE HOUSE	SACRAMENTO		1922 HIST	HIST.RES.	DOE-34-94-0027-0000		ξ 9	

09-18-06 Page 42 OFFICE OF PROPERTY-NUME

CE OF HISTONIC PRESERVATION [Y-NUMBER PRIMARY-# STREE]	* * * I.ADDRESS	Directory of Properties in the Historic Property Data File for SACRAMENTO County NAMES OWN YR-C OH	Data File for SACRi CITY.NAME	AMENTO OWN	County. Pa YR-C OHP-PROG	p.	42 09-18-06 PRG-REFERENCE-NUMBER	STAT-DAT N	NRS C	CRIT
							FHWA941013A	12/21/94 6Y	≥ :	
084359	8726 ELDER CREEK RD		SACRAMENTO	<u>.</u>	1940 PROJ.REVW		HUD930831J	09/28/93 6Y	× >	
116480	9197 ELDER CREEK RD		SACKAMENTO				COE970311A		· >-	
084360	1609 ELDRIDGE AVE		SACRAMENTO			3	HUD930831I		≽ı	
090983	ELK GROVE BLVD	JOSEPH HAMPTON KERR HOMESITE	SACRAMENTO	Ъ			SPHI-SAC-001		77	
154325	ELK		SACRAMENTO		1920 PROJ.REVW		COE040203A	03/17/03 6Y	+ ≯	
138090	3924 ELM ST		SACKAMENTO				HUD030312K		6Y	
155949	5300 ETVAS AVE		SACRAMENTO	Д.	PROJ. REVW		FCC051006EE		6Y	
089762	F ST	RCAF / CENTRO DE ARTISTAS CHICANOS	SACRAMENTO	Д	HIST.SURV.		5813-1172-0000			
048725	Ţ		SACRAMENTO		1860 HIST.RES.		NPS-84000936-0004		1D A	AC
							5813-0356-0000		3.5 T	
048726	ĮΉ		SACRAMENTO		1906 HIST.SURV.		5813-0970-0005	01/01/84 11	d :	
048733	E4 I		SACRAMENTO	٦ <u>-</u>	1914 HIST SUR		5813-09/0-0012 NDS-84000936-0013			AC
048734	811 F 51		orchange of the control of the contr				5813-0357-0000			
048735	813 F ST		SACRAMENTO	U 1	1897 HIST.RES.		NPS-84000936-0014			AC
					PROJ.REVW		5813-0358-0000		38	
048736	819 F ST		SACRAMENTO				5813-0970-0015		Д	
048737	821 F ST		SACRAMENTO	Б			5813-0970-0016			t
048738	827 F ST		SACRAMENTO		1898 HIST.RES.		NPS-84000936-0017			AC
							5813-0359-0000			Ç
048739	829 F ST		SACRAMENTO	D	1898 HIST.RES.		NPS-84000936-0018			AC
							5813-0360-0000	01/00/10	יט נו מינו	
048004	Ĺ		SACRAMENTO				5813-0361-0000		٦ / ا	
048005	Eq. (SACRAMENTO	p :			5813-0362-0000	1 20/70/10	۲, ن ر	Ç
048765	1001 F ST		SACKAMENTO		1890 HIST KES.		NFS-84000929-0028 E912-0262-0000) ¥
224070	E 3 0 10 0 0 1		CHINEMACO	=	1895 HIST PEC		3813-0383-0000 NDS-84000929-0027			7
00/070	4		OF CAPTEIN 1 O				NEG-04000727-0027			į
048767	1009 F ST		SACRAMENTO		1912 HIST.SURV		5813-0304-0008		3 1	
048761	, E1,	HUBBARD-UPSON HOUSE	SACRAMENTO	Þ			NPS-84000929-0022			AC
							537.9-34-0016			
					HIST.RES.		NPS-77000327-0000	12/02/77		
					HIST.SURV		5813-0365-0000		38	
048768	ш		SACRAMENTO	Д	HIST.SURV		5813-0971-0029		1D	
048762	1020 F ST		SACRAMENTO		1865 HIST.RES.		NPS-84000929-0023			AC
							5813-0367-0000		38	
048769	щ. 1		SACRAMENTO	Д.			5813-0971-0030			
048763			SACKAMENTO		1869 HIST.RES.		NPS-84000929-0024	07/26/84 I.	, UI	AC.
048764	Ĺ		SACRAMENTO		1910 HIST.		3813-0308-0000 5813-0971-0025		ט ב	
048770	1029 F ST	J. NEELY JOHNSON HOUSE	SACRAMENTO	ם ו			NPS-84000929-0031			AC
						잱	629.0-78-HPF-34-01			
					FED. F		629.0-78-HPF-34-02		7.T	
					TAX.CERT.		537.9-34-0018	17	7M	
					HIST.RES.		NPS-76000512-0000	09/13/76		
	1						5813-0369-0000	01/06/76 3	38	
048006	щ		SACRAMENTO	Þ			5813-0366-0000		7R	
0.70	IIOS F SI		SACRAMENTO		1902 HIST.RES.		NPS-84000929-0036	07/26/84 I	1D 25	AC
048776	1107 F ST		SACRAMENTO	11	1864 HIST RES		VDS-84000929-0037			۲
							5813-0371-0000			, r
048777	1111 F ST		SACRAMENTO	D	1900 HIST.RES.		NPS-84000929-0038			AC
					HIST.SURV		5813-0372-0000			

	CRIT	AC	
	NRS	1D	c
	STAT-DAT	07/26/84 1D AC	00 /0//00/00
Page 43 09-18-06	PRG-REFERENCE-NUMBER	NPS-84000929-0039	
* * * Directory of Properties in the Historic Property Data File for SACRAMENTO County.	NAMESCITY.NAMEOWN YR-C OHP-PROG PRG-REFERENCE-NUMBER STAT-DAT NRS CRIT	SACRAMENTO U 1893 HIST.RES. NPS-84000929-0039	***************************************
OFFICE OF HISTULL PRESERVATION * * * Directory o	PROPERTY-NUMBER PRIMARY-# STREET.ADDRESSNAMES	048778 1115 F ST	

						ر	
	SACRAMENTO	U 1893	3 HIST.RES.	NPS-84000929-0039			
				5813-0373-0000		38	
ALKALI FLAT HOUSE	SACRAMENTO	P 1894	4 TAX.CERT.	537.9-34-0029 NDS-8400929-0040	12/28/92 2	2D3 1D AC	
			HIST.SURV.	5813-0374-0000			
	SACRAMENTO	U 1882		5813-0375-0000	7	7R	
				5813-0376-0000	7	~ .	
				5813-0377-0000	, ,	7.R	
				5813-0378-0000	- ш	/K	
J.F. CALDERONE - PAINT SHOP, FANNE		026T 4	O HIST.SURV.	5813-0/59-0000	0 1	78 78	
	SACKAMENIO			5813-0380-0000		7.R	
				5813-0381-0000	7	7R	
				5813-0382-0000	L .	7R	
				5813-0383-0000	7	7R	
		U 1890	0 HIST.SURV.	5813-0384-0000	7	7R	
	SACRAMENTO	U 1885		5813-0385-0000	7	~	
	SACRAMENTO			5813-0386-0000	7	~	
				5813-0387-0000	7	~	
				5813-0388-0000	7	~ .	
			HIST.	5813-0389-0000	7	~ ,	
				5813-0390-0000	7	~ .	
				5813-0391-0000	, ,	~ .	
	SACRAMENTO			5813-0392-0000	- 1	ν.	
	SACRAMENTO			5813-0393-0000	- [ν .	
				5813-0394-0000	- [, ,	
				5813-0395-0000	· r	Y. (
				5813-0396-0000	, [Y. C	
	SACKAMENTO			5813-0397-0000 E913-0398-0000	, [צ ח	
	SACKAMENIO			5813-0338-0000	` '	. n	
	SACKAMENIO			5813-0400-0000	` [. n	
	CENTERINE			5813-0401-0000		ť or	
				5813-0402-0000		: n:	
				5813-0403-0000		t or	
	SACRAMENTO	. מ י		5813-0404-0000		d no	
	SACRAMENTO	0 6		5813-0405-0000		d 0	
	SACRAMENTO	0 6		5813-0406-0000		ł or	
	SACRAMENTO	187		5813-0407-0000		e ne	
	SACRAMENTO	J 18		5813-0408-0000	7	. 62	
	SACRAMENTO	J 18	HIST	5813-0409-0000	7	ez.	
	SACRAMENTO		HIST.	5813-0410-0000	7	82	
	SACRAMENTO	J 18		5813-0411-0000	7	<u>د</u> .	
GIACHINO MATRANGA - GROCERIES	SACRAMENTO		HIST.	5813-0760-0000	u	S2	
			HIST.	5813-0412-0000	7	or:	
				5813-0413-0000	7	с.	
				5813-0414-0000	7	с.	
				5813-0415-0000		с.	
	SACRAMENTO			HUD900511A		54	
	SACRAMENTO			5813-0416-0000	7	nd.	
	SACKAMENTO			5813-0417-0000	7	ov!	
	SACRAMENTO	188		5813-0418-0000	7	od.	
	SACRAMENTO	183		5813-0419-0000	7	or:	
	SACKAMENTO) T9(5813-0420-0000	7	or!	
	SACKAMENTO	יין דע פיי		5813-0421-0000		ריל ו	
	SACKAMENTO	1 13		5813-0422-0000	,	n:	
		SACRAMENTO	SACRAMENTO U SACRA	SACRAMENTO U 1875 SACRAMENTO U 1890 SACRAMENTO U 1891 SACRAMENTO U 1875 SACRAMENTO U 1875 SACRAMENTO U 1875 SACRAMENTO U 1878 SACRAMENTO U 1892 SACRAMENTO U 1895 SACRAMENTO U 1896 SACRAMENTO U 1896 SACRAMENTO U 1897 SACRAMENTO U 1898 SACRAMENTO U 1899 SACRAMENTO U 1897 SACRAMENTO U 1898 SACRAMENTO U 1897	SACRAMENTO U 1875 HIST.SURV. SACRAMENTO U 1890 HIST.SURV. SACRAMENTO U 1890 HIST.SURV. SACRAMENTO U 1891 HIST.SURV. SACRAMENTO U 1895 HIST.SURV. SACRAMENTO U 1892 HIST.SURV. SACRAMENTO U 1892 HIST.SURV. SACRAMENTO U 1893 HIST.SURV. SACRAMENTO U 1895 HIST.SURV. SACRAMENTO U 1893 HIST.SURV. SACRAMENTO U 1893 HIST.SURV. SACRAMENTO U 1895 HIST.SURV. SACRAMENTO U 1895 HIST.SURV. SACRAMENTO U 1896 HIST.SURV. SACRAMENTO U 1896 HIST.SURV. SACRAMENTO U 1899 HIST.SURV. SACRAMENTO U 1897 HIST.SURV. SACRAMENTO U 1997 HIST.SURV. SACRAMENTO U 1898 HIST.SURV. SACRAMENTO U 1895 HIST.SURV.	SACCAMBRITO U 1875 HIST. SIRV. 5813-0186 0000 SACCAMBRITO U 1890 HIST. SIRV. 5813-0186 0000 SACCAMBRITO U 1890 HIST. SIRV. 5813-0189 0000 SACCAMBRITO U 1895 HIST. SIRV. 5813-0190 0000 SACCAMBRITO U 1875 HIST. SIRV. 5813-0191 0000 SACCAMBRITO U 1875 HIST. SIRV. 5813-0191 0000 SACCAMBRITO U 1875 HIST. SIRV. 5813-0192 0000 SACCAMBRITO U 1879 HIST. SIRV. 5813-0193 0000 SACCAMBRITO U 1879 HIST. SIRV. 5813-0194 0000 SACCAMBRITO U 1879 HIST. SIRV. 5813-0195 0000 SACCAMBRITO U 1895 HIST. SIRV. 5813-0196 0000 SACCAMBRITO U 1895 HIST. SIRV. 5813-0196 0000 SACCAMBRITO U 1895 HIST. SIRV. 5813-0190 0000 SACCAMBRITO U 1895 HIST. SIRV. 5813-0401 0000 SACCAMBRITO U 1895 HIST. SIRV. 5813-0410 0000 SACCAMBRITO U 1897 HIST. SIRV. 5813-0410 0000 SACCAMBRITO U 1997 HIST. SIRV. 5813-0413-0000 SACCAMBRITO U 1991 HIST. SIRV. 5813-0413-00000 SACCAMBRITO U 1991 HIST. SIRV. 5813-0413-0000	SACRAMENTO

	NRS CRIT	
	STAT-DAT	
Page 44 09-18-06	PROG PRG-REFERENCE-NUMBER STAT-DAT NRS CRIT	
CRAMENTO County.	. OWN YR-C OHP-	
e Historic Property Data File for SACRAMENTO County.	CITY.NAME	
Historic Property		
* * * Directory of Properties in the H	T.ADDRESS NAMES NAMES CITY.NAME OWN YR-C OHP-PROG. PRO	
Directory of	3	
	PROPERTY-NUMBER PRIMARY-# STREET.ADDRESS.	
OFFICE OF HIS1 IC PRESERVATION	ER PRIMARY-#	
OFFICE OF H	PROPERTY-NUMB	

1									
	TO 11 CH		SACRAMENTO	D	1907	HIST. SURV.	5813-0423-0000		7R
	4 12		SACRAMENTO	Þ	1913	HIST.SURV.	5813-0424-0000		7R
	4 [ED SMITH - GAS STATION. TERRY TUNE	SACRAMENTO	Д	1927	HIST.SURV.	5813-0761-0000		582
	4 1		SACRAMENTO	Þ	1894	HIST.SURV.	5813-0425-0000		7R
	4 6		SACRAMENTO	Þ	1895	HIST.SURV.	5813-0426-0000		7R
	ų į		SACRAMENTO	D	0	PROJ.REVW.	HUD910425F	05/11/91	6Y
	4 5	EME NOTTATS HATH-VINITY OFFICE SACRETION OFFICE	SACRAMENTO	Д		HIST.RES.	DSA-34-SPS-3144	05/24/95	6.7
	FLORIN		SACRAMENTO	Д	1910	PROJ.REVW.	COE040203A	03/01/04	К9
	FLORIN	DIAS FAMILY RANCH	SACRAMENTO	д	1925	HIST.RES. PROJ.REVW.	DOE-34-04-0031-0000 COE040628C	12/09/04	6Y 6Y
				t	0	HICT CIBY	5812-1027-9999		Z
		TERY	SACRAMENTO	ו אב	100T	HISI.SUKV.	5613-1021		200
	FOLSOM	, TOPPING	SACRAMENTO	ם יכ	1837	HISI SUKV.	5813-1017-0000		582
	FOLSOM	PARK, CRESCENT	SACRAMENTO	цр	1924	HIST SHRV	5813-1018-0000		582
	FOLSOM	PAKK,	SACRAMENTO	μД	1924	HIST STRV	5813-1019-0000		582
	FOLSOM	CRESCENT PARK, CRESCENT WALK	SACRAMENTO	цΩ	1924	HIST. SURV.	5813-1020-0000		582
	FOLSOM	PARK, CRESCENT	SACRAMENTO	, Δ	1924	HIST SURV.	5813-1021-0000		582
	FOLSOM		SACRAMENTO	, Δ	1931	HIST.SURV.	5813-1022-0000		582
	3608 FOLSOM BLVD	SBOKG KESIDENCE;	SACRAMENTO	. Δ.	1915	HIST. SURV.	5813-1023-0000		582
			SACRAMENTO	Д	1910	HIST.SURV.	5813-1024-0000		7N
	TO LO TO	Ø	SACRAMENTO	Д	1930	HIST.SURV.	5813-1025-0000		582
	FOLSOM		SACRAMENTO	д	1927	HIST.SURV.	5813-1026-0000		582
	FOLSOM	DUCCINIS SHOE REPAIR, COSTAS BUTCHE	SACRAMENTO	д	1930	HIST.SURV.	5813-1028-0000		582
	FOLSOM	GABRIELLIS GROCERY; LIBERTY BOOK S	SACRAMENTO	Д	1910	HIST.SURV.	5813-1029-0000		NZ NZ
	FOLSOM	DUNCANS STORE, BRIGHTON OIL	SACRAMENTO	Д	1910	HIST.SURV.			582
	7716 FOLSOM BLVD	CHURICH RESIDENCE	SACRAMENTO	Δ,	1924	HIST.RES.	DOE-34-99-0036-0000	07/26/99	Κ9
						PROJ.REVW.	FTA970129A	07/26/99	6Y
	CHAPTER MICOLOGICAL TANGE		OBJECTIVE CO. S.O.	Ė	000	HIST. SURV.	5813-1031-0000	00/10/00	785
	7915 FOLSOM BLVD		SACKAMENTO	ንተ	1382	PROJ.REVW.		08/21/00	7. 6. 7.
	7919 FOLSOM BLVD		SACRAMENTO	Ω	1982	HIST.RES.	DOE-34-00-0021-0000	08/21/00	ξ. 6
						PROJ.REVW.	FHWA000731A	08/21/00	λ9
	7991 FOLSOM BLVD		SACRAMENTO	Д	1979	HIST.RES.	DOE-34-00-0023-0000	08/21/00	К9
	CIVIE MOSTOR 0008		CHUHAMENTO	Д	1996	PROJ.REVW.	FHWA000731A	08/21/00	67
				4)) 1	PROJ. REVW.	FHWA000731A	08/21/00	£9
	8001 FOLSOM BLVD		SACRAMENTO	Д	1984	HIST.RES.	DOE-34-00-0024-0000	08/21/00	ξ9
						PROJ.REVW.	FHWA000731A	08/21/00	49
	8090 FOLSOM BLVD		SACRAMENTO	д	1996	HIST.RES.	DOE-34-00-0028-0000	08/21/00	6Y
	8099 FOLSOM BLVD		SACRAMENTO	Δ,	1995	HIST.RES.	DOE-34-00-0025-0000	08/21/00	, , ,
						PROJ.REVW.	FHWA000731A	08/21/00	К9
	8280 FOLSOM BLVD	PERKINS RANCH, PERKINS RESIDENCE	SACRAMENTO	ሲ	1910	HIST.RES.	DOE-34-99-0038-0000	07/26/99	282
						PROJ.REVW.	FTA970129A	07/26/99	282
	THE MICHIGAN			í		HIST.SURV.	5813-1032-0000	t	38
	8234 FOLSOM BLVD	PERKINS COMPANI GROCERI SIORE, PER	SACKAMENTO	74	131/	HIST. KES.	DOE-34-99-0039-0000	01/26/99	6 Y
						FROJ. REVW.	FTA970129A 5813-1033-0000	07/26/99	9 X
	8354 FOLSOM BLVD		SACRAMENTO	Д	1920	HIST.RES.	DOE-34-99-0040-0000	07/26/99	
						PROJ.REVW.	FTA970129A	07/26/99	К9
	9140 FOLSOM BLVD	路,	SACRAMENTO	Д.	1927	HIST.SURV.	5813-0988-0000		38
	99/8 FOLSOM BLVD	PFINGST REALTY COMPANY BUILDING	SACRAMENTO	Þ	1912	HIST.RES.	DOE-34-94-0056-0000 FTB931206B	01/03/94	282
	2270 FORREST ST		CACRAMENTO	E		DEC.T PEVM	115/31200A	#C/50/10	2 2
	FRANKLIN BLVD	SACRAMENTO HOUSING AND REDEVELOPME	SACRAMENTO) Þ		PROJ. REVW.	HTD890919A	04/42/40	7 7 9

	NRS
	STAT-DAT
Page 45 09-18-06	PRG-REFERENCE-NUMBER
OFFICE OF HISTUC PRESERVATION * * * Directory of Properties in the Historic Property Data File for SACRAMENTO County. Page 45	PROPERTY-NUMBER PRIMARY-# STREET.ADDRESS NAMES NAMES CITY.NAME OWN YR-C OHP-PROG PRG-REFERENCE-NUMBER STAT-DAT NRS
OFFICE	PROPERT.

Ħ	* * * Directory	Droperties in the Historic Property	Data File for SACRA	AMENTO OWN Y	SACRAMENTO County. Pa. COWN YR-C OHP-PROG	ge	. 45 09-18-06 PRG-REFERENCE-NUMBER	STAT-DAT	NRS CRIT	H
Y-NUMBER PRIMARY-#	SIKEELADDKESS	Walded								
048904	2949 FRANKLIN BLVD	STEINBRENNER / HOLLOWAY RESIDENCE,	SACRAMENTO		HIST.	SURV.	5813-1034-0000	,	582	
048905	FRANKLIN	CLAIBORNE GROCERY, OAK PARK OFFICE	SACRAMENTO	ъ		SURV.	5813-1035-0000		5S2	
90000	FPANKT.IN	125	SACRAMENTO		1910 HIST.SURV.		5813-1036-0000		582	
0.000	TICHING THE	FINCE BRYON/KOT	SACRAMENTO		1901 HIST.SURV		5813-1037-0000		582	
040907	EDANICI IN		SACRAMENTO		0 PROJ.REVW.		HUD910517D	06/13/91	К9	
0.70452	FRANKLIN	MOH SINDIATE TO HORIND SIESOE TO	SACRAMENTO		31		5813-1038-9999		3D	
048908	FRANKLIN	5	SACRAMENTO	Д			DOE-34-04-0003-0000		K9	
048909	8700 FRANKLIN BLVD	SIMS KAMOR			PROJ.		COE040209A	02/25/04	ΣX	
					HIST. SURV		5813-1039-9999		5D2	
1	Carre massagan		SACRAMENTO	Б	1937 HIST.RES.		DOE-34-96-0081-0000		К9	
100275	FREEFORT BLVD						FTA930422A	01/28/96	К9	
1			CHNEMEROAS	Ъ	1928 HIST.RES.		DOE-34-96-0034-0000	01/28/96	· ¥9	
100207	1928 FREEPORT BLVD						FTA930422A	01/28/96	Х9	
			SACRAMENTO	Б	1929 HIST.RES.		DOE-34-96-0071-0000	01/28/96	K9	
100257	1929 FREEPORI BLVD						FTA930422A		ξ 9	
() () ()	Civila macamana otac		SACRAMENTO	Ъ	1940 HIST.RES.		DOE-34-96-0016-0000		К9	
987007	ZOIS FREEFORI BLVD				PROJ. REVW		FTA930422A		4	
701001	2527 FREEDORT BLVD		SACRAMENTO	ъ	1908 HIST.RES.		DOE-34-96-0017-0000		Т 9	
, 21001					PROJ. REVW		FTA930422A		Λ9	
100188	2535 FREEPORT BLVD		SACRAMENTO	Ъ	1927 HIST.RES.		DOE-34-96-0018-0000		К9	
201001					PROJ. REVW		FTA930422A		К9	
100189	2543 FREEPORT BLVD		SACRAMENTO	ц	1928 HIST.RES.		DOE-34-96-0019-0000		Σ9	
\ 0 1 0 1					PROJ. REVW		FTA930422A		6Y	
081001	2551 FREEPORT BLVD		SACRAMENTO	ъ Д	1928 HIST.RES.		DOE-34-96-0020-0000		79	
					PROJ. REVW		FTA930422A		6Y	
100191	2559 FREEPORT BLVD		SACRAMENTO	Д	1928 HIST.RES.		DOE-34-96-0021-0000		6Y	
					PROJ. REVW		FTA930422A	01/28/96	6У	
100194	2565 FREEPORT BLVD		SACRAMENTO	ы	1926 HIST.RES		DOE-34-96-0023-0000	01/28/96	4	
					PROJ. REVW		FTA930422A	01/28/96	6У	
100196	2575 FREEPORT BLVD		SACRAMENTO	Д	1926 HIST.RES		DOE-34-96-0025-0000	01/28/96	K9	
					PROJ. REVW		FTA930422A	01/28/96	Д 9	
991001	2583 FREEDORT RIVE		SACRAMENTO	Д	1926 HIST.RES		DOE-34-96-0027-0000	01/28/96	К9	
001						٧.	FTA930422A	01/28/96	¥9	
100201	2601 FREEDORT BLVD		SACRAMENTO	Д	1926 HIST.RES		DOE-34-96-0029-0000	01/28/96	6Y	
1 0 0 0 0 0 0 0 0 0 0 0 0 0 0 0 0 0 0 0							FTA930422A	01/28/96	Х9	
100203	2605 FREEPORT BLVD		SACRAMENTO	Д	1926 HIST.RES		DOE-34-96-0141-0000	01/28/96	К9	
					PROJ.REVW		FTA930422A	01/28/96	6Y	
100204	2609 FREEPORT BLVD		SACRAMENTO	Д	1926 HIST.RES		DOE-34-96-0031-0000	01/28/96	4	
					PROJ.REVW		FTA930422A	01/28/96	К9	
100205	2615 FREEPORT BLVD		SACRAMENTO	Д	1938 HIST.RES		DOE-34-96-0032-0000	01/28/96	6Y	
							FTA930422A	01/28/96	ξ3	
100206	2617 FREEPORT BLVD		SACRAMENTO	Д	1929 HIST.RES.		DOE-34-96-0033-0000	01/28/96	6Y	
							FTA930422A	01/28/96	6Y	
100209	2625 FREEPORT BLVD		SACRAMENTO	Д	1925 HIST.RES		DOE-34-96-0036-0000	01/28/96	ΕΥ	
							FTA930422A	01/28/96	6Y	
100211	2629 FREEPORT BLVD		SACRAMENTO	Д	1925 HIST.RES.		DOE-34-96-0038-0000	01/28/96	6Y	
							FTA930422A	01/28/96	6Y	
100213	2033 FREEPORT BLVD		SACKAMENTO	74	1925 HISI.KES.		DOE-34-96-0040-0000	01/28/96	10	
2 COOL	3637 EPEEDOBT BIM		CHINEMACO	t	1027 HICT DEC		FIRSTON ZA	01/20/00	7.0	
4 1 1			O THE PROPERTY OF				FTA930422A	01/28/96	7.5 6.4	
100215	2641 FREEPORT BLVD		SACRAMENTO	Д	1925 HIST.RES		DOE-34-96-0042-0000	01/28/96	К9	
					-		FTA930422A	01/28/96	6Y	
100219	2649 FREEPORT BLVD		SACRAMENTO	Д	1924 HIST.RES.		DOE-34-96-0046-0000	01/28/96	K9	
0000	מייות שמטמחחחם נחלנ		OHIVETON ROLL ROLL				FTA930422A	01/28/96	6Y	
100220	ZOSS FREEPORT BLVD		SACKAMENTO	7 ⁴	1925 HIST.KES.	_	JOE-34-96-0047-0000	01/28/96	Ħ O	

CRIT																
NRS	К9	6Y 6Y	6Y 6Y	КЭ 8	6Y 6Y	K9	6Y 6Y	6¥ 6¥	6Y 6Y							
STAT-DAT	01/28/96	01/28/96 01/28/96	01/28/96	01/28/96 01/28/96	01/28/96 01/28/96	01/28/96 01/28/96	01/28/96 01/28/96	01/28/96	01/28/96	01/28/96 01/28/96	01/28/96	01/28/96 01/28/96	01/28/96	01/28/96	01/28/96	01/28/96
Page 46 09-18-06 PRG-REFERENCE-NUMBER	FTA930422A	DOE-34-96-0048-0000 FTA930422A	DOE-34-96-0049-0000 FTA930422A	DOE-34-96-0051-0000 FTA930422A	DOE-34-96-0053-0000 FTA930422A	DOE-34-96-0054-0000 FTA930422A	DOE-34-96-0055-0000 FTA930422A	DOE-34-96-0056-0000 FTA930422A	DOE-34-96-0058-0000 FTA930422A	DOE-34-96-0060-0000 FTA930422A	DOE-34-96-0061-0000 FTA930422A	DOE-34-96-0062-0000 FTA930422A	DOE-34-96-0063-0000 FTA930422A	DOE-34-96-0064-0000 FTA930422A	DOE-34-96-0065-0000 FTA930422A	DOE-34-96-0140-0000 FTA930422A
P-PROG	PROJ.REVW.	HIST.RES. PROJ.REVW.														
Coun YR-C		1926	1925	1926	1926	1926	1926	1930	1927	1927	1927	1937	1939	1939	1939	1939
SACRAMENTO		Δ	ď	Δι	Δ,	Ф	ф	Д	Д	Д	Δ	Ω	Сı	Д	Ωı	Δ,
ty Data File for SACRAMENTO County. CITY.NAME OWN YR-C OH		SACRAMENTO														
ALIC PRESERVATION * * * Directory of Properties in the Historic Property PRIMARY-# STREET.ADDRESS		2657 FREEPORT BLVD	2663 FREEPORT BLVD	2669 FREEPORT BLVD	2673 FREEPORT BLVD	2677 FREEPORT BLVD	2681 FREEPORT BLVD	2685 FREEPORT BLVD	2701 FREEPORT BLVD	2705 FREEPORT BLVD	2709 FREEPORT BLVD	2713 FREEPORT BLVD	2717 FREEPORT BLVD	2721 FREEPORT BLVD	2725 FREEPORT BLVD	2729 FREEPORT BLVD
OFFICE OF HIS1CAIC PRESERVATION PROPERTY-NUMBER PRIMARY-# STREET		100221	100222	100224	100226	100227	100228	100229	100233	100237	100239	100241	100243	100244	100246	100249

01/28/95 01/28/95 01/28/96

FTA930422A FTA930422A

PROJ. REVW PROJ. REVW PROJ. REVW

HIST.RES. HIST.RES. HIST.RES.

Д Д Д

SACRAMENTO

FREEPORT BLVD

2771 2775

100270

100272 100273

100266

100263

100261

FREEPORT BLVD

2779 FREEPORT BLVD 2789 FREEPORT BLVD

100277

2769 FREEPORT BLVD

SACRAMENTO SACRAMENTO

FTA930422A

PROJ. REVW

HIST.RES.

01/28/95

FTA930422A FTA930422A

01/28/96 01/28/96 01/28/96

FTA930422A

01/28/96 01/28/96 01/28/96 01/28/96

DOE-34-96-0068-0000 DOE-34-96-0069-0000 DOE-34-96-0070-0000 DOE-34-96-0072-0000 DOE-34-96-0073-0000 DOE-34-96-0074-0000 DOE-34-96-0076-0000 DOE-34-96-0078-0000 DOE-34-96-0079-0000 DOE-34-96-0080-0000 DOE-34-96-0082-0000

FTA930422A FTA930422A

PROJ. REVW. PROJ. REVW.

HIST.RES.

1927 1929 1929 1938 1938 1938 1935 1938 1938 1938 1935

Д Д Д Д

SACRAMENTO SACRAMENTO

2733 FREEPORT BLVD

100252 100253

HIST.RES.

01/28/96 01/28/96 01/28/96 01/28/96 01/28/96 01/28/96 01/28/96 01/28/96 01/28/96 01/28/95

FTA930422A

HIST.RES. PROJ.REVW.

SACRAMENTO SACRAMENTO

FTA930422A FTA930422A

PROJ. REVW

HIST.RES.

PROJ.REVW.

HIST.RES.

Д Д

SACRAMENTO

2755 FREEPORT BLVD

100259

100255

2761 FREEPORT BLVD 2765 FREEPORT BLVD

2745 FREEPORT BLVD

2737 FREEPORT BLVD

PROJ. REVW PROJ. REVW

HIST.RES.

Д Д

HIST.RES.

SACRAMENTO SACRAMENTO SACRAMENTO

	NRS.
	STAT-DAT
Page 47 09-18-06	PRG-REFERENCE-NUMBER
opert	NAMES CITY.NAME OWN YR-C OHP-PROG PRG-REFERENCE-NUMBER STAT-DAT NRS
* Directory of Pr	DDRESS
. * * NOIL	STREET. ADDRES
OF HISTCC PRESERVAT	PRIMARY-# ST
OFFICE OF HISTC	PROPERTY-NUMBER

OF HISTCC PRESERVATIONNUMBER PRIMARY-# STREE	* * * Directory I.ADDRESS	of Properties in the Historic Property NAMES	Data File for SACKA CITY.NAME	SACKAMENIO	YR-C OHP-PROG	PRG-REFERENCE-NUMBER	STAT-DAT NF	NRS CRIT	E
0,000	27ас ввеворен вімп		SACRAMENTO	ъ	1938 HIST.RES.	DOE-34-96-0084-0000	01/28/96 6Y		
6,7001						FTA930422A			
100280	2797 FREEPORT BLVD		SACRAMENTO	ъ	1938 HIST.RES. PRO.T REVW	DOE-34-96-0085-0000 FTA930422A	01/28/96 6Y 01/28/96 6Y	.	
100283	2801 FREEPORT BLVD		SACRAMENTO	ъ 1	1938 HIST.RES.	DOE-34-96-0087-0000		.	
1			OFFICER	0	PROJ.REVW.	FTA930422A DOE-34-96-0089-0000	01/28/96 6Y 01/28/96 6Y	.	
100285	2809 FREEPORT BLVD		SACKAMENTO			FTA930422A			
100289	2817 FREEPORT BLVD		SACRAMENTO	ъ 1	1938 HIST.RES.	DOE-34-96-0091-0000	01/28/96 6Y	.	
100001	2825 BERDORY BLVD		SACRAMENTO	ъ	PROJ.KEVW. 1938 HIST.RES.	FTA930422A DOE-34-96-0092-0000			
1			OMMENT A CENT A CENT	<u>ر</u>	PROJ.REVW.	FTA930422A	01/28/96 6Y	.	
100294	2833 FREEPORT BLVD		SACRAMENTO		3	FTA930422A			
100296	2841 FREEPORT BLVD		SACRAMENTO	P 1	938	DOE-34-96-0094-0000	01/28/96 6Y	. . .	
	Face		CHURAMENTO	Д.	PROJ.REVW. 1937 HIST.RES.	FTA930422A DOE-34-96-0095-0000	01/28/96 6Y		
100298	Z855 FKEEFOKI BLVD					FTA930422A	96	ν.	
100337	2857 FREEPORT BLVD		SACRAMENTO	Д	1930 HIST.RES.	DOE-34-96-0096-0000	01/28/96 6Y		
	מזיות התסתחתתם יוסי		OTNEMAGE	Σ.	936 HIST RES.	FTA93042ZA NPS-01001193-9999		, AC	
048911	3066 FKEEFOKI BLVD	TOR BIGH SCHOOL	or managed and of the control of the	•		34-0072			
					HIST.SURV.	5813-1041-0000			
129227	FREEPORT	HIGH SCHOOL	SACRAMENTO	Σ		NPS-01001193-0007	11/02/11 dt 59/51	AC A	
129220	FREEPORT	SENIOR HIGH SCHOOL	SACRAMENTO		1938 HIST.RES.	NPS-01001193-0001	TI/02/01 ID		
129226	FREEPORT	C K MCCLATCHY SENIOR HIGH SCHOOL S	SACRAMENTO	Σ	HIST. RES.	NPS-ULUULISS-UUG			
129224	FREEPORT		SACRAMENTO	ΣΣ		NPS-01001193-0004	U1 /02/01 G1 10/20/11	A AC	
129221	FREEPORT	MCCLATCHY SENIOR HIGH	SACKAMENTO		1938 HISL KES.	NFS-01001193-0002			
129222	3066 FREEPORT BLVD	C K MCCLATCHY SENIOR HIGH SCHOOL F	SACKAMENIO	ΣΣ	HISI.KES.	NPS-01001193-0003			
048912	FREEPORT	CRAMENT	SACRAMENTO		1928 HIST.RES.	NPS-94000924-0000			
						34-0030			
					HIST. SURV.	5813-1042-9999			
091291	FREEPORT	CITY COLLEGE	SACRAMENTO			5813-1042-0002	94		
091292	FREEPORT	CITY COLLEGE	SACRAMENTO			5813-1042-0003			
091290	FREEPORT	CITY COLLEGE	SACRAMENTO			5813-1042-0001			
091293		CITY COLLEGE	SACRAMENTO			5813-1042-0004	08/22/94 1D		
091294 091295	3835 FREEPORT BLVD 3835 FREEPORT RIVD	SACRAMENIO CITI COLLEGE AERONAUTIC	SACRAMENTO	ם כ	1939 HIST SURV.	5813-1042-0005 5813-1042-0006	08/22/94 ID	A A	
100356	FREEPORT		SACRAMENTO			DOE-34-96-0105-0000			
					PROJ.REVW.	FTA951106		ы	
100488	3835 FREEPORT BLVD	SACRAMENTO STADIUM/HUGHES STADIUM	SACRAMENTO	D 1	1928 HIST.RES.	DOE-34-96-0144-0000			
					PROJ.REVW.	FTA951106A	01/28/96 28	2SZ AC	
					PROJ. REVW.	FTA930422A		282 AC	
048913	4305 FREEPORT BLVD	CECCARELLI RESIDENCE, COOK COMPANY	SACRAMENTO		1933 HIST.SURV.	5813-1043-0000		582	
048394	FRONT ST	BOYD & DAVIS	SACRAMENTO	0 n		NHL-66000219-0023		0	
048443	FRONT ST	OLD SACRAMENTO HISTORIC DISTRICT	SACRAMENTO		1851 HIST.RES.	NHL-66000219-9999	10/15/66 18	ro l	
048651	FRONT ST	CITY OF SACRAMENTO STORAGE	SACRAMENTO		1915 HIST.SURV.	SHL-0812-0000 5813-0952-0000		1CL 582	
089406	FRONT ST	Ð	SACRAMENTO	U 1		SHL-0780-0000		1CL	
090455	FRONT	SITE OF FIRST STAGE AND RAILROAD	SACRAMENTO			SHL-0598-0000	05/22/57 7L	د	
048372	925 FRONT ST	EAGLE THEATER	SACRAMENTO	S	FED. FND. PR			ت.	
					FED. FND. PR			، د	
					HIST.RES.	NHL-66000219-0001	10/16/66 1D	0 -	
					DIO1.ABO.	Shb-00%0-0000			

	NRS (
	STAT-DAT
Page 48 09-18-06	OG PRG-REFERENCE-NUMBER
OFFICE OF HISIC PRESERVATION * * * Directory of Properties in the Historic Property Data File for SACRAMENTO County.	PROPERTY-NUMBER PRIMARY-# STREET.ADDRESS NAMES NAMES CITY.NAME OWN YR-C OHP-PROG PRG-REFERENCE-NUMBER STAT-DAT NRS C

CE OF HISIC PRESERVATION IY-NUMBER PRIMARY-# STREE	* * * T.ADDRESS.	Directory of Properties in the Historic Property NAMES	Historic Property Data File for SACRAMENTO County.	AMENTO C	P-PROG	Page 48 09-18-06 PRG-REFERENCE-NUMBER	STAT-DAT N	NRS CRIT	
073578	1000 FRONT ST	DELTA KING	SACRAMENTO	о	FED. FND. PR	HPF-06-10816	01/01/81 7	7L 283	
9969	1015 FRONT ST	BRANNAN BLDG 2: NEWTON BOOTH HOME	SACRAMENTO	0 D	TAX.CEKT. HIST.RES.	NHL-66000219-0017		1D	
					HIST.RES.	SHL-0596-0000		7L	
048389	1017 FRONT ST	BOOTH BLDG 1	SACRAMENTO	0 D	HIST.RES.	NHL-66000219-0018	10/16/66 1	11	
048390	FRONT	BOOTH BLDG 2	SACRAMENTO		0 HIST.RES.	NHL-66000219-0019		20	
073873	FRONT	BOOTH BUILDING	SACKAMENIO	11 4		014182CA		2D3	
048391	1023 FRONT ST	LEGGEII ALE NOUSE			TAX.CERT.	537.9-34-0012		2D3	
					HIST.RES.	NHL-66000219-0020		1D	
048392	1029 FRONT ST	UNITED STATES HOTEL	SACRAMENTO		HIST.RES.	NHL-66000219-0021		1D	
048393	FRONT	NEW YORK DRUG STORE	SACRAMENTO		HIST.RES.	NHL-66000219-0022		1D	
048411	FRONT	LAMBARD FLOUR MILLS	SACRAMENTO		HIST.RES.	NHL-66000219-0040		10	
048409	FRONT	STEVENS, CHESLEY & CO	SACRAMENTO		HIST.RES.	NHL-66000219-0038		10	
048410	FRONT	ARK & COMPA	SACRAMENTO		HIST.RES.	NHL-66000219-0039		1D	
048412	1113 FRONT ST		SACRAMENTO	0 D	HIST.RES.	NHL-66000219-0041		d (
048413	1115 FRONT ST		SACRAMENTO		HIST.RES.	NHL-66000219-0042	10/16/66	2 6	
048414	1117 FRONT ST	SACRAMENTO CRACKER COMPANY 3	SACRAMENTO		HIST. KES.	NHL-66000219-0043		J 1	
048415	1119 FRONT ST		SACRAMENTO		HIST.RES.	NHL-66000219-0044	10/16/66 1	םן נו	
048427	1201 FRONT ST	STANFORD BROTHERS WAREHOUSE	SACRAMENTO		HIST.RES.	NHL-66000219-0056		d t	
048428	1207 FRONT ST		SACRAMENTO			NHL-66000219-005/		30	
048650	FRONT	SACRAMENTO GAS CO., P.G. &E. COMPLE	SACRAMENTO	Σ ;	1859 HIST.SUKV.	DOE 34 67 0003 0000	76/41/01	א נ	
112490	2101 FRONT ST	SUMP 1	SACKAMENTO	-1		EPA971017A			
	תם מסמו משווותם	PITTIPING 242. CENEBAL DIRECTE WARE	SACRAMENTO		1946 HIST.SURV.	5813-0989-0016		7N	
048819		SET D SEDVICE SHELL CENTER	SACRAMENTO	F 19		5813-0989-0022	7	7N	
048823		BILLING #655 / ADMINISTRATION GEN	SACRAMENTO			COE930810A	11/16/93 6	Т9	
000000000000000000000000000000000000000						5813-0989-0027		7N	
048831	FRUITRIDGE RD	BUILDING #671 / THEATER	SACRAMENTO	F 19	1945 HIST.RES.	DOE-34-93-0035-0000	09/11/93 6	Х9	
						COE930810A		Т9	
					HIST.SURV.	5813-0989-0028	11/16/93 7	7N	
048824	FRUITRIDGE RD		SACRAMENTO		1946 HIST.SURV.	5813-0989-0021		7N	
048832		#672 / SP	SACRAMENTO	F 19	1945 HIST.RES.	DOE-34-93-0034-0000		49	
					PROJ.REVW.	COE930810A		КУ	
					HIST.SURV.	5813-0989-0029	11/16/93 7	7N	
048833		/ OF	SACRAMENTO	F 15		5813-0989-0030		7N	
048829	FRUITRIDGE RD	BUILDING #651 / GEN INST BUILDING	SACRAMENTO		1925 PROJ.REVW.	COE930810A	11/16/93 6		
						5813-0989-0026		N.	
048835		EMET	SACRAMENTO	H 18		5813-0989-9999		Z ;	
089331	FRUITRIDGE RD	BUILDING #682 / SACRAMENTO ARMY DE	SACRAMENTO		1962 HIST.RES.	DOE-34-93-0008-0000		6Y	
						COE930810A		6.7	
089332	FRUITKIDGE KD	BUILLUING #558	SACKAMENTO	0	1962 HIST.RES.	DOE-34-93-0009-0000		6 Y	
789335	תם מיתום מווסמ	modad was omnamedors of oniditie	CHINDWAGOAO		PROU'REVW.	DOE 34 93 0011 0000	0 (0/11/00	10	
		BOILDING 330, SACKAMENIO ARMI DEFOI	SACKAMENTO))	1962 HISI.KES.	DOB-34-33-0011-0000		+ ≯	
98880	תם מסתומתוומם	moded ymdr omnawrdoro ore onidilid	CHINDMEDICAL	71	PROU. KEVW.	COESSURIUA DOE 34 63 6612 0000	09/11/93 6	9.5	
		BOIDDING 342, SACKAMENIO AKMI DEFOI	SACRAMENTO		1902 HISI.KES.	DOE-34-93-0012-0000		10	
089329	FRUITRIDGE RD	BUILDING #423 / SACRAMENTO ARMY DE	SACRAMENTO	U 15	1970 PROJ. REVW.	COE930810A		£5.	
089333	FRUITRIDGE RD	/ SACRAMENTO ARMY	SACRAMENTO			DOE-34-93-0010-0000		¥9	
						COE930810A		6У	
089330	FRUITRIDGE RD	BUILDING #601 / SACRAMENTO ARMY DE	SACRAMENTO	U 15	1962 HIST.RES.	DOE-34-93-0007-0000		КЭ	
						COE930810A		6У	
089334	FRUITRIDGE RD	modad ymak omiamkabko 110 bixta iiid	SACRAMENTO	19	1962 PROJ.REVW.	COE930810A		6Y	
		BOILDING 241, SACKAMENIO AKMI DEFOI	SACRAMENTO		1962 HISI.KES. DROT REVW	DOE: 34 - 43 - 0013 - 0000	09/11/93	6 Ý	
089328	FRUITRIDGE RD	BUILDING #420 / SACRAMENTO ARMY DE	SACRAMENTO	U 15	1977 PROJ.REVW.	COE930810A		7.9 6.Y	

THE OF HIST C PRESERV.	E OF HISTC PRESERVATION * * * Directory of Properties in the Y-NUMBER PRIMARY-# STREET.ADDRESSNAMES	of Properties in the Historic Property NAMES	Data File for SACRAMENTO CITY.NAME OWN Y	MENTO COUR	County. Page R-C OHP-PROG 1	FR 49 09-18-06 PRG-REFERENCE-NUMBER	STAT-DAT N	NRS CRIT
089338	FRUITRIDGE RD	BUILDING 241, SACRAMENTO ARMY DEPOT	SACRAMENTO	U 1962	HIST.RES.	DOE-34-93-0016-0000		K9
						COE930810A	09/17/93 6	67
089693		BUILDING #603 / SACRAMENTO ARMY DE	SACRAMENTO	U 1925	PROJ. KEVW.	COE930810A DOE-34-93-0042-0000		6Y
089680	FRUITRIDGE KD	/ SACKAMENIO ARMI				COE930810A		£9
089689	FRUITRIDGE RD	BUILDING #659 / SACRAMENTO ARMY DE	SACRAMENTO	U 1945	HIST.RES.	DOE-34-93-0041-0000	09/17/93 6	6Y 6Y
0 8 9 9 9 9 9 9 9 9 9 9 9 9 9 9 9 9 9 9	הא אטתואדוואא	RIIII.DING 242. SACRAMENTO ARMY DEPOT	SACRAMENTO	U 1946	HIST.RES.	DOE-34-93-0031-0000		6Y
00000					PROJ.REVW.	COE930810A		6Y
089339	FRUITRIDGE RD	BUILDING 240, SACRAMENTO ARMY DEPOT	SACRAMENTO	U 1962	HIST.RES.	DOE-34-93-0014-0000	09/17/93 6	6Y 6Y
0,000	תמ שבתומהוווסם	BITTING #650 / SACRAMENTO ARMY DE	SACRAMENTO	U 1957	HIST.RES.	DOE-34-93-0015-0000		6Y
082240					PROJ.REVW.	COE930810A		K9
089341	FRUITRIDGE RD	BUILDING 320, SACRAMENTO ARMY DEPOT	SACRAMENTO	U 1953	HIST.RES.	DOE-34-93-0017-0000		6Y
0 0 0 0 0 0 0 0 0 0 0 0 0 0 0 0 0 0 0 0	הא אנותא דוומא	HIII.DING 149 SACRAMENTO ARMY BASE	SACRAMENTO	U 1946	PROJ.REVW. HIST.RES.	COE930810A DOE-34-93-0026-0000	09/17/93 6 09/17/93 6	6 <u>Y</u>
						COE930810A		¥
089342	FRUITRIDGE RD	BUILDING 257, SACRAMENTO ARMY DEPOT	SACRAMENTO	U 1952	HIST.RES.	DOE-34-93-0018-0000	09/17/93 6	6Y 6Y
		קר עאפא הייות איים אר האום באור בייות ביים איים איים איים איים איים איים איים	I OTNEMACO.	1945		COE930810A		٠,
089691 089343	FRUITKIDGE RD FRUITKIDGE RD	BUILDING #853 / SACKAMENIO ARMI DE BUILDING 255, SACKAMENTO ARMY DEPOT		U 1952		DOE-34-93-0019-0000		6Y
					PROJ.REVW.	COE930810A	09/17/93 6	Z Z
089344	FRUITRIDGE RD	BUILDING 248, SACRAMENTO ARMY DEPOT	SACRAMENTO	7327 0	PROJ. REVW.	COE930810A		75 6Y
649640	FRUITRIDGE RD	BUILDING 244, SACRAMENTO ARMY DEPOT	SACRAMENTO	U 1946	-	DOE-34-93-0030-0000		КУ
						COE930810A		Х 9
089681	FRUITRIDGE RD	BUILDING #439 / SACRAMENTO ARMY DE	SACRAMENTO	U 1945		DOE-34-93-0032-0000		6Y
						COE930810A		6Y 6Y
089683	FRUITRIDGE RD	BUILDING 352, SACRAMENTO ARMY DEPOT	SACRAMENTO	U 1945	HIST.RES.	DOE-34-93-0033-0000	09/11/93	6Y 6V
2000	תם מסמומתווומם	TOTAL AMOR OWNERWARD AS SEC PRICITIES	ו היייאשעע פיי עט	1952		COE530810A		10
089345	FROITKIDGE KD	BOILDING 240, SACKAMENIO AKMI DEFOI				COE930810A		£5
089684	FRUITRIDGE RD	BUILDING #670 / SACRAMENTO ARMY DE	SACRAMENTO	U 1945		DOE-34-93-0036-0000		£5
					PROJ.REVW.	COE930810A		. X9
089685	FRUITRIDGE RD	BUILDING #668 / SACRAMENTO ARMY DE	SACRAMENTO	U 1945		DOE-34-93-0037-0000		6Y
								6Y
089680	FRUITRIDGE RD	BUILDING #666 / SACRAMENTO ARMY DE	SACKAMENTO	U 1945	PRO'T REVW	DOE-14-93-0038-0000 COE930810A	09/17/93 6	6Y 6Y
089349	FRUITRIDGE RD	BUILDING 140, SACRAMENTO ARMY BASE	SACRAMENTO	U 1946	-	DOE-34-93-0025-0000		K9
						COE930810A		6Y
089346	FRUITRIDGE RD	BUILDING #694 / SACRAMENTO ARMY DE	SACRAMENTO	U 1947		DOE-34-93-0022-0000		Ϋ́
	44 4544	`				COE930810A		6Y 2:
069347	FROITKIDGE KD	BUILDING #692 / SACKAMENTO AKMY DE	SACKAMENTO	U 1947	DEO: RES.	DOE-34-93-0023-0000	09/11/93	6 Y
089678	FRUITTRIDGE RD	BILLDING 251 SACRAMENTO ARMY DEPORT	CTNEMBADES	11 1946		DOE-34-93-0009-0000		70
						COE930810A		75 6Y
089687	FRUITRIDGE RD	BUILDING #663 / SACRAMENTO ARMY DE	SACRAMENTO	U 1945	HIST.RES.	DOE-34-93-0039-0000		6У
!!!!!!!!!!!!!!!!!!!!!!!!!!!!!!!!!!!!!!!						COE930810A		6Y
089677	FRUITRIDGE RD	BUILDING 253, SACRAMENTO ARMY DEPOT	SACRAMENTO	U 1946		DOE-34-93-0028-0000		КУ
089348	FRUITRIDGE RD	BILLING #690 / SACRAMENTS ARMY DE	CHNEMEROAS	7701 11	PROJ.REVW.	COE930810A	09/17/93 6	6Y 6V
						COE930810A		19 6Y
089692		/ SACRAMENTO		U 1925		COE930810A		К9
089688	FRUITRIDGE RD	BUILDING #661 / SACRAMENTO ARMY DE	SACRAMENTO	U 1945		DOE-34-93-0040-0000	09/17/93 (6Y
089676	FRUITRIDGE RD	BUILDING 154, SACRAMENTO ARMY DEPOT	SACRAMENTO	U 1946	HIST.RES.	DOE-34-93-0027-0000		79 79

OF HISTC PRESERVATION-NUMBER PRIMARY-# STREE	* * * F.ADDRESS	f Properties in the Historic Property NAMES	Data File for SACRAMENTO County. CITY.NAME OWN YR-C OH	AMENTO COUR OWN YR-C	P- PROC	Page 50 09-18-06 3., PRG-REFERENCE-NUMBER	STAT-DAT NRS	CRIT
117047	FRUITRIDGE RD	BUILDING #555 / SACRAMENTO ARMY DE	SACRAMENTO	Þ	PROJ.REVW. HIST.RES.	COE930810A DOE-34-93-0044-0000	09/17/93 6Y 09/17/93 6Y 09/17/93 6Y	
117048	FRUITRIDGE RD	BUILDING #452 / SACRAMENTO ARMY DE	SACRAMENTO	n	HIST.RES.	COED 3 - 0045 - 0000 COED 3 08 10A		
117049	FRUITRIDGE RD	BUILDING 247, SACRAMENTO ARMY DEPO	SACRAMENTO	n	HIST.RES.	DOE-34-93-0046-0000 COE930810A		
117050	FRUITRIDGE RD	BUILDING #848 / SACRAMENTO ARMY DE	SACRAMENTO	Þ	HIST.RES. PROJ.REVW.	DOE-34-93-0047-0000 COE930810A	09/17/93 6Y 09/17/93 6Y	
117051	FRUITRIDGE RD	BUILDING #150, SACRAMENTO ARMY DEP	SACRAMENTO	Þ	HIST.RES.	DOE-34-93-0048-0000	09/17/93 6Y	
117046	FRUITRIDGE RD	BUILDING 243, SACRAMENTO ARMY DEPO	SACRAMENTO	n	HIST.RES.	DOE-34-93-0043-0000		
117052	FRUITRIDGE RD	BUILDING #384, SACRAMENTO ARMY DEP	SACRAMENTO	D	HIST.RES.	COE930810A COE930810A		
100414	2601 FRUITRIDGE RD		SACRAMENTO	P 1940		DOE-34-96-0124-0000 FTA930422A	01/28/96 6Y 01/28/96 6Y	
07070	FRUITRIDGE			U 1940		HUD920514K	06/03/92 6Y	
072807	6800 FRUITRIDGE RD 3645 FILTON AVE	FIRST TRANSCONTINENTAL RAILROAD -	SACRAMENTO SACRAMENTO	. W	HIST.RES.	SHL-0780-8-0000		
138947			SACRAMENTO				!	
048059	Ö		SACRAMENTO	U 1863	HIST.SURV.	5813-0427-0000 NDS-77000328-0000	7R 11/17/77 1S	
048060	925 G ST	VAN VOORHIES HOUSE				5813-0428-0000	11/17/77 18	
048061	1018 G ST				_	5813-0429-0000	7R	
048062	<u>ن</u>					5813-0430-0000	7R 45	
048063			SACKAMENTO	18/1	HIST.SURV.	5813-0431-0000 E913-0432-0000	7. dr	
048065	1112 G ST					5813-0433-0000	7.R	
048465	O	HANLEY BLACKSMITH SHOP				5813-0762-0000	582	
048066	Ö					5813-0434-0000	7R	
048067	Ö					5813-0435-0000	7R	
048466	O	W.J. TOLAND-GROCER, SHOPPER'S MARK		P 1894		5813-0763-0000	5\$2	
048068	1509 G ST		SACRAMENTO	0687 0	O HIST SURV.	5813-0436-0000	7R	
048070	ט פ					5813-0438-0000	7R	
048071	Ö			U 1880		5813-0439-0000	7R	
048072	ט					5813-0440-0000	7R	
048073	r o					5813-0441-0000	7R	
048074	1826 G ST			U 1871		5813-0442-0000	7R	
048075	י פ		SACRAMENTO	1915	9 HIST.SUKV.	5813-0443-0000 5913-0444 0000	/R	
048077	ט פ	CRANSTON-GEARY RESIDENCE				NPS-97001662-9999	S1 86/22/10	c
		!				34-0051		ט ט
האארו	E 0					5813-0445-0000		
, to	ל	CKANSION-GEAKI KESIDENCE / GAKAGE	SACKAMENIO	7. 0.0. 7.	NAT.REG.	NPS-97001662-0001 34-0051	01/23/98 1D 01/23/98 1S	טט
114648	2101 G ST	CRANSTON-GEARY RESIDENCE - PLAYHOU	SACRAMENTO	Д	HIST.RES.	NPS-97001662-0002	01/23/98 6X	
048078	2120 G ST		SACRAMENTO	U 1912		5813-0446-0000		
048079	Ö					5813-0447-0000	7R	
048080	r U					5813-0448-0000	7R	
048081 048082	2418 G ST 2431 G ST		SACRAMENTO SACRAMENTO	U 1894 U 1907	4 HIST.SURV.	5813-0449-0000 5813-0450-0000	7R 7R	
							1	

	MR
	STAT-DAT
Page 51 09-18-06	PRG-REFERENCE-NUMBER
* * * Directory of Properties in the Historic Property Data File for SACRAMENTO County.	ADDRESS NAMES NAMES CITY.NAME OWN YR-C OHP-PROG PRG-REFERENCE-NUMBER STAT-DAT NR
OFFICE OF HISTLANCE PRESERVATION	PROPERTY-NUMBER PRIMARY-# STREET.ADDRESS

048083	2531 G ST		SACRAMENTO				00		7R	
048084	Ö		SACRAMENTO	D.			00		7R	
048085	2628 G ST		SACRAMENTO				00		7R	
048467	2718 G ST	MARSHAL SCHOOL, MARSHALL SCHOOL	SACRAMENTO				00		38	
048086	3012 G ST		SACRAMENTO	D D			00		7R	
072406	GERBER		SACRAMENTO		1941 PROJ.REVW				6Y	
126059	2231 GERBER AVE		SACRAMENTO		HIST.RES.		0000-50		, Q	
								03/31/00	0 K	
154327			SACRAMENTO				7		101	
048827		CHAPLAINS RESIDENCE	SACRAMENTO				4. (2 2	
048809		<u> </u>	SACRAMENTO	E4			9 1		Z :	
048828	GILBERT ST		SACRAMENTO				ť		Z :	
133698	3145 GRANADA WY	ENGINE CO. #4 AND TRUCK #2 / ENGIN	SACRAMENTO		1933 NAT.REG.	3. 34-0086		70/17/60	<u> </u>	
090985	GRAND ISLAND RD	RIVER MANSION	SACRAMENTO	n	HIST.RES.	ES. SPHI-SAC-002			7.T	
094046		ARTHUR SWEET HOUSE	SACRAMENTO	-	1924 HIST.RES		0000-2			В
				;	PROJ.REVW				787	~
066302	GROVE	HOUSING REHABILITATION	SACRAMENTO	, -	PROJ.KEVW	EVW. HUD8/1015A	0000-6		1 0 1	
094101	2245 GROVE ST	MAKQUIS HOUSE	SACKAMENTO	1	5		2000	12/21/94	¥9	
048814	GUAM WY	BUILDING 149, POST RESTAURANT	SACRAMENTO		946		.1		N/	
048087	917 H ST		SACRAMENTO	Þ			00			
048446	1021 H ST	JULIUS WETZLAR HOUSE	SACRAMENTO		1871 HIST.RES.		0000		SIS	ن ن
					HIST.SURV		٥.		אן נ	
					TAX.CEKT.	KT. 537.9-34-0027	_	07/77/82	202	
							2		ים מים מים	
048468	1115 H ST	THE DAILEY RECORDER	SACRAMENTO	Δ, ‡	1930 HIST.SURV.	URV. 5813-0765-0000	0 0		582	
048088	; ;		SACRAMENIO				0.0		א ל	
048089	1300 H ST	F	SACRAMENTO) F			0000		۲ ر د	
048090		CHARLES LAIS HOUSE	SACKAMENTO		1896 HIST.RES.		-0000	02/28/85	2 .	
					HIST. SUKV.	UKV. 5813-0967-0000	0 0		. T.S.	
048091	1307 H ST		SACRAMENTO		1865 HIST. SURV.		0.00		7.R	
135531	Ħ	ALTA MARIA APARTMENTS/ HOPKINS HOU	SACRAMENTO				00	02/06/02	٥,	Ü
048092			SACRAMENTO				0.0			
048094	1530 H ST		SACRAMENTO	D			00	11/10/70	18	
048093	1530 H ST	GOVERNORS MANSION/GALLATIN HOUSE	SACRAMENTO				-0000		18	
					HIST.SURV		00		18	
							0	89/10/90	1CL	
048095	I		SACRAMENTO	D.			00		7R	
048096	= ;		SACRAMENTO				00		7R	
048098	18 H 2181		SACKAMENTO				00		7R	
048099	: 11		SACKAMENIO) :) :	1910 HIST.SUKV.	UKV. 5813-0466-0000	000		۲ (۲	
048100	: :		SACKAMENTO				0.0		X	
048101	: ::		SACKAMENTO))	1910 HIST.SUKV.	UKV. 5813-0468-0000	000		X :	
048102	; ;:		SACRAMENTO				00		۲ ر ۲ ر	
048103	: ::		SACKAMENIO	> F	1880 HIST.SUKV.		0 0		X (
048104	Ξ.		SACRAMENTO			UKV. 5813-04/1-0000	0.0		X	
048469	1	BOITTEVARD DHARMACV	CAMBRIDA				00		۲ ر د د	
048105	H		SACRAMENTO			UKV. 5813-0/66-0000	0.0		252	
048106	Ħ		SACRAMENTO				0 0		¥	
048107	Ħ		SACRAMENTO) D			00		7.2	
048108	2119 H ST		SACRAMENTO				000		7.17	
048109	2120 H ST		SACRAMENTO				000		7.R	
048110			SACRAMENTO				000		7.1	
							2		<u> </u>	

	NRS
	STAT-DAT
Page 52 09-18-06	PRG-REFERENCE-NUMBER
ies in the Historic Property Data File for SACRAMENTO County.	CITY.NAME OWN YR-C OHP-PROG PRG-REFERENCE-NUMBER STAT-DAI NRS
irectory of Properties in the Historic Property	NAMES CITY.NAME C
N * * * Direct	ET.ADDRESS
10C PRESERVATION	PRIMARY-# STREET.ADDRESS
OFFICE OF HIS1	PROPERTY-NUMBER

Y-NUMBER PRIMARY-# STREET	RY-# STREET.ADDRESS	NAMES OWN YR-C OHP-PROG.	CITY.NAME	OWN	R-C OHP-PRO	3 PRG-REFERENCE-NUMBER	STAT-DAT N	NRS CF	CRIT
	Þ		CHNEMENTO		USUS.TSIH 2081	V. 5813-0479-0000	7R	o:	
048111	4 :		OTNOTACO	· -			7R	α.	
048112	Ξ;		SACRAMENIO				778	l Cr	
048113	I		SACKAMENIO				מר	: 0	
048114	I		SACKAMENTO				97	2 0	
048115	H		SACRAMENTO					2 2	
135528	Η	CAMELLIA COURT	SACRAMENTO				N/ 20/00/20		
048116	Η		SACRAMENTO	, ,				۲ ۲	
048117	2324 H ST	THE WINTERS HOUSE	SACRAMENTO		1890 TAX.CERT.				
	•				HIST.RES.	3. NPS-98001634~0000	01/25/99 15 01/25/99 15	ט נ	
					HAL.REG.	۵			
	1		Official		HIST.SUKV.	(V. 3813-0463-0000		. c	
048118	Ξ:		SACKAMENIO	, r			7.R		
048119	2400 H ST		SACRAMENTO					7R	
048120			SACRAMENTO				[7	7R	
048121			SACRAMENTO		HIST.		7R		
048122	4 :		SACRAMENTO		HIST		[7	7R	
048123	4 1		SACRAMENTO				7R	œ	
048125	: =		SACRAMENTO				7R	cz.	
048126	Ξ.		SACRAMENTO				17	cz.	
048127	Ξ.		SACRAMENTO		1915 HIST.SURV	tV, 5813-0495-0000	7R	œ	
048128	Ξ		SACRAMENTO				7R	œ	
048129	: =		SACRAMENTO		1885 HIST.SURV		7R	22	
048130	Ξ		SACRAMENTO			W. 5813-0498-0000	[7	22	
048131	Ħ		SACRAMENTO				7R	2	
048132	H		SACRAMENTO			3V. 5813-0500-0000	7.	24	
048133	Ξ		SACRAMENTO	D I	1898 HIST.SURV	RV. 5813-0501-0000	7	7R	
048134	Ħ		SACRAMENTO				7	8	
048793	3200 H ST	JOHN T. GREENE HOUSE/MARIA NICHOLA	SACRAMENTO		1915 HIST.RES.			ß	
					HIST.SURV			1.5	
							01/01/82 1	S	
048806	HAWAI	BUILDING 150, POST HEADQUARTERS	SACRAMENTO	ш				7N	
153414	5 HAZEL		SACRAMENTO	<u>Д</u>				6 Y	
153410	HAZEL		SACRAMENTO	Д				Б	
153407	HAZEL		SACRAMENTO					Х9	
153406	HAZEL		SACRAMENTO					K9	
153405	HAZEL		SACRAMENTO	д					
153418	HAZEL		SACRAMENTO					6Y	
153420	HAZEL		SACRAMENTO					6Y	
153424	HAZEL		SACRAMENTO					 79	
153404	HAZEL		SACRAMENTO	Δ,				Α.	
153430	SOLU HAZEL AVE	GRACE BIBLE CHURCH	SACRAMENTO					χ9	
153402	ושלאח		SACKAMENTO					6 Y	
153445	Tacku		SACKAMENTO					ρχ	
153450	UNVEI		SACKAMENTO					6Y	
ט איין ר	HAZEL		SACRAMENTO					6Y	
153260	SZIZ HAZEL AVE		SACRAMENTO					6Y	
153460	HAZEL		SACKAMENTO					6Y	
153267	ומסעוו		SACKAMENTO			,		6Y	
153462	HAZEL		SACKAMENTO	D, D	1954 PROJ.REVW	W. FHWA040629A	07/28/04 6	, A	
153464	HAZET.		SACISMENTO					× ;	
116479	HEDGE		SACRAMENIO	י ר		VW. FHWAU40629A	01/28/04 6	, , ,	
							, 6	7 7 2	
906220	1925 HELENA AVE		SACRAMENTO		1942 PROJ.REVW			• >-	
067499	6132 HERMOSA ST		SACRAMENTO	D.				· *	
								4	٠

	R
	NRS
	STAT-DAT
Page 53 09-18-06	
TO County. Pag	YR-C OHP-PROG
ACRAMENT	OWN
in the Historic Property Data File for SACRAMENTO County.	CITY.NAME
storic Property	
ies	:
* * Directory of Propertie	TREET.ADDRESS NAMES
* * * Dir	ADDRESS
RVATION	RIMARY-# STREET.ADDRESS
OFFICE OF HISTOLL C PRESERVAT	
FFICE OF HISTOLL PRESE	PERTY-NUMBER I
OFF	PROPE

CE OF HISTCALL PRESERVATION IY-NUMBER PRIMARY-# STREE	* * * T.ADDRESS.	Directory of Properties in the Historic Property Data File for SACRAMENTO County.	Data File for SAC CITY.NAME	RAMENTO	County YR-C C	y. Page 53 OHP-PROG PRG	53 09-18-06 PRG-REFERENCE-NUMBER	STAT-DAT N	NRS C	CRIT
124652	3405 HIGH ST		SACRAMENTO	Д	1940 H	HIST.RES.	DOE-34-00-0001-0000	07/02/00 6Y	× ×	
085266	9857 HORN RD	MILLS WINERY	SACRAMENTO	D	1920 H	HIST.RES.	MCD0005055 DOE-34-94-0057-0000 FTA931206A			
153660	4101 HOWARD AVE		SACRAMENTO	Q.		PROJ. REVW.	HUD050315B		· >-	
133091	HOWE AVE	ELECTRIC TRANSMISSION TOWER #7A	SACRAMENTO	Д	1919 H	HIST.RES. PROJ.REVW.	DOE-34-00-0008-0000 FHWA000731A	08/21/00 6Y 08/21/00 6Y	6Y 6Y	
133092	HOWE AVE	ELECTRIC TRANSMISSION TOWER #7B	SACRAMENTO	Д	1910 H	HIST.RES.	DOE-34-00-0009-0000	08/21/00 6Y	6 У	
133093	HOWE AVE	ELECTRIC TRANSMISSION TOWER #7C	SACRAMENTO	ф	1910 H	FROJ.REVW. HIST.RES.	FHWACOUTSTA DOE-34-00-0010-0000		. K9	
						PROJ.REVW.	FHWA000731A			
048705	I ST	I STREET BRIDGE / BRIDGE #24C-6	SACRAMENTO	တ	1911 H	HIST.RES. HIST.SURV.	NPS-82002233-0000 5813-1174-0000	04/22/82 1	1S C 1S C	
					, д	HIST.SURV.	5813-0966-0000			
048679	I ST	PLAZA PARK	SACRAMENTO	Σ	849	HIST.SURV.	5813-0956-0002		30	
048433	111 I ST	BIG 4 BLDG	SACRAMENTO	Þ	0	HIST.RES. HIST RES	NHL-66000219-0062 NHT-76000541-0000	10/16/66 1	15 15	
					; II	HIST.RES.	SHL-0600-0000		7L	
048434	113 I ST	BIG 4 BLDG	SACRAMENTO	D	0	HIST.RES.	NHL-66000219-0063	10/16/66 1	1D	
200		DINGLEY SDICE MILL	CACRAMENTO	=	r r	HIST.RES.	NHL-66000219-0071		10	
048444		MECHANICS EXCHANGE	SACRAMENTO	סס		HIST.RES.	NHL-66000219-0014		1D	
048470	Н	SOUTHERN PACIFIC RAILROAD COMPANY!	SACRAMENTO	д	1925 H	HIST.RES.	NPS-75000457-9999		1S A	AC
						HIST.SURV.	5813-0767-0000	01/01/75 3		บ
048915	н	BLACKSMITH EXTENSION, FORGE SHOP #	SACRAMENTO	ሷ ነ		HIST.SURV.	5813-1045-0000	w c	2 C	
048914	н :		SACKAMENTO	ו ייכ		HISI SUKV.	5813-1044-0000	ח ר	n (
048916		NEW ROLLING MILL & FORGE SHOP NO 2	SACRAMENTO	ביו ב	1875	HIST.SUKV.	5813-1046-0000	יו הי	ט מ	
04891/	401 1 SI	MACHINE SHOP,	SACRAMENTO	ıμρ		HIST SHRV	5813-1050-0000	ח הי	ט מ	
048922	• н	TRANSFER TABLE #1, TRANSFER TABLE	SACRAMENTO	, Д,		HIST.SURV.	5813-1052-0000	1 M	38	
048918	Н	/ PLANING MILL, COM	SACRAMENTO	Д		HIST.SURV.	5813-1048-0000	Ж	ഗ	
048921	401 I ST	PAINT SHOP, CAR SHOP #3	SACRAMENTO	Д	1878 F	HIST.SURV.	5813-1051-0000	М	တ	
048919	н	SHOP AND	SACRAMENTO	щ		HIST.SURV.	5813-1049-0000	m	ß	
048923	Н	TRANSFER TABLE #2, TRANSFER TABLE	SACRAMENTO	Д		HIST.SURV.	5813-1053-0000		S	
123358	401 I ST	SPRR PLATFORM AMENITY	SACRAMENTO	Д	1926 F	HIST.RES.	DOE-34-99-0049-0000		 79	
089324	431 T ST	/ Swidilia Seagas Vamila Nasiga	CHNHMAGOAS	F	I 9001	PROJ.REVW.	FTA970129A	07/26/99 6	7.1	
1	4	TOTAL		o	,	PROJ.REVW.	337.37-34-0113 GSA930819A	05/24/94 2	O.	AC
					щ	HIST.RES.	NPS-75000457-0001			AC
048471	н	HOTEL CALIFORNIAN, CALIFORNIA HOTE	SACRAMENTO	д		HIST.SURV.	5813-0768-0000		3.8	
048472	801 I ST	U S POST OFFICE/COURTHOUSE AND FED	SACRAMENTO	Ĺτι	1933 F	HIST.RES.	NPS-80000835-0000		18	
						HIST.SURV.	5813-0976-0000	01/01/80	18	
048473	18 T ST	SAC BAII. BOND AGENCY	OTHEMP	ρ	1 1897	HISI SOKV.	5813-0/59-0000	u r	2 2 2	
048678	ı -	SACRAMENTO CITY LIBRARY	SACRAMENTO	4 ≱		HIST DEC	3813-0//0-0000	, ,,,,,,,,,,,,,,,,,,,,,,,,,,,,,,,,,,,,,		ζ
)	4		SACKATIENTO	Ε		NAT REG	14-0023) C
					4 144	HIST.SURV.	5813-0956-0001		18 A	AC
0	1									
048680	1	SACRAMENTO CITY HALL	SACRAMENTO	Σ	1911 F	HIST.SURV.	5813-0956-0003	3	3D	
*/ * 0 * 0	1112 1 51	PHAKMACY ASSOCIATION HEADQUARTERS	SACRAMENTO	Д		HIST.SURV.	5813-1235-0000	<u>Г</u> д	7R 522	
135620	1126 I ST	LIQUOR STORE	SACRAMENTO	Д	1947 F	HIST. SURV.	5813-1236-0000	02/06/02 7	7.R	
048475	Н	B. F. GOODRICH TIRE CENTER	SACRAMENTO	Д		HIST.SURV.	5813-0775-0000		582	
048476	н	CARL LAMUS CO., SACRAMENTO AUTO SU	SACRAMENTO	Д		HIST.SURV.	5813-0776-0000	ľ	582	
048477	н н	RUSSELL & LOGAN BATTERY SERVICE	SACRAMENTO	Д,		HIST.SURV.	5813-0777-0000	S	582	
U484/8	1616 I ST	MILLER, COFFING, MCCARTHY AUTO REP	SACRAMENTO	д	1928 F	HIST.SURV.	5813-0778-0000	3	3.5	

Page 54 · 09-18-06

CRIT																																																			
NRS	38	7R	7R	7. I	7 K	77.	7R	X9	7R	7R	582	7R	7R	K	አ 6	4 K	7.8	7R	7R	7.R	7.R	7R	7R	7R	7R	7R	К9	¥9	Z 2	71,	7.7	1	2D	1D	$^{1}\Gamma$	10	10	71,	3 5	9 9	101	10	1D	110	7.K	18	13	X X	582	282	282
STAT-DAT								07/14/81																			01/28/96	01/28/96	01/28/96	01/28/96	05/25/87	10/16/66	05/02/82	10/16/66	05/22/57	10/16/66	10/16/66	05/22/57	10/06/80	10/16/66	10/16/66	10/16/66	10/16/66	10/16/66	01/20/82	01/01/81	10/19/78	05/16/85		07/26/99	07/26/99
PRG-REFERENCE-NUMBER	5813-0779-0000	5813-0503-0000	5813-0504-0000	5813-0505-0000	5813-0506-0000	5813-050/-0000 5813-0508-0000	7813-0509-0000	008681CA	5813-0510-0000	5813-0511-0000	5813-0780-0000	5813-0512-0000	5813-0513-0000	5813-0514-0000	5813-0515-0000	5813-0518-0000 5813-0517-0000	5813-0518-0000	5813-0519-0000	5813-0520-0000	5813-0521-0000	5813-0522-0000	5813-0523-0000	5813-0524-0000	5813-0525-0000	5813-0526-0000	5813-0527-0000	DOE-34-96-0136-0000	FTA930422A	DOE-34-96-0137-0000	FTA930422A SHT:-0610-0000	34-0021	NHI-66000219-0016	015082CA820117	NHL-66000219-0015	SHL-0604-0000	NHL-66000219-0002	NHL-66000219-0003	SHL-0605-0000	NAL-88000219-0004 005480CA800052	NHL-66000219-0033	NHL-66000219-0005	NHL-66000219-0006	NHL-66000219-0032	NHL-66000219-0007	537.9-34-0015	5813-0781-0000	NPS-78000744-0000	537.9-34-0004 028583CA	5813-0782-0000	DOE-34-99-0006-0000	FTA970129A
SACKAMENIO COUNCY. rage	HIST.SURV.	HIST.SURV.	HIST.SURV.	HIST.SURV.	HIST.SURV.	HIST. SURV.	HIST SIRV	TAX (NPS)	HIST. SURV.	HIST.SURV.	HIST.SURV.	HIST.SURV.	HIST.SURV.	HIST.SURV.	HIST. SURV.	HIST.SURV.	HIST SIRV	HIST SIRV.	HIST.SURV.	HIST.RES.	PROJ. REVW.	HIST.RES.	HIST RES	NAT REG	HIST.RES.	TAX. (NPS)	HIST.RES.	HIST.RES.	HIST.RES.	HIST.RES.	HIST.RES.	TAX (NPS)	HIST.RES.	HIST.RES.	HIST.RES.	HIST.RES.	HIST.RES.	TAX.CERT.	HIST.SURV.	HIST.RES.	TAX.CERT.	HIST. SURV.	HIST.RES.	PROJ.REVW.							
YR-C	1888	1920	1897	1900	1915	1898	2001	# 0	1914	1906	1906	1900	1894	1900	1900	1894	1883	1887	1910	1915	1886	1908	1919	1900	1912	1895	1945		1925		1833	1)			0	1851	c	1854	1	0	0	0	0	1914		0	1930		1912	
KAMBIN LI OWN	Д	D	D	Þ	D	Þ :	o	э д	, D	D	Д	D	D	Þ	D :)	o =) =) <u> </u>	ם	n	n	D	Þ	D	D	O ₁		ሲ	C/,	o co	o =) Д			D	Д	:	5 Д		Þ	Þ	Þ	D	Д		í	7 4		Д	
Data File for SACE CITY, NAME	SACRAMENTO	SACRAMENTO	SACRAMENTO	SACRAMENTO	SACRAMENTO	SACRAMENTO	SACRAMENTO	SACKAMENIO	SACRAMENTO	SACRAMENTO	SACRAMENTO	SACRAMENTO	SACRAMENTO	SACRAMENTO	SACRAMENTO	SACRAMENTO	SACKAMENIO	SACRAMENTO		SACRAMENTO	CACRAMENTO	SACRAMENTO	SACRAMENTO	SACRAMENTO			SACRAMENTO	SACRAMENTO	CHINETALE	SACRAMENTO		SACRAMENTO	SACRAMENTO	SACRAMENTO	SACRAMENTO	SACRAMENTO		Omittee # 00 # 0	SACKAMENTO		SACRAMENTO										
Properties in the Historic Property NAMES	I STREET MARKET, CLAUSS & KRAUS, I							מחוותהאחת את א תמזורהא תחים דתם	CKISLEK MANOK AFAKIMENIS		J.H. HOGAN - GROCER, MOTO'S MARKET																			OVERTON BITTIDING	CONTRICT DOINGERS	BRANNAN BLDG 1				BENNETT'S MASONIC HALL	SACRAMENTO UNION	THE TAXABLE AND THE PARTY OF TH	PIONEER HALL AND BAKERY BLDG		LORDS RESTAURANT	HAINES BLDG	GREGORY BLDG	SAZERAC BUILDING AND BLUE WING SAL	TRAVELERS HOTEL		THEON A COMMA	KAMONA HOIEL		NATIONAL GOLD BANK OF D. O. MILLS	
<pre>AVATION * * * Directory of STREET.ADDRESS</pre>	1700 T ST		Н	2011 I ST	H	н	н :	H 1	2210 I ST	4 F	· H	Н	н	н	н	н	н 1	H 1	٠,	2501 1 SI	4 H		• н	H	H	Н	7104 INDIAN LANE		7114 INDIAN LANE	E G		٦ ١	112 J ST	,		117 J ST		۲	124 J ST)	125 J ST	7	b	131 J ST			H ₂			631 J ST	
OF HISTOLL PRESERVATION -NUMBER PRIMARY-# STREET	048479	048135	048136	048137	048138	048139	048140	048141	073860	040142	048480	048144	048145	048146	048147	048148	048149	048150	048151	048152	048153	048155	048156	048157	048158	048159	100450		100452	090465	073139	048387	048386			048373	048374	0.00	073851		048376	048377	048403	048378	048369		048482	700000000000000000000000000000000000000		048483	

	NRS
	STAT-DAT
Page 55 09-18-06	OG PRG-REFERENCE-NUMBER
OFFICE OF HISTCC PRESERVATION * * * Directory of Properties in the Historic Property Data File for SACRAMENTO County.	PROPERTY-NUMBER PRIMARY-# STREET.ADDRESS NAMES NAMES CITY.NAME OWN YR-C OHP-PROG PRG-REFERENCE-NUMBER STAT-DAT NRS

	BANK, CROCKER NAT	SACRAMENTO	Ω,	1915	HIST.RES. PROJ.REVW.	DOE-34-99-0007-0000 FTA970129A	07/26/99	282
705 J ST		SACRAMENTO			HIST.SURV.	5813-0784-0000 5813-1237-0000	02/06/02	3S 7R
ם ם	YEE DENTAL CARE COLUMBIA HOTEL, MARKET	SACRAMENTO SACRAMENTO		1860	HIST.SURV. HIST.SURV.	5813-1238-0000 5813-1239-0000	02/06/02	ж Ж
ט	OMMERCIAL BUILD	SACRAMENTO	Д.		HIST.SURV.	5813-1242-0000	02/06/02	7R 4
י ט	S LUGGAGE	SACRAMENTO		1860	HIST SURV.	5813-1241-0000	02/06/02	78
TS 0 61/	HELL ROMB TATTOO/ GATEWAY EXPRESS	SACRAMENTO			HIST.SURV.	5813-1243-0000	02/06/02	7R
בי כ	PROFESSIONAL BOO	SACRAMENTO		1885	HIST.SURV.	5813-1244-0000	02/06/02	7 R
ט	EGE/ TRYON BUILDI	SACRAMENTO	Ωı	1860	HIST.SURV.	5813-1245-0000 5813-0785-0000	02/06/02	582
731 J ST	WINDSOR HOTEL / PORTER BUILDING	SACRAMENTO	Д	1885	HIST.SURV.		02/06/02	552
					HIST.RES. PROJ.REVW.	DOE-34-99-0013-0000 FTA970129A	07/26/99	εχ 9
TS T. OOR	MITAU BUILDING	SACRAMENTO	ď	1915	HIST.SURV.	5813-0786-0000		582
ם נ	, DR. CAMPBELL-DENTI	SACRAMENTO		1851	HIST.SURV.	5813-0787-0000		NZ.
ŋ		SACRAMENTO	ф	1927	HIST.SURV.	5813-0788-0000		582
812 J ST	COOLOT COMPANY BUILDING/COMSTOCK B	SACRAMENTO		1859	HIST.RES.	NPS-78000742-0000 5813-0733-0000	09/20/78	1 2
					HIST. SURV.	5813-0789-0000		18
	J. RIPPAN & CO GROCERY, FABIAN	SACRAMENTO		1865	HIST.SURV.	5813-0956-0004		7N
TS D 006	DING	SACRAMENTO	Д	1898	HIST.SURV.	5813-0956-0005	01/01/81	13
					HIST.KES.	NFS-82002237-0000 537 9-34-0001	01/21/82	253
TS T. 406	GOGGINS DRIG STORE. JACK'S LOANS J	SACRAMENTO	Ω	1856	HIST. SURV.	5813-0956-0006	1 1 1 1 1 1 1 1 1 1 1 1 1 1 1 1 1 1 1 1	NZ.
ם נ	P, UNITED COBBLER	SACRAMENTO	Д	1866	HIST.SURV.	5813-0956-0007		7N
ט	CO., JOE'S STYLE SH	SACRAMENTO	Д	1871	HIST.SURV.	5813-0956-0008		3D
ט		SACRAMENTO	Д	1925	HIST.SURV.	5813-0956-0009		3D
	FRED MAYES JEWELERS' CLOCK/ J'S CA	SACRAMENTO	Д	1872	HIST.SURV.	5813-1247-0000	02/06/02	7 7 9
1		Office of the second	ſ	0	HIST.SURV.	5813-0790-0000	00/90/00	582
1012 J ST	LOKENZO PATINO SCHOOL OF LAW	SACRAMENTO	riΩ	1878	HIST STRV	5813 1248 - 0000 5813 - 1249 - 0000	02/08/02	7R 7R
) h	"	SACRAMENTO	, д	1960	HIST. SURV.	5813-1251-0000	02/06/02	7R
ט ט	COPENHAGEN FURNITURE (FORMER)	SACRAMENTO	ıΩı	1880	HIST. SURV.	5813-1250-0000	02/06/02	7R
þ	S / BEAN COFFE	SACRAMENTO	Д	1868	HIST.SURV.	5813-1252-0000	02/06/02	7R
	MARTYR & CURRY STATIONERY	SACRAMENTO	а	1912	HIST.SURV.	5813-1253-0000	02/06/02	7R
ט	A/ COL	SACRAMENTO	Д,	1911	HIST.SURV.	5813-1254-0000	02/06/02	7R
b		SACRAMENTO	വ	1882	HIST.SURV.	5813-1255-0000	02/06/02	582
1131 J ST	SACRAMENTO MASONIC TEMPLE	SACRAMENTO	O.	1918	NAT.REG.	34-0066 MTG 01000488 0000	10/24/00	. S
					HIST. SURV.	5813-0791-0000	10/11/00	3 6
1201 J ST	USC SCHOOL OF MANAGEMENT	SACRAMENTO	Д	1959	HIST.SURV.	5813-1256-0000	02/06/02	7R
ŋ	EMIGH HARDWARE, WENDELL H	SACRAMENTO	Д	1910	HIST.SURV.	5813-0793-0000		7N
	THE GRAND	SACRAMENTO	Д	1922	HIST.SURV.	5813-1257-0000	02/06/02	7 R
1230 J ST	PUBLIC MARKET	SACRAMENTO	ρι	1923	HIST.SURV.	5813-1258-0000	02/06/02	7N1
					PROJ.REVW.	HUD870326E	04/23/87	7
F.3 + 1001	TMITTED TO THE TRANSPORTED TO TH		ſ		HIST.SURV.	5813-0794-0000		S C
ם כ	SCHMID & PARKER PACKING COMPANY. C	SACRAMENTO	riΩ	1891	HIST SURV.	5813-0796-0000		582
, D		SACRAMENTO	, Д,	1909	HIST. SURV.	5813-0797-0000		582
ŋ	W. I. ELLIOIT COMPANY, WINTER VOLV	SACRAMENTO	Д	1922	HIST. SURV.	5813-0798-0000		7.
þ	C. J. PETERS-DRUGS HILL HOTEL	SACRAMENTO	ι Д	1912	HIST SIRV	5813-0800-0000		5.82

E OF HISTC PRESERVATION Y-NUMBER PRIMARY-# STREE	* * * T.ADDRESS	Directory of Properties in the Historic Property NAMES	Historic Property Data File for SACRAMENTO County.	AMENTO COWN YE	County. Page YR-C OHP-PROG F	je 56 09-18-06 PRG-REFERENCE-NUMBER	STAT-DAT NRS	CRIT
048502	1, 409 T. R.T.	KAST BITTING KEST BUILDING	SACRAMENTO	17	1911 HIST.SURV.	5813-0802-0000	582	
048503	ם נ	BLACK PACI	SACRAMENTO	P 19		5813-0803-0000	582	
048160	ט		SACRAMENTO	U 18	1873 HIST.SURV.	5813-0528-0000	. 7R	•
048504	1910 J ST	WESTERN PACIFIC DEPOT, OLD SPAGHET	SACRAMENTO			5813-0804-0000	38	
048161	ŋ		SACRAMENTO	18		-0529-	7R	
048505	ט	SACRAMENTO FIRST UNITED METHODIST	SACRAMENTO	A 1	1925 HIST.SURV.	5813-0805-0000	200 200 200	
048506	ו כו	+ + + + + + + + + + + + + + + + + + + +	SACKAMENTO	7 6		5813-0808-0000	2 C C C	
048507	2123 J ST.	THEO, S. DELT	SACKAMENIO	101		5813-0507-0000 5813-0530-0000	7R	
048162			SACRAMENTO	181		5813-0531-0000	7R	
048164	ם כ		SACRAMENTO	0 18		5813-0532-0000	7R	
048165	ט ט		SACRAMENTO	U 19		5813-0533-0000	7R	
048166	ט			U 18		5813-0534-0000	7R	
048167	2626 J ST		SACRAMENTO	U 18		5813-0535-0000	7R	
048168	2627 J ST					5813-0536-0000	7R	
048508	ט					5813-0808-0000		
090603	ט	CHEVRA KADDISHA, HOME OF PEACE CEM				SHL-0654-0001	04/26/73 7L	
048924	ם ו			T (1926 HIST.SURV.	5813-1054-0000	35	
048925	3427 J ST	SIMMOND PROPERTY, HOBBS PROPERTY meening / Ten pectaence Ivanon House	SACKAMENTO		1924 HIST SURV.	5813-1056-0000	28C	
040970	n a					5813-1057-0000	582	
048928) t	THRUE RESIDENCE, FILLEDIES FINCE ENTE				5813-1058-0000	582	
04840	٠.	Ω		191		5813-1059-0000	N.	
048929) H	REPRONT DEFERENCE CHIRCH FAITH				5813-1060-0000	. K	
048930	י כ	ET DORADO SCHOOT, A WARREN MCCLASK				5813-1061-0000	582	
048932	٦ ١					5813-1062-0000	582	
048933	ק נ		SACRAMENTO	19		5813-1063-0000	582	
048934	, E	Ξ.	SACRAMENTO	P 18		DOE-34-99-0041-0000	07/26/99 6Y	
				1		FTA970129A		
					HIST.SURV.	5813-1064-0000		
123349	8377 JACKSON RD		SACRAMENTO	P 19	1900 HIST.RES.	DOE-34-99-0042-0000		
						FTA970129A		
123350	8385 JACKSON RD		SACRAMENTO	ъ 13	1900 HIST.RES.	DOE-34-99-0043-0000	07/26/99 6Y	
123351	8393 JACKSON RD		SACRAMENTO	Р 18	1895 HIST.RES.	DOE-34-99-0044-0000		
						FTA970129A		
116486	10004 JACKSON RD	CRACKER JACK RANCH	SACRAMENTO	P 19	1911 HIST.RES.	DOE-34-97-0013-0000	04/09/97 6Y	
. 1					PROJ.REVW.	COE970311A	04/09/97 6Y	
089640		FIVE MILE HOUSE - CALIFORNIA OVERL				SHL-0697-0000	6	
0.74076	ZYY JEFFERSON AVE	SHARPE HOUSE	SACRAMENTO	Р 19	1930 HIST.RES.	DOE-34-94-0006-0000	12/21/94 6Y	
094075	321 JEFFERSON AVE	LONG HOUSE	SACRAMENTO	р 19	1950 HIST RES.	DOE-34-02-0011-0000		
						HUD021122C		
					HIST.RES.	DOE-34-94-0005-0000		
					PROJ.REVW.	FHWA941013A	94	
094074	342 JEFFERSON AVE	SACKETT PROPERTY	SACRAMENTO	19	1940 HIST.RES.	DOE-34-94-0004-0000	12/21/94 6Y	
						FHWA941013A	12/21/94 6Y	
2/0460	431 JEFFERSON AVE	GARCIA HOUSE	SACRAMENTO	19	1930 HIST.RES.	DOE-34-94-0002-0000		
094071	446 JEFFERSON AVE	DAVILA HOUSE	SACRAMENTO	19	1930 HIST.RES.	FHWA341013A DOE-34-94-0001-0000	12/21/94 6Y	•
,						FHWA941013A		
094069	450 JEFFERSON AVE	OLSEN HOUSE	SACRAMENTO	19	1940 HIST.RES.	DOE-34-94-0036-0000		
094068	460 JEFFERSON AVE	SAUCEDO PROPERTY	SACRAMENTO	19	PROJ.REVW. 1918 HIST.RES.	FHWA941013A DOE-34-94-0055-0000	12/21/94 6Y	
				i		FHWA941013A	4 4	
094067	470 JEFFERSON AVE	GUTIERREZ HOUSE	SACRAMENTO	19	1941 HIST.RES.	DOE-34-94-0054-0000		

	NRS
	STAT-DAT
Page 57 09-18-06	OG PRG-REFERENCE-NUMBER
ies in the Historic Property Data File for SACRAMENTO County.	
u	MES
* * * Directory of Proper	ADDRESSN
	STREET. ADDRES
OFFICE OF HISTOLL C PRESERVATION	MARY-#

OF HISTCLLC PRESERVATION -NUMBER PRIMARY-# STREET	* * * F.ADDRESS	Directory of Properties in the Historic Property	Historic Property Data File for SACRAMENTO County. Pa	INTO COU IN YR-C	nty. Page ! OHP-PROG I	e 57 09-18-06 PRG-REFERENCE-NUMBER	STAT-DAT N	NRS	CRIT
9900	GOO TEPPEPSON AVE	MINOZ HOUSE	SACRAMENTO	1934	PROJ.REVW.	FHWA941013A DOE-34-94-0053-0000		6Y 6Y	
000400				,	PROJ.REVW.	FHWA941013A	12/21/94 6	6Y 6Y	
094065	501 JEFFERSON AVE	FASE HOUSE	SACRAMENTO	1929		FHWA941013A		6Y	
094064	521 JEFFERSON AVE		SACRAMENTO U	1938	HIST.RES. PROJ.REVW.	DOE-34-94-0051-0000 FHWA941013A		6Y 6Y	
094063	530 JEFFERSON AVE	BEASLEY PROPERTY	SACRAMENTO	1935		DOE-34-94-0050-0000 FHWA941013A	12/21/94 6 12/21/94 6	K9 8X	
094062	531 JEFFERSON AVE	RHINEHART HOUSE	SACRAMENTO	1935		DOE-34-94-0049-0000		6Y 6Y	
.00	AVA NOSGRAGAT. 072	SANCHEZ HOUSE	SACRAMENTO	1940	PROJ.REVW.	FHWA941013A DOE-34-94-0048-0000		45 6¥	
034001	OFF FERNOON					FHWA941013A	12/21/94 6	6Y 6V	
094060	561 JEFFERSON AVE		SACRAMENTO	1930		DOE-34-34-004/-0000 FHWA941013A		6Y	
140838	801 JESSE AVE	LATTICE TOWER	SACRAMENTO		HIST.RES.	DOE-34-01-0016-0000 FCC011119F	12/14/01 6	6Y 6Y	
048802	JIBBOOM ST	JIBBOOM STREET BRIDGE/ BRIDGE #24C	SACRAMENTO	1931		5813-1175-0000			ų i
0000					HIST.SURV.	5813-0987-0000 FHWA850823A	12/24/85 2 12/24/85 2	2S F	AC AC
048697	JIBBOOM ST	SACRAMENTO RIVER STATION B, OLD P.	SACRAMENTO	1912		5813-1178-0000			ญ
				c	HIST.SURV.	5813-0957-0000 NHT66000219-0054	10/16/66	35 1D	
048425		EMPIRE HOUSE	SACRAMENTO D	1887		5813-0955-9999		3D	
048677	K ST.	SACRAMENTO HISTORIC TROLLEY		1896		5813-1171-0000			ŭ
					NAT.REG.	34-0031		7.7	
048424	126 K ST		SACRAMENTO	0		NHL-66000219-0053		9 8	
048509	×	THE MEN'S WEARHOUSE / PACIFIC STAT	SACRAMENTO	1929	HIST.SURV.	5813-1259-0000 DOE-34-99-0018-0000	02/06/02	7.K 6.Y	
					PROJ. REVW.	FTA970129A		£9	
					HIST.SURV.	5813-0809-0000		582	
123329	704 K ST	NATIONAL DOLLAR STORE / JOE SUN &	SACRAMENTO	1930		5813-1260-0000		7R	
					HIST.RES.	DOE-34-99-0011-0000		6Y	
				,		FTA970129A		6Y 4.	
048510	708 K ST	ANCIL HOFFMAN SALOON / RECORDS & C	SACRAMENTO	1912	2 HIST.SURV.	5813-1261-0000 DOE-34-99-0019-0000	02/06/07	X >	
					PROT REVW.	FTA970129A		Б	
					HIST.SURV.	5813-0810-0000		582	
135674	712 K ST	PLAZA GALERIA	SACRAMENTO	1882		5813-1306-0000		7R	
048511	×	PAUL'S BARGAIN CENTER	SACRAMENTO	1869		DOE-34-99-0020-0000		6Y	
					PROJ.REVW.	FTA970129A 5813-0811-0000	66/97/10	6Y 527	
048512	717 K ST	OCHSNER BUILDING/SUN BUILDING	SACRAMENTO	1904		FCC051220I	01/11/06		AC
	;					DOE-34-99-0025-0000			
					PROJ.REVW.	FTA970129A		282	
	;			,		5813-0812-0000		38	
123337	718 K ST	COMICS & COMIX / STC WATCH & CLOCK	SACRAMENTO	1925		5813-1262-0000		7.K	
					HIST.RES.	DOE-34-99-0021-0000 FTA970129A	07/26/99	6 Y 6 S	
048513	722 K ST	CAPITOL MARBLE WORKS, W. T. GRANT	SACRAMENTO	1872	,	5813-0813-0000		582	
123338	×		SACRAMENTO		HIST.	DOE-34-99-0022-0000		К9	
922201	HO A 900	CTS SIMBNOW SIGONIE / SUBODER REMORE	CHIMEMAGO AO		PROJ.REVW.	FTA970129A	07/26/99	6Y 7D	
143333	4	AUNOR'S WOMEN'S				DOE-34-99-0023-0000		/ F 6Y	
					PROJ.REVW.		07/26/99	¥9	
123341	727 K ST		SACRAMENTO	1921	1 HIST.RES.	DOE-34-99-0026-0000		К9	

	Ü
	NRS
	DAT
	IAT-]
	esi N
	JMBEI
90-	E-N
9-18-	SRENC
0	-REFI
28	PRG-
Page 58 09-18-06	
	- PROC
. Y	OHP.
Count	S-5
OT.V	X
RAME	OWI
SAC	:
for	:
File	NAME
ata	ITY.
in the Historic Property Data File for SACRAMENTO County.	
oper	:
c Pr	:
stori	
His	:
t the	:
es ii	:
erti	:
Prop	NAMES
of	:
tory	:
irec	:
* * * Directory of Properties in	-# STREET.ADDRESSNAMES
*	DRES
*	T.AD
TION	TREE
ERVA	s #
PRES	ARY-
יוידכ	PRIM
USTO	ER
OF H	NUMB
OFFICE OF HISTURIC PRESERVATION *	PROPERTY-NUMBER PRIMARY-# STREET.ADDRESS
OFF	ROPE
	4

E OF HISTOLLC PRESERVATION Y-NUMBER PRIMARY-# STREE	* * * Directory T.ADDRESS	of Properties in the Historic Property NAMES	Data File for SACKA CITY.NAME	>-	county. R-C OHP-PROG	PRG-REFERENCE-NUMBER	STAT-DAT N	NRS CF	CRIT
123340	730 K ST	GENSLER-LEE JEWELRY STORE	SACRAMENTO P	, 1867	PROJ.REVW. HIST.SURV. HIST.RES. PROJ.REVW.	FTA970129A 5813-1264-0000 DOE-34-99-0024-0000 FTA970129A	07/26/99 6 02/06/02 7 07/26/99 6 07/26/99 6	6Y 7R 6Y 6Y	
123342	800 K ST	LEROY'S JEWELRY	SACRAMENTO	, 1873		5813-1265-0000 DOE-34-99-0028-0000		7R 6Y	
048514 123343	801 K ST 804 K ST	CLUNIE HOTLE, CLUNIE HOTEL TOGO'S EATERY	SACRAMENTO P SACRAMENTO P	1880		FTA970129A 5813-0814-0000 5813-1266-0000		6Y 7N 5S2	
123344	×	MOUNTAIN & SURF PRO SHOP	SACRAMENTO	1910		DOE-34-99-0029-0000 FTA9790129A 5813-1267-0000 DOE-34-99-0030-0000		6Y 6Y 7R 6Y	
123345	812 K ST		SACRAMENTO	1871	PROJ.REVW. HIST.SURV. HIST.RES. PROJ.REVW.	FTA970129A 5813-1268-0000 DOE-34-99-0031-0000 FTA970129A		6Y 5S2 6Y 6Y	
123346	816 K ST	DEVON'S JEWELERS	SACRAMENTO	Р 1920	HIST.SURV. HIST.RES. PROJ.REVW.	5813-1269-0000 DOE-34-99-0032-0000 FTA970129A	02/06/02 5 07/26/99 6 07/26/99 6	582 6Y 6Y	
048515	818 K ST	S. H. KRESS & COMPANY, DRESS	SACRAMENTO	1931	HIST.RES. PROJ.REVW.	DOE-34-99-0033-0000 FTA970129A 5813-0815-0000	07/26/99 2 07/26/99 2	282 282 38	
048516	825 K ST	HALE BROTHERS & COMPANY / RIVER CI	SACRAMENTO	P 1881		DOE-34-99-0027-0000 FTA970129A 537.9-34-0065	07/26/99 2 07/26/99 2 01/14/00 2	2.5.2 2.5.2 2.5.2 2.5.2	
048517	830 K ST	MONTGOMERY WARD CO., DEPARTMENT OF	SACRAMENTO	P 1936		5813-0816-0000 DOE-34-99-0034-0000 FTA970129A		3.8 2.82 2.82	
135642 048687	831 K ST 909 K ST	RITE AID / HALE BORTHERS DEPARTMEN SEQUOIA HOTEL	SACRAMENTO E	P 1881 P 1911	HIST.SURV. HIST.SURV. TAX.CERT. HIST.SURV.	5813-0817-0000 5813-1270-0000 537.9-34-0008 5813-0956-0018	02/06/02 3	5S2 3S AC 6X 3D	U
065221	915 K ST 916 K ST	SUBMAY/ BENTO HOUSE ON-TIME FASHIONS / CAPITOL CLOTHIN	SACRAMENTO I	P 1920 P 1880		5813-1271-0000 HUDB70612N 5813-1272-0000	02/06/02 06/24/87 02/06/02	582 6Y 582	
135644 135645 135647	* * * *					5813-1273-0000 5813-1274-0000 5813-1275-0000		7R 7R 6L 61.	
135649 135650 135651 135651	* * * * * *			P 1962 P 1961 P 1890 M 1956		5813-1277-0000 5813-1278-0000 5813-1279-0000 5813-1280-0000		78 78 582 78	
135654 135655 048688 135655	* * * * *					5813-1282-0000 5813-1283-0000 5813-0956-0011 5813-0956-0011			
073593 048667		HOTEL REGIS MOHR & YOERK BUILDING, RANSOHOFFS	SACRAMENTO E	P 1911	1 HIST.RES. HIST.SURV. TAX.CERT. HIST.SURV. 0 TAX.CERT. HIST.SURV.	NPS-82000979-0000 5813-1165-0000 537.9-34-0017 5813-0955-0006 537.9-34-0112 5813-0955-0001	10/29/82 10/29/82 04/19/82 04/01/03	11S C 11S C 2D3 3D 2S3 3D	

of Properties in the Historic Property Data File for SACRAMENTO County. Page 59 09-18-06 NAMES CITY.NAME OWN YR-C OHP-PROG PRG-REFERENCE-NUMBER STAT-DAT NRS		Ü
roperties in the Historic Property Data File for SACRAMENTO County. Pag.		NRS
roperties in the Historic Property Data File for SACRAMENTO County. Pag.		STAT-DAT
roperties in the Historic Property Data File for SACRAMENTO County.	e 59 09-18-06	PRG-REFERENCE-NUMBER
OFFICE OF HISTURIC PRESERVATION * * * Directory PROPERTY-NUMBER PRIMARY-# STREET.ADDRESS	* * * Directory of Properties in the Historic Property Data File for SACRAMENTO County.	NAMES OHP-PROG

E OF HISTONAL PRESERVATION Y-NUMBER PRIMARY-# STREET	* * * L.ADDRESS.	Directory of Properties in the Historic Property	Data File for SACRAMENTO County. CITY.NAME OWN YR-C OH	AMENTO OWN Y	P-PROC	Page 59 09-18-06 3 PRG-REFERENCE-NUMBER	STAT-DAT NE	NRS CH	CRIT
8668	48 X 0011	P G & E HEADONARTERS GREBITUS & S	SACRAMENTO		1912 HIST.SURV.	5813-0955-0002	3D	_	
048669			SACRAMENTO	P 1	1924 HIST.SURV.	5813-0955-0003	31	_	
135657	×	GOVERNOR'S OFFICE ON VOLUNTEERISM	SACRAMENTO		1951 HIST.SURV.	5813-1285-0000	02/06/02 7R		
048540	×	ESQUIRE THEATER	SACRAMENTO	ь о	HIST.SURV.	5813-0841-0000	3D	_	
048518	×	PACIFIC TELEPHONE INLAND DIV. HEAD	SACRAMENTO		1924 HIST.SURV.		NL NL		
048519	1700 K ST	MARSTON MOTOR CO., CAPITOL OLDSMOB	SACRAMENTO	P 1			55	582	
048520	2131 K ST	J. F. GIOVANNETTI-GROCERIES, IMPUL	SACRAMENTO				55	582	
048169	2228 K ST		SACRAMENTO		1907 HIST.SURV.		7R		
048170			SACRAMENTO		1907 HIST.SURV.		7R		
048171	×		SACRAMENTO		1890 HIST.SURV.		7R	-1	
048521	×	GEORGIA SMITH-FRUIT & CONFECTIONAR	SACRAMENTO				582	22	
048172	×		SACRAMENTO	U 1					
073054	×	STATE INDIAN MUSEUM	SACRAMENTO		1940 ST.HS.LDMK			. ;	
						SHL-0991-0000		,	t
048522	2719 K ST	EASTERN STAR HALL	SACRAMENTO	Ъ	1925 HIST.RES.	NPS-92001757-0000	01/0//93 1S	ט נ א א	ט נ
					HICT CITEV	5813-0822			ט נ
					HIST RES.	SPHI-SAC-015			
					ST. PT. INT.	34-0018		,	
122352	CIVIE SERVICE		SACRAMENTO	ъ	1900 HIST.RES.	DOE-34-99-0045-0000	07/26/99 6Y		
753335	JOO MIEFEN					FTA970129A		. .	
102252	ALLO KIRER BIAD		SACRAMENTO	P 1	1905 HIST.RES.	DOE-34-99-0046-0000	07/26/99 GY	١.	
163333	OIO NIEFEN					FTA970129A	07/26/99 6Y	٠.	
123354	CIVIN STREET BLAN		SACRAMENTO	Ъ 1	1940 HIST.RES.	DOE-34-99-0047-0000	07/26/99 6Y	٠.	
#CCC9+						FTA970129A		٨.	
096178	9601 KIEFER BLVD	SACRAMENTO COUNTY-JUVENILE HALL/IN	SACRAMENTO		1986 HIST.RES.	DSA-34-SPS-3147	03/16/95 6J	_	
0.000	Ę	עפמייי	CHNEMENTO	C.	VARISTER STRV	5813-0954-0003	01/01/81 1D	0	
0.40000		SIMIE INSECTANT				NPS-73000427-0003			AC
048666	T. S.T.	CALIFORNIA STATE GOV. BLDG COMPLEX	SACRAMENTO		1869 HIST.SURV	5813-0954-9999			
048654		ZK	SACRAMENTO	S		5813-0954-0002		0	
						NPS-73000427-0002) AC	Ų.
090685	L ST	THE COLOMA ROAD SUTTER'S FORT	SACRAMENTO	ഗ	HIST.RES.	SHL-0745-0000			
048448	ч	DODSONS ROOMING HOUSE, GALARZA HOU	SACRAMENTO	Δ,	HIST.SURV	. 5813-0745-0000	7R	~	
048523	715 L ST	PACIFIC STAGE SYSTEMS/ GREYHOUND B	SACRAMENTO		1918 HIST.SURV.	. 5813-1231-0000	02/06/02 38	C	
					HIST. SURV.			7	
135658	ы	HOTEL BERRY	SACRAMENTO	Р 1				582	
048524	809 L ST	FELDUSEN BUILDING AND MARKET	SACRAMENTO		1895 HIST.SURV.		02/06/02 5	582	
							ij	582	
048525	П	V PANIZZI-TAILOR, G W HIPPLE-AUTO,	SACRAMENTO					582	
135660	H		SACRAMENTO		115		02/06/02 7R	~	
048526	ы	GARAGE, SUTTER	SACRAMENTO	ь 0			in .	582	
048527	н	HULBERT & SEYMOUR AUTO REPAIR, BUD	SACRAMENTO					582	
135661	н,		SACRAMENTO					~	
135662	Д.	PARKING GARAGE/ PLANNED PARENTHOOD	SACRAMENTO				02/06/02 7	~	
048670	1121 L ST	SENATOR HOTEL	SACRAMENTO		1923 TAX.CERT.	537.9-34-0009	08/25/81 7K	~	
0							[E -	0	
048528	٦,	FIRESTONE STORE	SACRAMENTO	0			m	38	
048529	1700 L ST		SACRAMENTO	Д			ĬŇ (582	
0.0000000000000000000000000000000000000	٦ ,	9	SACKAMENIO				ň	S	
048331	1800 1 51	A. HARKIS-GROCER H. DIXON-PLUMBER,	SACRAMENTO				Ĭ	32	
0481/3	٦ -	THE POST OF THE PROPERTY OF TH	SACRAMENTO		113		7.	7R	
048332	٦ -	COILE BROIHERS GAS STATION SITE, C	SACRAMENTO				7	~	
048174		MEKCANTILE HOUSE	SACRAMENTO				7	7R	
04017	٦ -	יייייי פיאימיייי	SACRAMENTO	- ·	5		7	X	
048176	4	MADELIAN S INTELL	SACKAMENIO				Λ i	222	
0 1 0 10 10 10 10 10 10 10 10 10 10 10 1	7		SACKAMENTO		1890 HIST.SURV.	. 5813-0544-0000	\$	7R	

	NRS
	STAT-DAT
Page 60 09-18-06	OWN YR-C OHP-PROG PRG-REFERENCE-NUMBER STAT-DAT NRS
ory of Properties in the Historic Propecty Data File for SACRAMENTO County.	AMES CITY.NAME
OFFICE OF HISTUC PRESERVATION * * * Directory o	PROPERTY-NUMBER PRIMARY-# STREET.ADDRESS

<pre>?TY-NUMBER PRIMARY-# STREE'</pre>	# STREET.ADDRESS	NAMES	CITY.NAME OWN YR-C OH	OWN	.R-C 0	OHP-PROG	PRG-REFERENCE-NUMBER	STAT-DAT	NRS	CRIT
271010	3136 I. ST		SACRAMENTO		1897 H.	HIST.SURV.	5813-0545-0000		7R	
048178	4		SACRAMENTO	U		HIST.SURV.	m		7R	
077010	1		SACRAMENTO			HIST.SURV.	5813-0547-0000		7R	
048180	1 -		SACRAMENTO			HIST.SURV.	5813-0548-0000		7R	
048534	۱ -	F. A. LAFFERTY-AUTO LIVERY	SACRAMENTO			HIST.SURV.	5813-0834-0000		NZ	
048381	1		SACRAMENTO	U J		HIST.SURV.	5813-0549-0000		7R	
048182	Н		SACRAMENTO			HIST.SURV.	5813-0550-0000		7R	
048183	П		SACRAMENTO	U I		HIST.SURV.	5813-0551-0000	,	7R	
048184	Н	WASHBURN HOUSE	SACRAMENTO		1905 T	TAX. (NPS)	039784CA	08/31/84	X	
						HIST.SURV.	5813-0552-0000		7R	
048535	2324 L ST	SACRAMENTO FIRST BAPTIST CHURCH	SACRAMENTO			HIST.SURV.	5813-0835-0000			
048185	н		SACRAMENTO	p :		HIST.SURV.	5813-0553-0000		۲ / ۲ ت	
048186	ы		SACRAMENTO			HIST.SURV.	5813-U554-U00U		4 7	
048187	П		SACRAMENTO			HIST.SUKV.	3813-0333-0000		0,00	
048188	П		SACRAMENTO			HIST. SURV.	5813-U556-U0UU		7 7 7	
048189	ы		SACRAMENTO			HIST SURV.	5813-0557-0000		7 7	
048190	ы		SACRAMENTO		7	HIST.SUKV.	5813-0558-0000		4 4	
048536	Н	O	SACRAMENTO	Δ, (HIST.SUKV.	5813-U836-U0UU	77/11/01	200	
048537	2701 L ST	SUTTER'S FORT; NEW HELVETIA	SACRAMENTO		1839 H	HISI KES.	NF3-68000ZI-0000	10/15/66) t	
					d E	HIST STEEL	5813-0837-0000 F813-0736-0000	01/01/00		
					ri 1:	HISI SUKV.	S813-0/38-0000	11/01/54		
	;		רייואים אי א פרי, אי מי. הייואים אי א פרי, אי מי.	D.	1951 H	HIST RES	DOE-34-03-0000	08/20/03	¥9	
147878	515 LA SIERRA DR		SACKATENTO			PROJ. REVW.	FCC030715C	08/20/03	К9	
			CACRAMENTO		1942 P	PROJ. REVW.	HUD050413C	04/21/04		
153124	809 LAMPASAS AVE		SACRAMENTO	. Δ.		HIST.RES.	DOE-34-96-0044~0000	01/28/96	λ9	
1 1 2 0 0 1						PROJ.REVW.	FTA930422A	01/28/96	49	
100216	1929 LARKIN WY		SACRAMENTO	Д	1928 H	HIST.RES.	DOE-34-96-0043-0000	01/28/96	Χ9	
						PROJ.REVW.	FTA930422A	01/28/96		
100218	1930 LARKIN WY		SACRAMENTO	Д	1915 H	HIST.RES.	DOE-34-96-0045-0000	01/28/96		
						PROJ. REVW.	FTA930422A	01/28/96		
138694	1115 LAS PALMAS AVE		SACRAMENTO	Δ,	1925 H	HIST.RES. PROJ.REVW.	DOE-34-03-0003-0000 HUD030324I	04/04/03	д 9	
079727			SACRAMENTO		1932 P	PROJ.REVW.	HUD921028C	12/03/92		
067015	អ្ន		SACRAMENTO			PROJ.REVW.	HUD891122C	12/26/89		
048192	Σ		SACRAMENTO			HIST.SURV.	5813-0560-0000		7R	
048204	Σ		SACRAMENTO			HIST.SURV.	5813-0572-0000		7R	
048209	Σ		SACRAMENTO			HIST.SURV.	5813-0577-0000		7R	
048213			SACRAMENTO	n		HIST.SURV.	5813-0581-0000			
100264	2035 MARKHAM WY		SACRAMENTO	Д	1910 H	HIST.RES.	DOE-34-96-0075-0000	01/28/96		
0						PROJ.REVW.	FTA930422A	01/28/96		
100268	2038 MARKHAM WY		SACRAMENTO	Δ,	1910 H	HIST.RES.	DOE-34-96-0077-0000	01/28/96		
				:	£4 f	PROJ.REVW.	FTA930422A	01/28/96		
0.000	2276 MAKKHAM WY		SACRAMENTO			PROJ.REVW.	HUD890914C	10/12/89		
048807	MARSHALL AVE	BUILDING #420 / ELECTRONIC MAINENA	SACRAMENTO	Er I		HIST. SURV.	5813-0989-0004		Z.	
048818		200, KAIL	SACRAMENIO		ו אלטי	HIST SURV.	5813-0989-0014		2 2	
048816	MARSHALL AVI	200, GENE	SACRAMENIO			ISI.SUKV.	5813-0989-0015		2 2	
100341		204, SIUR	SACKAMENTO		1746 H	HIST.SURV.	5813-0989-0013	000		
1 1 1 1 1 1 1 1 1 1 1 1 1 1 1 1 1 1 1 1	THE STATE OF THE S		SACKAMENIO			HISI.KES.	DOE-34-96-0139-0000	01/28/96		
079780	4309 MARYSVILLE BLVD		SACRAMENTO			PROJ. REVW.	F187304228 HID921210F	12/31/92		
116482	MAYHEW RD		SACRAMENTO	Д	1915 H	HIST.RES.	DOE-34-97-0009-0000	04/09/97		
						PROJ.REVW.	COE970311A	04/09/97		
116481	6210 MAYHEW RD		SACRAMENTO	Д	1947 H	HIST.RES.	DOE-34-97-0008-0000	04/09/97	Х 9	

	ST
Page 61 09-18-06	PRG-REFERENCE-NUMBER
y Data File for SACRAMENTO County. Page	. NAMES CITY.NAME OWN YR-C OHP-PROG PRG-REFERENCE-NUMBER ST
${ m y}$ of Properties in the Historic Property Data File for SACRAMENTO County.	NAMES
* * * Directo	T. ADDRESS
OFFICE OF HISTORIC PRESERVATION	PROPERTY-NUMBER PRIMARY-# STREET.ADDRESS.

Y-NUMBER PRIMARY-# STREE	r. ADDRESS.	Directory of Properties in the Historic Property	CITY.NAME	OWN YR-C	ounty. Fage -C OHP-PROG F	Je 61 09-18-09 PRG-REFERENCE-NUMBER	STAT-DAT · N	·NRS	CRIT
						COE970311A		K9	
116483	6211 MAYHEW RD		SACRAMENTO	Р 1920	20 HIST.RES. PROJ.REVW.	DOE-34-97-0010-0000 COE970311A	04/09/97 6 04/09/97 6	6Y.	
۶170413	3919 MC KINLEY BLVD	THEODORE JUDAH SCHOOL UNIT #3	SACRAMENTO	-	948 HIST.RES.	NPS-97000810-0003	24		()
110412	MC KINLEY					NPS-97000810-0002			t) (
110411	MC KINLEY	JUDAH		D 1937		NPS-97000810-0001	07/25/97 1		·) τ
103122	3919 MC KINLEY BLVD	THEODORE JUDAH SCHOOL	SACRAMENTO	1938	38 HIST KES.	34-0050	. 6	13	ט נ
	MIDWAY AIR	BITT.DING 353 FIRE STATION	SACRAMENTO	3 1946		5813-0989-0020	7	N/	
048823	MIDWAY AVE	351, ENGIN		F 1946		5813-0989-0019	7	N/	
048821	MIDWAY AVE	348, MOTOR REPO S		7 1953		5813-0989-0018		N.	
048826	MIDWAY AVE	#222		<u>г</u> ч 1		5813-0989-0023	` [2 2	
048834	MIDWAY AVE	352,		F 1946	46 HIST.SURV.	5813-0989-0031 5813-0889-0017	. [-	Z Z	
048820	MINDANAO WY					3013-0989-0017 5813-0989-0000		NZ	
048805	MINDANAO W	300,	SACKAMENTO	r 1647		NPS-0600143-9999	03/22/06 1		BC
048935	2761 MONTGOMERY WY	CARLY, U. C., HOUSE / DELINCH RESI				34-0090		3S I	BC
					HIST. SURV.	5813-1065-0000		582	
161101	WW WARMORTHOM 1970	CARLY. J. C., GARAGE	SACRAMENTO	P 19	1922 HIST.RES.	NPS-06000143-0001	03/22/06 1		ВС
12111	MONTGOMERY	PIONEER BAKING COMPANY, RAINBO BAK			21 HIST. SURV.	5813-1066-0000		582	
155146	MORSE AVE		SACRAMENTO			FCC0507191	08/15/05 6		
049033		BAKLER RESIDENCE, STEWART/LANDGRAF	SACRAMENTO			5813-1160-0000	u 1 (01	,
135511	311 N 12TH ST	ACME CABINET SHOP		P 19		5813-1180-0000	71 1		י כ
049031	N 16TH	SACRAMENTO PIPE WORKS	SACRAMENTO		1923 HIST.SURV.	5813-1197-0000	1		ני
						5813-1158-0000	1		Ţ
135521	121 N 16TH ST	BLUE DIAMOND WAREHOUSE		P 19		5813-1198-0000			، ر
049032	200 N 16TH ST	SACRAMENTO PRODUCE TERMINAL BUILDI	SACRAMENTO		1926 HIST.SURV.	5813-1199-0000	., .	582	ט
1	,				1027 TICT CIDY	5813-1200-0000	, .		۲
049034	217 N 16TH ST	RUSSELL BROTHERS, MCDONALD'S FOOD	SACKAMENTO	74 14		5813-1161-0000	,)
, r	TS HT31 N 166	SHERES TOOM / OUT THERE	CHNHMERDER	р 19	1925 HIST. SURV.	5813-1201-0000	.,		U
13552	HL91 N	WESTERN RODY COMPANY				5813-1202-0000			ט
049035		MACK TRUCK INTERNATIONAL CORPORATI		P 19		5813-1181-0000	2,		Ü
					HIST.SURV.	5813-1162-0000	2,	582	
135512	500 N 16TH ST	WESTERN MACHINERY COMPANY	SACRAMENTO	P 193	35 HIST.SURV.	5813-1182-0000	,	582	บ
135513	z	INERNATIONAL HARVERSTER COMPANY SA	SACRAMENTO	P 19	1939 HIST.SURV.	5813-1183-0000		582	ر د
135524	17TH	CAPITAL MACHINE & WELDING WORKS	SACRAMENTO		HIST.	5813-1203-0000		582	บ
135510	424 N 7TH ST	BERCUT-RICHARDS CANNERY/ LODI MISS	SACRAMENTO			5813-1179-0000		582	
135518	1600 N A ST	DEL MONTE/ CALPACK CANNERY-BLUE DI	SACRAMENTO		1935 HIST.SURV.	5813-1188-0000		582	
135519		WAREHOUSE/ DEL MONTE CANNERY-BLUE	SACRAMENTO	P 19		5813-1189-0000	-	582	
049026	731 N B ST	SACRAMENTO CITY INCINERATOR	SACRAMENTO		1924 HIST.SURV.		•	7N1	บ
,	:					5813-1153-0000		582	ζ
135514	1341 N C ST	FIRE STATION #14	SACRAMENTO	Σ P	1948 HISI SURV.	5813-1190-0000		707	ی ر
043021	נ ב	BOLLDING, FOLDI				1013 1114 COOO		1 0)
049028	1501 N C ST	TRIANGLE PRODUCE COMPANY, ALL TEMP	SACRAMENTO	P 15	1926 HIST.SURV.	5813-1192-0000		582	ט
	;				HIST.	5813-1155-0000		582	
049029	1515 N C ST	JAPAN FOOD CORP. / TRIANGLE PRODUC	SACRAMENTO	P 19	1929 HIST. SURV.	5813-1194-0000	-,	582	Ü
					HIST.	5813-1156-0000		582	
049030	1527 N C ST	ACME BEVERAGE COMPANY, PACIFIC FLO	SACRAMENTO	P 19	1939 HIST.SURV.	5813-1195-0000		582	U
135520	1610 N C ST	CARDINAL SCALE COMPANY	CACRAMENTO		1941 HIST SHRV	5813-1196-0000		200	ر
137744	z	WESTERN POWER ADMINISTRATION TOWER	SACRAMENTO	, <u>C</u> ,	HIST.	DOE-34-02-0022-0000	11/06/02	6Y)
					PROJ.REVW.	WAPA021102A		Κ9	
048214	800 N ST	STANFORD-LATHROP HOUSE; STANFORD H	SACRAMENTO	s 18	1857 HIST.RES.	NHL-71000178-0000		13	ABC
					HIST.SURV.	5813-0960-0003	06/01/82	S S	

	N N
1	STAT-DAT
Page 62 09-18-06	ROG PRG-REFERENCE-NUMBER
OFFICE OF HISTO PRESERVATION * * * Directory of Properties in the Historic Prop. Ty Data File for SACRAMENTO County.	PROPERTY-NUMBER PRIMARY-# STREET.ADDRESSNAMESNAMESCITY.NAMEOWN YR-C OHP-PROG. PRG-REFERENCE-NUMBER STAT-DAT NKS

OF HISTC PRESERVATION INMBER PRIMARY-# STREE	* * * T.ADDRESS	Directory of Properties in the Historic Prop	Historic Propulty Data File for SACRAMENTO County. Pa	ENTO C	ounty. Page .C OHP-PROG F	e 62 09-18-06 PRG-REFERENCE-NUMBER	STAT-DAT N	NRS CI	CRIT
					HIST.SURV.	5813-0582-0000	02/05/76 3		ţ
					HIST.RES. HIST.RES.	NPS-71000178-0000 SHL-0614-0000		1S AU 7L	ABC
048658	1020 N ST	BUSINESS & PROFESSIONAL BUILDING,	SACRAMENTO	1939		f		1CS	
					CAL.REG.	34-0059	01/12/00 1	ICS 3D	
	;	פידותם איים גם גיים ז	SACRAMENTO			5813-1206-0000	02/06/02 3	3S C	
135527	1120 N ST		SACRAMENTO	1937		S		1CS	
	;				CAL. REG.	34-0058		105 3D	
	:	MOMON TENTE SITTING STATEMENT	SACRAMENTO	193	36 HIST.RES.	CR CR		1CS	
048660	1220 N ST					34-0060	10/14/99 1	1CS	
					HIST.SURV.	5813-0954-0008	3	3D 7N	
048215	1228 N ST	THE THAYER APARTMENTS	SACRAMENTO	1914		5813-0583-0000		7.R	
,	Ho N Occi	PARK PLACE SENIOR RESIDENCE				FCC051208N			
048548	: z	INSTER PRESBY	SACRAMENTO		1927 HIST.RES.	NPS-03000425-0000		18 0	
0					NAT. REG.	34-0085	08/09/02		
						5813-0849-0000	7 20/30/20	2 7 7 7	
135547	1316 N ST					5813-1228-0000		N	
135541	z		SACRAMENTO		1952 HIST.SURV.	5813-1217-0000		NZ	
048699	1400 N ST	THE DEAN APARTMENTS	SACKAMENIO			5813-0959-0000		38	
			ס אמשאיים איי	1.9	1950 HIST. SURV.	5813-1227-0000	02/06/02 7	7N	
135546	z	CAPITOL GARDENS				5813-1215-0000		7N	
135536	15 N 221					5813-1214-0000	02/06/02 7	7N	
135535	3	DAS LICHOR SCHOOL SANCHT		0	HIST. SURV.	5813-0850-0000	ш,	582	
135537	2 2			S 19	1950 HIST.SURV.	5813-1218-0000	02/06/02	7N	
048216	z				1885 HIST.SURV.	5813-0584-0000		7R	
048217	z		SACRAMENTO		1880 HIST.SURV.	5813-0585-0000		7R	
048218	1704 N ST				HIST.	5813-0586-0000		7R	
048219	1712 N ST					5813-0587-0000		7R	
048220	z					5813-0588-0000		7.R	
048221	Z					5813-0589-0000		χ i	
048222	z				HIST.	5813-0590-0000	•	x t	
048223	z					5813-0591-0000		۲ t	
048224	z			2 :	1878 HIST.SURV.	5813-U592-U00U		۲ / ۲ ۲ / ۲	
048225	z :					5813-0593-0000		4 4	
048226	z :		SACKAMENIO			5813-0334-0000		4 6	
048227	z 2						•	4 4	
04020	TS N TSCT					5813-0597-0000		7.R	
048230	2 2					5813-0598-0000		7.R	
048231	; z					5813-0599-0000		7R	
048232	z				HIST.	5813-0600-0000	•	7R	
048233	z		SACRAMENTO		1894 HIST.SURV.	5813-0601-0000	•	7R	
048234	z		SACRAMENTO	U . 18	1897 HIST.SURV.	5813-0602-0000	•	7R	
048235	2126 N ST		SACRAMENTO	U 15	913 HIST.SURV.	5813-0603-0000	•	7R	
048236	2130 N ST				HIST.	5813-0604-0000	•	7.R	
048237	z					5813-0605-0000	•	7R	
048238	z					5813-0606-0000	•	7R	
048239	Z					5813-0607-0000		7R 	
048240	z :					5813-0608-0000		H. f	
048241	z :					5813-0609-0000	•	7R 11.	
048242	2217 N ST		SACRAMENTO	13	1900 HIST.SURV.	5813-0610-0000	•	7.R	
040245	4					0000-1100-6196		4	

	STAT-DAT
Page 63 09-18-06	G PRG-REFERENCE-NUMBER
operties in the Historic Property Data File for SACRAMENTO County.	MESCITY.NAMEOWN YR-C OHP-PROG PRG-REFERENCE-NUMBER STAT-DAT
the Historic Property Data F	CITY.N
* * * Directory of Properties ir	AN
	T. ADDRESS.
OFFICE OF HISTORIC PRESERVATION	PROPERTY-NUMBER PRIMARY-# STREET.ADDRESS.

E OF HISTOLL'S PRESERVATION Y-NUMBER PRIMARY-# STREET	SERVATION * * * Directory -# STREET.ADDRESS	ory of Properties in the Historic Property	Data File for SACKA CITY.NAME	\sim	county. R-C OHP-PROG	PRG-REFERENCE-NUMBER	STAT-DAT NRS	CRIT
			II OTNAME OF A	1870	HIST. SURV.	5813-0612-0000	7R	
048244	z				HIST.	5813-0613-0000	7R	
048245	z					5813-0614-0000	7R	
048246	2304 N ST				HIST.	5813-0615-0000	7R	
04824/					0 HIST.SURV.	5813-0616-0000	7R	
048248	; 2		SACRAMENTO U	1890	0 HIST.SURV.	5813-0617-0000	7R	
048550	z	FREMONT ELEMENTARY SCHOOL			HIST.	5813-0851-0000	5.52	
048250	z					5813-0618-0000	7.K	
048251	z					5813-0619-0000	77 77	
048252						5813-0620-0000	77.	
048253	526 N				O HIST.SURV.	5813-0821-0000	7.R	
048254			SACKAMENTO	1001	1000	HIMSE022	03/25/96 6Y	
048255	2531 N ST		SACKAMENTO			5813-0623-0000		
	;		SACRAMENTO	U 1897		5813-0624-0000	7R	
4825	2600 N ST					FHWA040629A		
153415	SEAS IN MINITING WI			P 194	9 HIST.RES.	DOE-34-03-0001-0000		
138088	to carreson one				PROJ.REVW.	HUD030312J		
154162	805 NOGALES ST			P 1953		HUD050509M	05/26/05 6Y	
124864	NORTON V	PROPERTY REHABILITATION	SACRAMENTO	0	HIST.RES.	DOE-34-00-0006-0000		
					PROJ.REVW.	HUD000412A	05/10/00 81	
048257	216 O ST	E B CROCKER ART GALLERY	SACRAMENTO	M IBD3		183-71000173-0000 5813-0625-0000		
					HIST.RES.	SHL-0599-0000		
			OHNHW & AD A D	1881		NPS-76000511-0000		
048258	704 O ST	HEILBRON HOUSE						
0.00	E 300	TITME TIMERAL HOME DEPTARTMENT OF	SACRAMENTO	0	HIST. SURV.	5813-0852-0000	38	
048931) c	ì				5813-0958-0000	7R	
048661) C	STATE PRINTING OFFICE, STATE ARCHI				5813-0954-0009	3D	
048662	0	OFFICE BUILDING,		3 1940	0 HIST.SURV.	5813-0954-0010	3D	
048663	0	DEPARTMENT OF PUBLIC WORKS ANNEX,	SACRAMENTO			5813-0954-0011	3D	
048665	0	MOTOR VEHICLE ANNEX, DEPARTMENT OF	SACRAMENTO	s 1955	5 HIST.SURV.	5813-0954-0013		
135548	0	DON CARLOS APARTMENTS	SACRAMENTO		•	5813-1230-0000		
135542	0		SACRAMENTO	3 1937		5813-1223-0000	02/06/02 7N	
048259	0		SACRAMENTO	J 1886		5813-0627-0000	7R	
048260	0		SACRAMENTO	U 1900	0 HIST.SURV.	5813-0628-0000	7R	
048261	0			U 1895		5813-0629-0000	7R	
048262	0		SACRAMENTO	U 1898	8 HIST.SURV.	5813-0630-0000	7R	
048263	0					5813-0631-0000	7R	
135526	0	ELIDA APARTMENTS		P 1929	9 HIST.SURV.	5813-1205-0000	02/06/02 5S2	U
048264	0		SACRAMENTO	U 1890	0 HIST.SURV.	5813-0632-0000	7R	
048265	0		SACRAMENTO	U 1887	7 HIST.SURV.	5813-0633-0000	7R	
048266	0		SACRAMENTO	U 1887		5813-0634-0000	7R	
048552	2300 O ST	JAMES PHARMACY	SACRAMENTO	P 0	HIST.SURV.	5813-0853-0000	582	
048267	0			U 1908		5813-0635-0000	7R	
048268			SACRAMENTO	U 1894		5813-0636-0000	7R	
048269	2322 O ST		SACRAMENTO	U 1896		5813-0637-0000	7R	
048270	2517 O ST		SACRAMENTO	U 1880	0 HIST.SURV.	5813-0638-0000	7R	
048271	0				5 HIST. SURV.	5813-0639-0000	7R	
048272			SACRAMENTO	U 1888	8 HIST.SURV.	5813-0640-0000	7R	
048553	3001 O ST	ROTAS BROTHERS GROCERIES, CAPITAL		0	HIST.SURV.	5813-0854-0000		
127605			SACRAMENTO		PROJ.REVW.	BUR001918A	03/28/01 7J	
048554	418 P ST	CHOOL SITE	SACRAMENTO		HIST. SURV.	5813-0855-0000	7R	
048664	1025 P ST	FRANCHISE TAX BUILDING, STATE OFFI	SACRAMENTO	S 1927	7 HIST.SURV.	5813-0954-0012	3D	
048273	1330 P ST		SACRAMENTO	U 1898	8 HIST.SURV.	5813-0641-0000	7R	
048555	1531 P ST	JACK LELAND GAS STATION, ECONO CAR	SACRAMENTO	0 s	HIST.SURV.	5813-0856-0000	5S2	

	ER STAT-DAT NRS CRIT
Page 64 09-18-06	ROG PRG-REFERENCE-NUMB
e Historic Property Data File for SACRAMENTO County.	
* * * Directory of Properties in the	NAMES
OFFICE OF HISTChar PRESERVATION *	PROPERTY-NUMBER PRIMARY-# STREET.ADDRESS

	7R	7R	7R	7R	7.R	7R 11	۲ ز	۲ ر ۲	7 / D	7.R	7.8	7.8	582	К9	К9	7R	582	× 5	۲ (۲ E	۲. p	4 6	۲ .	۲ <u>۲</u>	3 5	, 6 Y	, ex	6 Y 6 Y	, A	K9	λ 9	Х9	283	7T	К9	6Y	, ex	, K9	Χ9	6Y	6 Y	, A	6Y	K9	К 9	6Y	6 Y	7.9 7.9	λ9	282
														10/29/87	12/09/87									00/11/10	05/13/80	50/52/50	04/27/89	01/28/96	01/28/96	01/28/96	07/28/04	07/28/04	02/11/86	12/11/85	08/21/00	08/21/00	08/21/00	08/21/00	08/21/00	08/21/00	08/21/00	08/21/00	08/21/00	08/21/00	08/21/00	08/21/00	08/21/00	08/21/00	08/21/00	07/26/99 07/26/99
	5813-0642-0000	5813-0643-0000	5813-0644-0000	5813-0645-0000	5813-0646-0000	5813-0647-0000	5813-0648-0000	5813-0649-0000	5813-0650-0000	5813-0651-0000		5813-0633-0000	5813-0857-0000	HUD871029A	HUD871109W	5813-0655-0000	5813-0858-0000	5813-0656-0000	5813-0657-0000	5813-0658-0000	5813-0659-0000	5813-0660-0000	5813-0661-0000	5813-0662-0000	SHL-0934-0006	HUD050509K	HUD890323D	DOE-34-96-0101-0000 FTB930422B	DOE-34-96-0102-0000	FTA930422A	FHWA040629A	FHWA040629A	537.9-34-0020	SPHI-SAC-009	DOE-34-00-0015-0000	FHWA000731A	DOE-34-00-0016-0000	DOE-34-00-0012-0000	FHWA000731A	DOE-34-00-0017-0000	FHWA000731A	DOE-34-00-0011-0000	DOE-34-00-0013-0000	FHWA000731A	DOE-34-00-0014-0000	FHWA000731A	DOE-34-00-0018-0000 FHWA000731A	DOE-34-00-0019-0000	FHWA000731A	DOE-34-99-0037-0000 FTA970129A
	HIST.SURV.	HIST.SURV.	HIST.SURV.	HIST.SURV.	HIST. SURV.	HIST.SURV.	HIST.SURV.	HIST.SURV.	HIST. SURV.	HIST.SURV.	mich citi	HIST.SURV.	HIST. SURV.	PROJ. REVW.	PROJ.REVW.	HIST.SURV.	HIST.SURV.	HIST.SURV.	HIST.SURV.	HIST.SURV.	HIST. SURV.	HIST. SUKV.	HIST.SURV.	HIST.SURV.	HIST.RES.	PROJ.REVW.	PROJ. REVW.	HIST.RES.	HIST RES.	PROJ.REVW.	PROJ. REVW.	PROJ.REVW.	TAX.CERT.	HIST.RES.	HIST.RES.	PROJ.REVW.	HIST.RES.	HIST.RES.	PROJ.REVW.	HIST.RES.	PROJ. REVW.	HIST.RES.	HIST.RES.	PROJ.REVW.	HIST.RES.	PROJ.REVW.	PRO'T REVW	HIST. RES.	PROJ.REVW.	HIST.RES. PROJ.REVW.
1	1879	1879	1878	1878	1878	1894	1884	1890	1883	1894	1001	1007	200	,		1917	0	1900	1915	1910	1915	1895	1915	1917	1942	1950		1945	1910		1954	1958	1870		1910		1910	1910		1910		1925	1910		1910	0	1910	1910		1908
1	D	n	D	D	n	D	n	Þ	Þ:	o :	> :	>	ο Δ	ı D	n	Þ	ሲ	Þ	Þ	ם	þ ¦	Þ	D :	D I	Þ	Д	Þ	ф	Д	ı	ሲ	Д	Ъ		Д		Д	Δ	ı	д	,	д	Д	ı	Д	í	7,	Д		Ф
	SACRAMENTO	SACKAMENTO	SACKAMENTO	SACKAMENTO	SACRAMENTO	SACRAMENTO	SACRAMENTO	SACRAMENTO	SACRAMENTO	SACRAMENTO	SACRAMENTO	SACRAMENTO	SACRAMENTO	SACRAMENTO	SACRAMENTO	SACRAMENTO	SACRAMENTO	SACRAMENTO	SACRAMENTO	SACRAMENTO		SACRAMENTO	SACRAMENTO	SACRAMENTO		SACRAMENTO		SACRAMENTO	SACRAMENTO		SACRAMENTO		SACRAMENTO	SACRAMENTO		SACRAMENTO	CHINE TO KO	SACRAMENIO	SACRAMENTO		SACRAMENTO									
NAMES													Ordento Dividitile Romenmerio ii o	TEANSITIONAL HOUSTING	TRANSI HOUSING FOR HOMELESS		MODEL MARKET, PACIFIC MARKET						•		SACRAMENTO ASSEMBLY CENTERTEMPOR								CURRAN FARMHOUSE		ELECTRIC TRANSMISSION TOWER #7H		ELECTRIC TRANSMISSION TOWER #71	FIRCTRIC TRANSMISSION TOWER #7E		ELECTRIC TRANSMISSION TOWER #7J		ELECTRIC TRANSMISSION TOWER #7D	ELECTRIC TRANSMISSION TOWER #7F		ELECTRIC TRANSMISSION TOWER #7G			ELECTRIC TRANSMISSION TOWER #7L		BRIGHTON SUBSTATION
PRIMARY-# STREET ADDRESS	1700 P ST	Д	, д	Д	1730 P ST	Д	1806 P ST	1810 P ST	1813 P ST	Ъ	Д	Д	<u>а</u>	2114 P ST	μ Ω	, д,	Д	2507 P ST	2600 P ST	2607 P ST	2608 P ST	2609 P ST	Д	2625 P ST	PALM AVE			2175 PERKINS WY	VW PURACIO		8881 PHOENIX AVE				POWER INN RD		POWER INN RD	CIS NNT SEWOR		POWER INN RD		POWER INN RD	POWER INN RD		POWER INN RD	ng MNT ggwod		POWER INN RD		2901 POWER INN RD
RTY-NUMBER PH	048274	048275	048275	048277	048278	048279	048280	048281	048282	048283	048284	048285	048286	048556	066254	048287	048557	048288	048289	048290	048291	048292	048293	048294	091571	154160	065761	100348	100350		153269	153401	073691		133098		133099	133095		133100		133094	133096		133097	133101	H 1	133102	1	048937

NRS
STAT-DAT
G PRG-REFERENCE-NUMBER
NAMES CITY.NAME OWN YR-C OHP-PROG PRG-REFERENCE-NUMBER STAT-DAT NRS
C. ADDRESS
STREET. ADDRES
PROPERTY-NUMBER PRIMARY-# S

OF HISTCC PRESERVATION .NIMBER PRIMARY-# STREE	* * * T. ADDRESS	Directory of Properties in the Historic Property Data File for SACRAMENTO County. NAMES. OWN YR-C OH	Data File for SACRAN CITY.NAME	MENTO COUR OWN YR-C	P-PROG	Page 65 09-18-06	STAT-DAT	NRS CRIT	
					HIST.SURV.	5813-1067-0000		N/	
133112	3030 POWER INN RD		SACRAMENTO	P 1965		DOE-34-00-0029-0000	08/21/00	64	
,			SACRAMENTO	р 1965	HIST.RES.	FAWAUUU/31A DOE-34-00-0030-0000		6Y	
133113						FHWA000731A		K9	
133114	3150 POWER INN RD		SACRAMENTO	Р 1963	HIST.RES.	DOE-34-00-0031-0000 FHWA000731A	08/21/00	Д Б	
133115	3321 POWER INN RD		SACRAMENTO	Ωı	HIST.RES.	DOE-34-00-0032-0000		6Y	
						FHWA000731A	08/21/00	6Y 6V	
133116	3600 POWER INN RD		SACKAMENTO	r Lyys	PROJ. REVW.	FHWA000731A		6Y	
133117	3800 POWER INN RD		SACRAMENTO	P 1980		DOE-34-00-0034-0000	08/21/00	6Y 6Y	
	קם אואז מפעוסת 1000		SACRAMENTO	Д	HIST.RES.	DOE-34-00-0035-0000		79	
133118	TINIA			,		FHWA000731A	08/21/00	67	
133119	3850 POWER INN RD		SACRAMENTO	р 1979	PROJ. REVW.	DOE-34-00-0036-0000 FHWA000731A		6Y 6Y	
133120	3925 POWER INN RD		SACRAMENTO	P 1980		DOE-34-00-0037-0000	08/21/00	6Y	
					PROJ.REVW.	FHWA000731A 5813-0859-0000		61 5.82	
048558	o i	SACRAMENTO BAG MANUFACTURING COMPA	SACKAMENTO	ממר		5813-0653-0000		7.R	
048295	0					5813-0664-0000		7R	
048296	1226 Q SI 1314 O ST					5813-0665-0000		7R	
048297) C					5813-0666-0000		7R	
048299	O K			U 1887	HIST.SURV.	5813-0667-0000		7R	
048300	0				HIST. SURV.	5813-0668-0000		7R	
048301			SACRAMENTO	U 1893	HIST.SURV.	5813-0669-0000		7R	
048302	α					5813-0670-0000		7R	
135543	1416 Q ST		SACRAMENTO			5813-1224-0000	02/06/02	7N	
048559	Ø	MANUEL ENOS - GROCER, EXPRESSO GRO		ь о		5813-0860-0000		38	
048303	Ø					5813-0671-0000		7R ar	
048304	Ø					5813-0672-0000		7R 	
048305	Ø					5813-0673-0000		7R	
048306	Ø					5813-0674-0000		7R 	
048307	ø					5813-0675-0000		7R	
048308	1526 Q ST			U 1880		5813-0676-0000		7R	
100171	1630 Q ST		SACRAMENTO	D 1910	HIST RES.	DOE-34-96-0001-0000	01/28/96	ρĭ	
048309		TIGMULE GHA	OTHENTO	7191		F1A33442A		7.0	
100173	10 0 0000			1895		DOE-34-96-0142-0000	76/86/10	252	
1	X					FTA951106A		2.52	
					HIST.RES.	DOE-34-96-0003-0000	01/28/96	282	
					PROJ.REVW.	FTA930422A	01/28/96	282	
048310	1814 Q ST		SACRAMENTO	U 1897	7 HIST.SURV.	5813-0678-0000		7R	
048311	ø			U 1890		5813-0679-0000		7R	
048312	Ø					5813-0680-0000		7R	
048560	1910 Q ST	CALIF. EXPERT CLEANERS	SACRAMENTO	P 1910) HIST.RES.	DOE-34-96-0009-0000	01/28/96	V	
					PROJ.REVW.	FTA930422A	01/28/96	К9	
						5813-0861-0000		582	
048313	2307 Q ST			U 1895		5813-0681-0000		7R	
046314	× (5813-0682-0000		7R	
040313	א וכ					5813-0683-0000	•	7R	
048316 049561	2531 Q ST	כם איתדגים ומינודים				5813-0684-0000		7R	
048562	ם וכ	DAIKI CO.			HIST.SURV.	5813-0862-0000		Z .	
048563	ረ ው	GREAT MESIEKN FOWER CO. FOWERHOUSE	SACKAMENTO	0 0	HIST.SURV.	5813-0863-0000		582	
	:))))))		700	

	NRS
	STAT-DAT
Page 66 09-18-06	OG PRG-REFERENCE-NUMBER
* * * Directory of Propert:	‡ STREET.ADDRESS NAMES CITY.NAME OWN YR-C OHP-PROG PRG-REFERENCE-NUMBER STAT-DAT NRS
OFFICE OF HISTC PRESERVATION	PROPERTY-NUMBER PRIMARY-# STREET.ADDRESS.

E OF HISTCC PRESERVATION Y-NUMBER PRIMARY-# STREET	* * * r.ADDRESS.	Directory of Properties in the Historic Property NAMES	Data File for SACRAMENTO County. CITY.NAME OWN YR-C OH	AMENTO	Count YR-C	:y. Page OHP-PROG F	e 66 09-18-06 PRG-REFERENCE-NUMBER	STAT-DAT	NRS CRIT	II
						Man Horn	0000 3700 1103	-	222	
048564	æ		SACRAMENTO	י יב	o (HIST.SUKV.	3813-0863-0000	, ,	4 5 7 7 7	
048565	1409 R ST	PERFECTION BREAD CO., PETTINOTO'S	SACRAMENTO		2	HIST.SUKV.			200	
116246	1801 R ST	1801-1825 R STREET	SACRAMENTO	[II		HIST.RES.	DOE-34-98-0009-0000	06/23/98	ı o c	
						PROJ. KEVW.	USPSYBUBULE		1 5	
089521	RICHARDS BLVD	AGE SITE	SACRAMENTO			HIST.RES.	SHL-0900-0000			
135515	RICHARDS	ZELLERBACH PAPER COMPANY BUILDING	SACRAMENTO	ب ت	1949	HIST.SURV.	5813-1183-0000		ט נ ממ	
135516		BASLER PROPERTY	SACRAMENTO		1946	HIST.SUKV.	5813-1186-0000			
087647	8325 RIVER RD	GEORGE HACK HOUSE	SACRAMENTO		1879	HIST. KES. ST. PT. INT.	SFH1-SAC-018 34-0032	08/23/94	71.	
			OTIVEDARGO	Д		מזמ הסדמ	DOE-34-04-0001-0000		A9	
146908	2633 RIVERSIDE BLVD	RIVERSIDE CLUBHOUSE	SACKAMENIO	4		DROLL REVW	FCC040120E	01/20/04	K9	
		Mig I DINOS W	CACRAMENTO		1908	HIST. SURV.	5813-1068-9999		7N	
048938	RIVERSIDE	MASONIC LAWN SACBAMENTO TOOR CRMETERY / OLD FEI.	SACRAMENTO	ι Д	1905	HIST.SURV.	5813-1069-9999		7N	
048939	RIVERSIDE	/ TVBIBLEY	SACRAMENTO		1937	HIST.SURV.	5813-1070-0000		38	
048940	RIVERSIDE	SIAKKS KESILDENCE	CACRAMENTO		1916	HIST SIRV.	5813-1071-0000		38	
048941	RIVERSIDE	WOODKUFF KESIDENCE, MANNING KESIDE	SACIONALIO		1922	HIST SIRV.	5813-1072-0000		582	
048942	6115 RIVERSIDE BLVD	PIMENIAL HOME, GARWOOD RESIDENCE	SACIONATION		1956	PROT REVW.	FHWA040629A	07/28/04	K9	
153403	×		SACISATION		000	HIST SIRV	5813-0685-0000		7R	
048317	S		SACKAMENTO		100	HIST SIEV	5813-0686-0000		7R	
048318	S		SACRAMENTO		1011	HIST.SORV.	5813-0600 0600 5813-0687-0000		7R	
048319	ß		SACRAMENTO		1717	HIST. SONV.	F813 : 0688 - 0000		7.R	
048320	တ		SACRAMENTO)	1713	HISL SURV.	3813+0888-0000		527	
048566	723 S ST	PACIFIC GAS & ELECTRIC OFFICES, J.	SACRAMENTO	<u> </u>	o (HIST.SUKV.	5813-0867-0000		707	
048567	Ø	HOLY ANGEL CATHEDRAL SCHOOL, ADVOC	SACRAMENTO	<u>Δ</u> , ι	0	HIST.SURV.	5813-0868-0000		13.5	
048568	1201 S ST	ST ELIZABETH'S CHURCH	SACRAMENTO	Δ,	1909	HIST. RES.	SPH1-SAC-006	03/02/83	ם נ	
						HIST.SURV.	0000-6980-8185		0 0	
048569	1730 S ST	MOKO'S	SACRAMENTO	Д.	0	HIST.SURV.			552	
100181			SACRAMENTO	O,	1925	HIST.RES.	DOE-34-96-0011-0000	01/28/96	, , ,	
			Omense and a	í	,	FKOJ.KEVW.	F1A330422A		101	
100182	1915 S ST		SACKAMENTO	,,	1761	HIST.KES.	DOE-34-76-0012-0000		10	
			OHARLES E CO E O	;	0	PROJ.KEVW.	F1A930422A		10	
048321	ß		SACKAMENTO) ;	1880	HIST SURV.	5813-0689-0000		¥ ?	
065308	ß	RESIDENCE	SACRAMENTO	o ;		PROJ.KEVW.	HUD8/0/30C	08/25/87	10	
048322	S ST		SACRAMENTO	D I	1907	HIST. SURV.	5813-0690-0000		보 ;	
162069	SAN CARLOS		SACRAMENTO	Δ,	1950	PROJ.REVW.	HUD060414G	04/18/06		
048943	SAN CARLOS	呂	SACRAMENTO	Д	1910	HIST.SURV.	5813-1073-0000		582	
048944		WEIKAL RESIDENCE, DUNHAM PROPERTY	SACRAMENTO	Д	1913	HIST.SURV.	5813-1074-0000		5S2	
084027			SACRAMENTO	ር ነ	1925	PROJ.REVW.	HUD9307301	08/30/93		
067127			SACRAMENTO	Þ		PROJ.REVW.	HUD900215N	02/23/90	ξ	
065134			SACRAMENTO	Þ		PROJ.REVW.	HUD870406H	04/09/87	eY	
065288	CLAR		SACRAMENTO	Þ	,	PROJ.REVW.	HUD870715A	08/10/87	6Y	
048812	CRUZ	#682 /	SACRAMENTO	Įri į	1965	HIST.SURV.	5813-0989-0009		Z :	
048811	CRUZ	#650 / E	SACRAMENTO	[14	1957	HIST.SURV.	5813-0989-0008		Z i	
048810	SANTA CRUZ	BUILDING #601 / SKILL DEVELOPMENT	SACRAMENTO	Ŀı	1963	HIST.SURV.	5813-0989-0007		N.	
079726	SANTA CRUZ		SACRAMENTO	Þ	1922	PROJ.REVW.	HUD921028A	12/03/92	Κ9	
068079	SANTA CRUZ		SACRAMENTO	D		PROJ.REVW.	HUD890718A	08/10/89	ΕΣ	
048945	SANTA	HOLIZ PROPERTY, TOPPING PROPERY	SACRAMENTO	Д	1937	HIST.SURV.	5813-1075-0000		582	
121327	2624 SELMA ST		SACRAMENTO	Д		HIST.RES.	DOE-34-99-0003-0000	06/18/99	К9	
						PROJ.REVW.	HUD990510S	06/18/99	4	
156843	160 SILVER EAGLE RD		SACRAMENTO	д	1939	PROJ.REVW.	HUD051123F	12/02/05	6 Y	
100223	1925 SLOAT WY		SACRAMENTO	Д	1916	HIST.RES.	DOE-34-96-0050-0000	01/28/96	6Y	
100005	VW TAC 12 3001		CHNEWAGO	¢	0.00	PROJ.REVW.	FTA930422A	01/28/96	6Y	
577001	1720 SECAL WI		SACKAMENIO	71	1718	PRO REVW	DOE-34-96-0052-0000 FT89304228	01/28/96	z ż	
066791	2924 SOLEDAD WY		SACRAMENTO	D		PROJ. REVW.	F1A330422A HUD880708H	08/03/20	6Y	

	£
	NRS
	STAT-DAT
Page 67 09-18-06	PRG-REFERENCE-NUMBER
* Directory of Properties in the Historic Propulty Data File for SACRAMENTO County. Page	ADDRESS NAMES CITY.NAME CITY.NAME OWN YR-C OHP-PROG PRG-REFERENCE-NUMBER STAT-DAT NRS CR
* * * Di	. ADDRESS
OFFICE OF HISTCLL PRESERVATION	PROPERTY-NUMBER PRIMARY-# STREET.ADDRESS

OF HISTCC PRESERVATION - NUMBER PRIMARY-# STREE	* * * T.ADDRESS.	Directory of Properties in the Historic Prop. ty Data File NAMES	for SACR	MENTO COUR OWN YR-C	P-PROG	Page 67 09-18-06 PRG-REFERENCE-NUMBER	STAT-DAT	NRS	CRIT
									7
095870	SORENTO RD	HUDSON-CIPPA-WOLF RANCH				COESUO711G	CE/9T/CD	707	ر ¥
048449	SR 160	BRIDGE #24-1L		S 1915		5813-0/46-0000		4 ;	
048450	SR 160	BRIDGE #24-24	SACRAMENTO			5813-0747-0000		N.	
048953	CIVID BLVD		SACRAMENTO		2 HIST.SURV.	5813-1083-0000		582	
0.18.5		LIBRY MCNEIL/LIBBY FRUIT AND VEGET	SACRAMENTO	1912	2 TAX.CERT.	537.9-34-0014	08/11/87	7K	
N 1 0 0 0 0 0 0 0 0 0 0 0 0 0 0 0 0 0 0					HIST.RES.	NPS-82002235-0000	03/02/82	18	
					HIST.SURV.	5813-0953-0000	01/01/82	18	
048946	2200 STOCKTON BLVD	COCA COLA BOTTLING PLANT, COCO COL	SACRAMENTO	П		5813-1076-0000		38	
048947	STOCKTON	S/ROTAS GROVERY, CAKE ART E		P 1929	9 HIST.SURV.	5813-1077-0000		582	
048948	STOCKTON	STATE FAIR MACKINERY BUILDING, SAC	SACRAMENTO		8 HIST.SURV.	5813-1078-0000		N/	
048951	STOCKTON	TIVE BUIL	SACRAMENTO	D 1938	8 HIST.SURV.	5813-1081-0000		7N	
04890	STOCKTON	STATE FAIR POULTRY BUILDING, SACRA			9 HIST.SURV.	5813-1080-0000		7N	
040000	NOTATIONS	STATE FAIR GROINDS/GOVERNORS HALL.				5813-1079-0000		7N	
048343	SICCRION	COMMEDCIAL DEHABILITABILON				HUD870115A	02/10/87	Χ9	
065029	SIOCKION	COMMENCIAL MEDITALISMENT BNCINE				5813-1082-0000		582	
048952	STOCKTON	COLOMINI WIDAMPE		1940		DOE-34-03-0006-0000	05/14/03	282	AC
048954	3522 STOCKTON BLVD	COLONIAL INEAINE					05/14/03	282	AC
					HIST SITEV	5813-1084-0000	06/30/85	7N	
					. VANOE . LOGG	TIME BOLDONG	11/07/89	· >	
066942	STOCKTON	PROPERTY REHABILITATION		,		HODOS LOGGE	08/22/97	;	
072866	STOCKTON			1916	r HECH CITY	HULD 10813C	100	100	
048955	STOCKTON	AUGUSTINE RESIDENCE				3813-1083-0000		מ מ	
048956	STOCKTON			P 1932		5813-1086-0000	00,00	3 5	
048957 34-000721	4400 STOCKTON BLVD	A. W. CLIFTON HOUSE, COMPTON MANSI	SACRAMENTO	922		25	02/01/02	1 C2	
					CAL. REG.	34-0083	10/50/11	ב כ	
					HIST.SURV.	5813-1087-0000	01/01/85	Z	
066887	4995 STOCKTON BLVD				•	HUD890914E	10/12/89	¥ 9	
072808	6001 STOCKTON BLVD					HUD910719G	08/09/91	Κ9	
074143	6060 STOCKTON BLVD					HUD911114C	11/27/91	6 Y	
048958	1501 STRADER AVE	STRADER RESIDENCE	SACRAMENTO		.2 HIST.SURV.	5813-1088-0000		7N	
048959	SUTTERVILLE RD	WILLIAM LAND PARK	SACRAMENTO	M 1918		5813-1089-0000		582	
092132	SUTTERVILLE RD	CAMP UNION, SUTTERVILLE	SACRAMENTO	5.	HIST.RES.	SHL-0666-0000	11/05/58	7L	
090451	SUTTERVILLE RD	SUTTERVILLE	SACRAMENTO	U 1844	4 HIST.RES.	SHL-0593-0000	05/22/57	7.1	
096164	10230 SYSTEM PARKWAY	SACRAMENTO COUNTY-EMERGENCY GENERA	SACRAMENTO	M 1977	7 HIST.RES.	DSA-34-SPS-3251	05/24/95	6.7	
048323	324 T ST			U 1875	'5 HIST.SURV.	5813-0691-0000		7R	
048570	EH	ATHENS BAKERY. SACRAMENTO DYE HOUS				5813-0871-0000		582	
048324	· [-					5813~0692-0000		7.R	
048325	· E-					5813-0693-0000		7.8	
048326	H				HIST.	5813-0694-0000		7R	
048327	E			1895 U		5813-0695-0000		7R	
048328	E-					5813-0696-0000		7.8	
048329	· [-					5813-0697-0000		7R	
048330	E-1					5813-0698-0000		7.R	
048331	E					5813-0699-0000		7.8	
048332	H					5813-0700-0000		7R	
048582	E	SOUTHSIDE PARK				5813-0883-0000		5.82	
048571	H	REBECCA BAKER-FRUIT & CONFECTIONAR			HIST. SURV.	5813-0872-0000		50.00	
048447	H	AN		P 1940		5813-0744-0000		7.R	
048333	H					5813-0701-0000		7.R	
066677						HUD880512D	06/14/88	. X9	
048334	912 T ST		·	1895		5813-0702-0000		7.8	
048335	922 T ST	GALARNEAUX, MARY HALEY, HOUSE		P 1890		NPS-01000077-0000	06/01/00	S	C)
						34-0064	00/10/90	ט ני	، ر
					TAX.CERT.	537.9-34-0066	12/31/99	7 W)
					HIST.SURV.	5813-0703-0000			
048336	1130 T ST		SACRAMENTO	J 1907		5813-0704-0000		7R	
048337	1616 T ST			U 1912		5813-0705-0000		7R	

	NRS
	STAT-DAT
Page 68 09-18-06	<pre>3 PRG-REFERENCE-NUMBER</pre>
* * * Directory of Propertie	STREET.ADDRESS NAMES CITY.NAME OWN YR-C OHP-PROG PRG-REFERENCE-NUMBER STAT-DAT NRS C
OFFICE OF HISTC PRESERVATION	PROPERTY-NUMBER PRIMARY-# SI

CRIT

		000000000000000000000000000000000000000		100	1110 01111	5013 0706-0000		7 R
E		SACRAMENTO)	1.061	HIST.SUKV.	5813-0/06-0000	00/00/00	4 >
H		SACKAMENTO)	1910	PROJ. KEVW.	HUDSUUSUZA	00/100/00	1 0
		SACKAMENTO)	1200		2813-0/0/-0000		4 6
1822 T ST		SACRAMENTO	0	1831	HIST. SURV.	2813-U/08-UUU		4 F
1830 T ST	NEGRO WOMEN'S CIVIC IMPROVEMENT CL	SACRAMENTO	Δι	1900	HIST. SURV.	2813-0986-0000		4 6
1831 T ST		SACRAMENTO	D	1897	HIST.SURV.	5813-0709-0000		۲ t
2120 T ST		SACRAMENTO	D	1909	HIST. SURV.	5813-0710-0000		۲ :
H		SACRAMENTO	D i	1910	HIST.SURV.	5813-0711-0000		7 U
		SACRAMENTO	Δ, ,	o 1	HIST. SURV.	3813-U8/3-UUUU		י ני
3030 T ST	J.L. LELAND-GAS STATION	SACRAMENTO	д	0	HIST. SURV.	5813-08/4-0000	00/01/00	ה
3731 T ST	GOETHE HOUSE	SACRAMENTO	ഗ	1924	HIST.RES.	NPS-82002230-0000	02/19/82	ם נ
					HIST.SURV.	5813-0978-0000 616 0 db 66-24-002	01/01/82	7
					SI.FND.PRG	619.U-AF-68:34:002		r C
1615 THORNTON AVE		SACRAMENTO		1930	HIST SURV.	5813-118/-0000	707007	ה ה
8892 TIMM AVE		SACRAMENTO	Δ,	1958	PROJ. REVW.	FHWA040629A	01/28/04	, i
8893 TIMM AVE		SACRAMENTO	Д	1958	PROJ.REVW.	FHWA040629A	07/28/04	¥ 9
5201 TUCSON CR		SACRAMENTO	Д	1957	PROJ.REVW.	FHWA040629A	07/28/04	;
					PROJ. REVW.	FHWA040629A	07/28/04	Į į
5205 TUCSON CR		SACRAMENTO	щ	1957	PROJ.REVW.	FHWA040629A	07/28/04	6Y
5209 TUCSON CR		SACRAMENTO	Ъ	1957	PROJ.REVW.	FHWA040629A	07/28/04	Σ9
TITIOSON		SACRAMENTO	Д	1957	PROJ.REVW.	FHWA040629A	07/28/04	Х9
TICSON		SACRAMENTO	д	1957	PROJ.REVW.	FHWA040629A	07/28/04	Κ9
TICSON		SACRAMENTO	Д	1957	PROJ.REVW.	FHWA040629A	07/28/04	Κ9
11 GT		SACRAMENTO	n	1910	PROJ. REVW.	HUD910905B	09/26/91	Κ9
) :		SACRAMENTO	n	1908	HIST.SURV.	5813-0714-0000		7 R
>		SACRAMENTO	Π	1890	HIST.SURV.	5813-0726-0000		7R
> >		SACRAMENTO	Þ	1893	HIST. SURV.	5813-0712-0000		7R
۰ >		SACRAMENTO	n	1875	HIST.SURV.	5813-0713-0000		7R
۰ >		SACRAMENTO	Þ	1894	HIST.SURV.	5813-0727-0000		7R
>		SACRAMENTO	Þ	1890	HIST.SURV.	5813-0715-0000		7R
· >		SACRAMENTO	D	1907	HIST.SURV.	5813-0728-0000		7 R
>		SACRAMENTO	D	1913	HIST.SURV.	5813-0716-0000		7.R
۰ >		SACRAMENTO	Þ	1880	HIST.SURV.	5813-0729-0000		7R
>		SACRAMENTO	n	1870	HIST.SURV.	5813-0717-0000		7R
>		SACRAMENTO	D	1883	HIST.SURV.	5813-0718-0000		7R
٠ >		SACRAMENTO	n	1895	HIST. SURV.	5813-0719-0000		7R
۰ >		SACRAMENTO	n	1895	HIST. SURV.	5813-0720-0000		7R
>		SACRAMENTO	Ω	1894	HIST.SURV.	5813-0721-0000		7R
>		SACRAMENTO	D	1883	HIST.SURV.	5813-0722-0000		7R
>		SACRAMENTO	D	1915	HIST. SURV.	5813-0730-0000		7R
2126 V ST		SACRAMENTO	D	1915	HIST.SURV.	5813-0731-0000		7R
2131 V ST		SACRAMENTO	Þ	1913	HIST.SURV.	5813-0723-0000		7R
2211 V ST		SACRAMENTO	n	1910	HIST.SURV.	5813-0724-0000		7R
2514 V ST		SACRAMENTO	D	1915	HIST.SURV.	5813-0725-0000		7R
>	NEWTON BOOTH SCHOOL	SACRAMENTO	Ω		HIST.SURV.	5813-0875-0000		582
4909 V ST		SACRAMENTO	D		HIST.RES.	DOE-34-00-0004-0000 HTD000320H	03/31/00	6Y 6Y
1744 VALLETO WY	A TORNICE	OTMENTAGE	I		DDO T DEVIN	HITTO 70730B	10/ HC/ 00	> >
5100 VIRGINIA		SACRAMENTO	=	1931	PROJ. REVW	HID910620E	02/22/00	7 7
W EL CAMINO AVE	WEST ET. CAMINO AVENITE BRIDGE	CACRAMENTO)	1945	HICT DEC	DOE-34-03-000R 0000	CO/ HO/ CO	, ,
				7	PROJ.REVW.	COE020201A	03/05/02	79 70
	SACRAMENTO COUNTY-FIRE STATION EME	SACRAMENTO	Ω		HIST.RES.	DSA-34-SPS-3146	05/24/95	6J
2900 WAH AVE		SACRAMENTO	Д	1945	HIST.RES.	DOE-34-96-0135-0000	01/28/96	6Y
WAKE WY	MARSING 154 DISENSARY	CHINEMAGOAO	Ę	7	HECO. REVW.	F1A350422A	01/28/30	0 1
		OFCRATENTO	4	1740	HIGI.CORO.	3813-0989-012		2

09-18-06 Page 69

H																																														
CRIT																												A A			ט נ															
NRS	6Y	7 S	£9	K9	6Y 6Y	6 Y	6Y 64	18	38	7 79	К9	7N	2 (582	22.5	5	582	582	6Y	, , ,	ξ9	6Y	6У	6Y	7.0 7.0	К9	6 X	2D2	2D2	71	282	38 38	582	582	582	582	282	N 1	7N 7	38	38	38	552	מ מ	582	
STAT-DAT	03/01/03	06/16/97	06/16/97	01/28/96	01/28/96	01/28/96	01/28/96	03/14/91	03/08/90	12/16/02	12/16/02				00/01/00	10/04/00			03/16/05	06/07/02	06/22/04	06/22/04	06/07/02	06/07/02	06/07/02	06/07/02	06/01/02	08/01/96	07/18/96	06/29/79	10/17/97	16/17/07														
PRG-REFERENCE-NUMBER	HUD030303N	FHWA970430B	FHWA970430B	DOE-34-96-0099-0000	FTA930422A DOE-34-96-0100-0000	FTA930422A	DOE-34-96-0113-0000	FIRSSURZEA NPS-91000284-9999	34-0005	DOE-34-02-0012-0000		5813-1090-0000	5813-1091-0000	5813-1092-0000	5813-1093-0000 mms60318B	HOD890118B	5813-0911-0000	5813-0947-0000	COE041220A	DOE-34-02-0018-0000 FHWA020425C	DOE-34-04-0021-0000	FHWA040602A	DOE-34-02-0019-0000	FHWA020425C	FHWA020425C	DOE-34-02-0017-0000	FHWA020425C	DOE-34-95-0001-0000	COE950724A	SPHI-SAC-004	DOE-34-97-0004-0000	EFA9/101/A 5813-1128-0000	5813-1129-0000	5813-1130-0000	5813-1131-0000	5813-1133-0000	5813-1134-0000 	5613-1133-0000	5813-1136-0000	5813-0990-0010	5813-1137-0000	5813-0990-0002	5813-1138-0000	5813-1140-0000	5813-1141-0000	
OHP-PROG.	PROJ.REVW.	PROJ.REVW.	PROJ.REVW.	HIST.RES.	PROJ.REVW.	PROJ. REVW.	HIST.RES.	HIST.RES.	NAT.REG.	HIST.KES.	PROJ.REVW.	HIST.SURV.	HIST.SURV.	HIST. SURV.	HIST.SURV.	7KOJ . KEVW.	HIST.SURV.	HIST.SURV.	PROJ.REVW.	HIST.RES.	HIST RES.	PROJ. REVW.	HIST.RES.	PROJ.REVW.	PROJ.REVW.	HIST.RES.	PROJ.REVW.	HIST.RES.	PROJ.REVW.	HIST.RES.	HIST.RES.	HIST. SURV.	HIST.SURV.	HIST.SURV.	HIST.SURV.	HIST.SURV.	HIST. SURV.	HIST.SURV.	HIST.SURV.	HIST.SURV.	HIST.SURV.	HIST.SURV.	HIST.SURV.	HIST STRV	HIST. SURV.	
Count			1948	1915	1918	2	1938	1920		1930		1895	1895	1900	1900		0	1937		1907	1954	1	1907	i i	79/0	1915		1939		1850	1914		1929	1900	1907	1895	1924	1710	1917		1915	6	1909	1914	1915	
OMN .		טנ) Д,	ρ		Д	Д							<u>а</u> ;	-	Д			വ	c		U	ſ	у,	Ľщ		Ĺτι		D	Σ		Д	Д	Д	<u>ы</u>	ביי לכ	ւ,	Д		Д	í	ם גם	ц Д	ч Д	
Data File for SACKAMENTO CITY.NAME OWN		SACRAMENTO	SACRAMENTO	SACRAMENTO	CHNEWAGO	OTNER	SACRAMENTO	SACRAMENTO		CHMBMAGOAC	rien i O	SACRAMENTO	SACRAMENTO	SACRAMENTO	SACRAMENTO	SACRAMENTO	SACRAMENTO			SACRAMENTO	CACRAMENTO		SACRAMENTO		SACKAMENTO	SACRAMENTO		SACRAMENTO			SACRAMENTO		SACRAMENTO				SACKAMENTO		SACKAMENTO		SACRAMENTO		SACRAMENTO			
Data CITY.		SACRA	SACKA	SACRA	, ק ק	SACRA	SACRA	SACRA		ָרָ עָרָ מָרָ	0.00 0.00 0.00 0.00 0.00 0.00 0.00 0.0	SACRA	SACRA	SACRA	SACRA	SACRA	(VIC)	(VIC)	(VIC)	(VIC)	(717))	(VIC)	((\ \ \ \ \ \ \ \ \ \ \ \ \ \ \ \ \ \ \	(VIC)		(VIC)		(VIC)	(VIC)		(VIC)	(VIC)	(VIC)	(VIC)	(\sqrt()	7 7 7	(VIC)		(VIC)		(VIC)		(VIC)	
Properties in the Historic Property NAMES		4	BRIDGE 24C-89		•			EDWIN WITTER RANCH/SAYLOR RANCH		•		GUTENBERGER HOME, CLARKE HOUSE	DICKSON RESIDENCE, BASALOW RESIDEN	RES	MALOOF/CLERK RES	PROPERTY REHABILITATION	DISPLAY SERVICE	S, COMMERCIAL BOOKK	PUMP HOUSE AT 68.3L	UNION PACIFIC/ DRY CREEK BRIDGE	SUITE SUITE WITH THE STANDER OF STANDER	Drainage Cawar S	SACRAMENTO NORTHERN BIKE TRAIL/ RO		ARCADE CREEK BRIDGE/ UNION PACIFIC	NEMDC STORMWATER PUMPING PLANT		SACRAMENTO RIVER DOCKS COMPLEX / B		OLD ELK GROVE HOTEL SITE	PUMPING STATION #2		COLLEGE PHARMACY, FAST FOTO/CUSTOM	ANIOC			VICTOR THEN OF LATTE DAY SAINTS,		CITIZENS BANK OF OAK PARK, GETHSEM		MUDDOX BUILDING		KNODSON KESIDENCE, SULZMANN KESIDE SACRED HEART CHIRCH	EBNER RESIDENCE KOSHELL RESIDENCE	, HACKLEI	
VATION * * * Directory of STREET.ADDRESS		WATT AVE	WATT AVE	WAIT AVE 2183 WELLER WY		2196 WELLER WY	2400 WILMINGTON AVE	3480 WITTER WV			1826 X ST	3161 Y ST	×	×	\succ	3805 Y ST	710 12TH ST									DRY CREEK RD		1601 GARDEN HWY			915 11TH AVE		2100 11TH AVE	12TH	12TH	33RD	2832 34TH ST	TTCC	2863 35TH ST		2980 35TH ST	THE C	1040 39TH ST	39TH	39TH	
OF HISTOLL C PRESERVATION * * * NUMBER PRIMARY-# STREET.ADDRESS		108714	108716	108713 100345	!	100347	100377	12027	17067		135866	48960	048961	048962	048963	066014	048610	048646	155378	137554		150122 34-000490	137555		137565	137202		101242		986060)48998		048999	049000	049001	049006	049007		049009		049010	110000	049012	049013	049014	í

	CRIT															
	NRS	582	582	582	582	582	582	7N	582	582	582	7N	582	582	582	582
	STAT-DAT															
Page 70 09-18-06	CITY.NAME OWN YR-C OHP-PROG PRG-REFERENCE-NUMBER	5813-1142-0000	5813-1143-0000	5813-1144-0000	5813-1145-0000	5813-1146-0000	5813-1147-0000	5813-1148-0000	5813-1149-0000	5813-1150-0000	5813-1151-0000	5813-1152-0000	5813-1124-0000	5813-1125-0000	5813-1126-0000	5813-1127-0000
	OHP-PROG	HIST.SURV.	HIST.SURV.	HIST.SURV.	HIST.SURV.	HIST.SURV.	HIST.SURV.	HIST.SURV.	HIST.SURV.	HIST.SURV.	HIST.SURV.	HIST.SURV.	HIST.SURV.	HIST.SURV.	HIST.SURV.	HIST. SURV.
ro Cou	YR-C	1922	1932	1910	1912	1911	1925	1924	1925	1925	1935	1890	1918	1926	1903	1919
RAMENT	OWN	Д	Д	Д	Д	д	Ъ	Д	Д	Д	Д	Д	Д	Д	ď	Δı
Data File for SAC	CITY.NAME	(VIC) SACRAMENTO	(VIC) SACRAMENTO	(VIC) SACRAMENTO	(VIC) SACRAMENTO	(VIC) SACRAMENTO	(VIC) SACRAMENTO	(VIC) SACRAMENTO	(VIC) SACRAMENTO	(VIC) SACRAMENTO	(VIC) SACRAMENTO	(VIC) SACRAMENTO	(VIC) SACRAMENTO	(VIC) SACRAMENTO	(VIC) SACRAMENTO	(VIC) SACRAMENTO
ICE OF HISTORIC PRESERVATION * * * Directory of Properties in the Historic Property Data File for SACRAMENTO County.	NAMES	MILLS / MITAU / NAGLE RESIDENCE, T (VIC) SACRAMENTO	VANINA HOME, NOVICK RESIDENCE	TYLER PROPERTY	WILLI HOUSE, BUTLER HOUSE	LYNN/GODLEY/HART RESIDENCE, WILLIA	HUGHES RESIDENCE, HURTZIG/BOCCERI	HORNSTEIN RESIDENCE, HANSEN RESIDE	MOBREY RESIDENCE, McDUFFIE/TARPIN	JORDAN RESIDENCE, MAYER RESIDENCE	HARPER RESIDENCE	JOHNSON HOME, BURNESS HOME	CRENSHAW RESIDENCE, MONTGOMERY PRO	BUCKHORN GARAGE, PAUL GARAGE	DE GRAFT RESIDENCE, RESTHAVEN CONV	STEPHEN RESIDENCE
TION * * * Directory	STREET.ADDRESS	1441 40TH ST	1500 40TH ST	3160 40TH ST	3210 42ND ST	3351 42ND ST	1000 44TH ST	1000 45TH ST	1001 45TH ST	944 46TH ST	1001 46TH ST	1038 55TH ST	3401 7TH AVE	3965 8TH AVE	3981 8TH AVE	3256 9TH AVE
ICE OF HISTORIC PRESERVA	RTY-NUMBER PRIMARY-# S	049015	049016	049017	049018	049019	049020	049021	049022	049023	049024	049025	048994	048995	048996	048997

Directions for reading-Historic Properties Directory for Sacramento

California Historical Resource Status Codes

1 Properties listed in the National Register (NR) or the California Register (CR)

- 1D Contributor to a district or multiple resource property listed in NR by the Keeper. Listed in the CR.
- 1S Individual property listed in NR by the Keeper. Listed in the CR.
- 1CD Listed in the CR as a contributor to a district or multiple resource property by the SHRC
- 1CS Listed in the CR as individual property by the SHRC.
- 1CL Automatically listed in the California Register Includes State Historical Landmarks 770 and above and Points of Historical Interest nominated after December 1997 and recommended for listing by the SHRC.

2 Properties determined eligible for listing in the National Register (NR) or the California Register (CR)

- Determined eligible for NR as an individual property and as a contributor to an eligible district in a federal regulatory process. Listed in the CR.
- 2D Contributor to a district determined eligible for NR by the Keeper. Listed in the CR.
- 2D2 Contributor to a district determined eligible for NR by consensus through Section 106 process. Listed in the CR.
- 2D3 Contributor to a district determined eligible for NR by Part I Tax Certification. Listed in the CR.
- 2D4 Contributor to a district determined eligible for NR pursuant to Section 106 without review by SHPO. Listed in the CR.
- 2S Individual property determined eligible for NR by the Keeper. Listed in the CR.
- 2S2 Individual property determined eligible for NR by a consensus through Section 106 process. Listed in the CR.
- 2S3 Individual property determined eligible for NR by Part I Tax Certification. Listed in the CR.
- 2S4 Individual property determined eligible for NR pursuant to Section 106 without review by SHPO. Listed in the CR.
- 2CB Determined eligible for CR as an individual property and as a contributor to an eligible district by the SHRC.
- 2CD Contributor to a district determined eligible for listing in the CR by the SHRC.
- 2CS Individual property determined eligible for listing in the CR by the SHRC.

3 Appears eligible for National Register (NR) or California Register (CR) through Survey Evaluation

- 3B Appears eligible for NR both individually and as a contributor to a NR eligible district through survey evaluation.
- 3D Appears eligible for NR as a contributor to a NR eligible district through survey evaluation.
- 3S Appears eligible for NR as an individual property through survey evaluation.
- 3CB Appears eligible for CR both individually and as a contributor to a CR eligible district through a survey evaluation.
- 3CD Appears eligible for CR as a contributor to a CR eligible district through a survey evaluation.
- 3CS Appears eligible for CR as an individual property through survey evaluation.

4 Appears eligible for National Register (NR) or California Register (CR) through other evaluation

4CM Master List - State Owned Properties - PRC §5024.

5 Properties Recognized as Historically Significant by Local Government

- 5D1 Contributor to a district that is listed or designated locally.
- 5D2 Contributor to a district that is eligible for local listing or designation.
- 5D3 Appears to be a contributor to a district that appears eligible for local listing or designation through survey evaluation.
- 5S1 Individual property that is listed or designated locally.
- 5S2 Individual property that is eligible for local listing or designation.
- Appears to be individually eligible for local listing or designation through survey evaluation.
- Locally significant both individually (listed, eligible, or appears eligible) and as a contributor to a district that is locally listed, designated, determined eligible or appears eligible through survey evaluation.

6 Not Eligible for Listing or Designation as specified

- 6C Determined ineligible for or removed from California Register by SHRC.
- 6J Landmarks or Points of Interest found ineligible for designation by SHRC.
- 6L Determined ineligible for local listing or designation through local government review process; may warrant special consideration in local planning.
- 6T Determined ineligible for NR through Part I Tax Certification process.
- 6U Determined ineligible for NR pursuant to Section 106 without review by SHPO.
- 6W Removed from NR by the Keeper.
- 6X Determined ineligible for the NR by SHRC or Keeper.
- 6Y Determined ineligible for NR by consensus through Section 106 process Not evaluated for CR or Local Listing.
- 6Z Found ineligible for NR, CR or Local designation through survey evaluation.

7 Not Evaluated for National Register (NR) or California Register (CR) or Needs Revaluation

- 7J Received by OHP for evaluation or action but not yet evaluated.
- 7K Resubmitted to OHP for action but not reevaluated.
- 7L State Historical Landmarks 1-769 and Points of Historical Interest designated prior to January 1998 Needs to be reevaluated using current standards.
- 7M Submitted to OHP but not evaluated referred to NPS.
- 7N Needs to be reevaluated (Formerly NR Status Code 4)
- Needs to be reevaluated (Formerly NR SC4) may become eligible for NR w/restoration or when meets other specific conditions.
- 7R Identified in Reconnaissance Level Survey: Not evaluated.
- 7W Submitted to OHP for action withdrawn.